# Active Travel Fund Tranche 2: Public Consultation Consultation Report

February 2022
Hertfordshire County Council

# **CONTENTS**

1	Introd	uction	5
	1.1.	Purpose of this document	5
	1.2.	Funding	5
	1.3.	Background to the consultation	5
	1.4.	About the proposals	6
2	Consu	ultation approach	9
	2.1.	Consultation period	9
	2.2.	Consultation purpose	9
	2.3.	Approach to consultation	9
	2.4.	Consultation objectives	9
	2.5.	Overview of consultation materials and channels for promotion	10
	2.6.	Core scheme information	10
	2.7.	Engagement with key stakeholders	12
	2.8.	Raising awareness	14
	2.9.	Responding to the consultation	15
	2.10.	Response analysis and methodology	16
	2.11.	Coding free-text responses	17
3	Effect	iveness of consultation	18
	3.1.	Introduction	18
	3.2.	Responses to the consultation	18
	3.3.	Types of respondent	19
	3.4.	Consultation awareness	26
4	Views	on ATF Proposals	29
5	Londo	on Road, Buntingford	30
	5.1.	Scheme details	30
	5.2.	Demographics	31
	5.3.	Survey results	35
	5.4.	Individual written responses	39
	5.5.	Organisational responses	39
6	Bound	dary Way Roundabout, Hemel Hempstead	41
	6.1.	Scheme details	41
	6.2.	Demographics	42
	6.3.	Survey results	46
	6.4.	Individual written responses	48
	6.5.	Organisational responses	48
7	North	Road, Stevenage	50
	7.1.	Scheme details	50

	7.2.	Demographics	51
	7.3.	Survey results	55
	7.4.	Individual written responses	62
	7.5.	Organisational responses	63
8	Centra	al St Albans	64
	8.1.	Scheme details	64
	8.2.	Demographics	65
	8.3.	Survey results	69
	8.4.	Individual written responses	75
	8.5.	Organisational responses	76
9	Stratfo	ord Way junction, Watford	77
	9.1.	Scheme details	77
	9.2.	Demographics	78
	9.3.	Survey results	81
	9.4.	Individual written responses	84
	9.5.	Organisational responses	84
10	Wigge	enhall Road, Watford	85
	10.1.	Scheme details	85
	10.2.	Demographics	86
	10.3.	Survey results	90
	10.4.	Individual written responses	93
	10.5.	Organisational responses	93
11	Bridge	e Road, Welwyn Garden City	94
	11.1.	Scheme details	94
	11.2.	Demographics	95
	11.3.	Survey results	99
	11.4.	Individual written responses	102
	11.5.	Organisational responses	103
12	Digsw	ell Park Road, Welwyn Garden City	104
	12.1.	Scheme details	104
	12.2.	Demographics	105
	12.3.	Survey results	108
	12.4.	Individual written responses	110
	12.5.	Organisational responses	111
13	Respo	onses to issues raised	112
	13.1.	Introduction	112
	13.2.	General comments	113
	13.3.	London Road, Buntingford	118
	13.4.	Boundary Way roundabout, Hemel Hempstead	125

	13.5.	North Road, Stevenage	129
	13.6.	Central St Albans	140
	13.7.	Stratford Way junction, Watford	150
	13.8.	Wiggenhall Road, Watford	151
	13.9.	Bridge Road, Welwyn Garden City	153
	13.10.	Digswell Park Road, Welwyn Garden City	158
14	Summa	ary and next steps	162
	14.1.	Feedback summary	162
	14.2.	Next steps	162
15	Appen	dices	163
	Append	dix 1 – Approach to engagement and public consultation	164
	Append	dix 2 - Example of ArcGIS StoryMap	170
	Append	dix 3 - Public facing mapping	174
	Append	dix 4 – Example letter to MPs	187
	Append	dix 5 – Stakeholder email	189
	Append	dix 6 - List of schools	190
	Append	dix 7 - Buntingford Town Council Presentation	192
	Append	dix 8 - Postcards and distribution areas	199
	Append	dix 9 - Example social media posts	215
	Append	dix 10 – Banner designs	218
	Append	dix 11 – Press release	219
	Append	dix 12 – Copy of online questionnaire	222
	Append	dix 13 – Copy of code frames	236
	Append	dix 14 – Full frequency coding table	260

## 1 INTRODUCTION

## 1.1. Purpose of this document

- 1.1.1. This report documents the approach taken to formal consultation held on the Council's proposed cycling and walking improvements as part of the Active Travel Fund (ATF) Tranche 2 programme. The consultation took place between 1 -30 July 2021.
- 1.1.2. As well as presenting the feedback received during the consultation period, the report also sets out the Council's responses to the key themes that have emerged.

## 1.2. Funding

- 1.2.1. In May 2020, the Secretary of State for Transport announced a £250 million Emergency Active Travel budget to support the introduction of traffic calming measures, wider pavements and more cycle lanes to facilitate social distancing within town and city centres in response to the Covid-19 pandemic. The two key aims of the funding were to:
  - Enable more people to walk and cycle where possible
  - Support safe social distancing in areas where people congregate, e.g. town centres, high streets, transport hubs or bus stops
- 1.2.2. Hertfordshire County Council received Emergency Active Travel Fund (EATF) Tranche 1 funding from the Department for Transport (DfT) in July 2020. Work began in August to temporarily reallocate road space to walking and cycling, which included the implementation of new protected temporary cycle lanes, additional cycle parking at key locations and improved maintenance across the cycle network.
- 1.2.3. DfT invited applications from local authorities for a second round of funding, which is designed to support the development of longer-term active travel projects. In November 2020, Hertfordshire County Council were awarded a total of £6.4m, through a combination of capital and revenue grants, through ATF Tranche 2.

# 1.3. Background to the consultation

- 1.3.1. As part of the funding announcement, DfT confirmed specific requirements for consultation on the programme of works, ensuring meaningful engagement with local communities to help shape design work and enable better-informed decision making.
- 1.3.2. To meet these requirements and use community views to inform design development, the Council have taken a two-stage approach to consultation for the proposals. This involved seeking initial views on the principles of investing in active travel improvements through an engagement exercise, followed by the formal consultation.
- 1.3.3. The engagement exercise took place between 16 February 16 March 2021 and eleven proposals in six towns across the county were presented for comment to the public.

- 1.3.4. Feedback was gathered through two primary means:
  - A survey, completed online via SmartSurvey
  - StoryMaps, an online platform presenting maps, graphics and information in an engaging way, where members of the public can drop 'pins' with their comments
- 1.3.5. During the four-week period, more than 1,700 responses to the survey were received and 1,200 comments were left on the StoryMaps. The responses were broadly supportive across all schemes.
- 1.3.6. The outcome of the engagement was collated in a summary report which has been published on the Council website and available from the Council on request. This feedback was considered by the design teams and informed decision making on which proposals would be taken forward to consultation.

## 1.4. About the proposals

- 1.4.1. The ATF Tranche 2 funding Hertfordshire County Council received was based on seven schemes. These proposals were selected by the Council using previously identified projects as well as suggestions made by elected representatives, the public and cycling groups.
- 1.4.2. Subsequently, four additional projects were also identified and presented to the public during the engagement exercise, on the basis they could act as substitute projects should any of the initial schemes not progress.
- 1.4.3. Having considered the outcomes of the engagement and feedback the Council received; it was agreed that eight proposals would be taken forward to the formal consultation.
  These are summarised in Table 1.

**Table 1: Summary of the proposals** 

Location	Summary
London Road, Buntingford	A new shared use facility, and new and improved crossing points, for people walking and cycling along Station Road/London Road
Boundary Way Roundabout, Hemel Hempstead	A new 'Dutch-style' roundabout with dedicated, separate space for cyclists, pedestrians and vehicles
Central St Albans	<ul> <li>Upper Marlborough Road and Marlborough Road: dedicated space for cyclists and changes to traffic flows to improve southbound access</li> <li>London Road – Keyfield Terrace: junction redesign with dedicated space for cyclists to cross and new crossings for pedestrians</li> <li>Old London Road: new crossings and improved cycling infrastructure to enhance east-west connectivity</li> <li>Approach Road: dedicated space for cyclists to improve connectivity and improved visibility at crossings</li> </ul>
North Road, Stevenage	<ul> <li>North Road: Coreys Mill Lane – A602 Lytton Way: new two-way separated cycle route on the eastern side of the road with separate footway and crossing improvements between Lister Hospital and A602 Lytton Way</li> <li>North Road: Coreys Mill Lane – Lister Close (new development): extension of the cycle facilities to the new development site in the north</li> <li>North Road: A602 Lytton Way - High Street: extension of the cycle facilities to the Old Town to the south</li> </ul> (The Coreys Mill Lane-Lister Close and Lytton Way-High Street extensions would be subject to funding and the outcome of the consultation, although comments were sought as part of this exercise to understand local views)
Stratford Way junction, Watford	Cycling and walking improvements at the junction of Stratford Way and Hempstead Road
Wiggenhall Road, Watford	Upgrading the temporary cycle lane to provide a permanent shared use facility
Bridge Road, Welwyn Garden City	Creating a new two-way cycle route, replacing the existing temporary facility, to improve safety and connections to the town centre and existing cycle networks

Location	Summary
Digswell Park Road, Welwyn Garden City & Digswell	Retention of road closure point to create a quietway along the road, with upgraded and new crossing points, a reduced speed limit and improved signing and wayfinding to improve road safety

- 1.4.4. Three schemes that formed part of the initial engagement exercise were not included in the consultation:
  - Fleetville Low Traffic Neighbourhood
  - Cassiobury Estate Low Traffic Neighbourhood
  - Watford High Street cycle lane
- 1.4.5. The two proposed Low Traffic Neighbourhoods (LTNs) were not taken forward whilst the Council review where low traffic neighbourhoods have worked well nationally. A key aspect has been thorough engagement with the local community in developing the most suitable interventions as well as a very high level of support. Fleetville LTN had support of 79% and the Council intend to carry out specific further engagement in 2022. The Cassiobury LTN had 56% support and the Council have decided not to progress this proposal currently.
- 1.4.6. Hertfordshire County Council are working with Watford Borough Council to look at improving cycle facilities in Market Street and High Street, Watford.

## 2 CONSULTATION APPROACH

## 2.1. Consultation period

2.1.1. The public consultation on the eight proposals which form part of the Active Travel Fund Tranche 2 programme took place between 1–30 July 2021.

## 2.2. Consultation purpose

- 2.2.1. The primary purpose of the consultation was to seek opinions of the local communities, other key stakeholders, including elected representatives, and all other interested parties on the proposed schemes outlined in section 1.4.
- 2.2.2. Although significant, the funding received from DfT would not be enough to deliver all eight proposals. As such, the views collected through the consultation, and summarised in this report, will help inform the Council's decision-making on which cycling and walking schemes will be delivered across the county.

## 2.3. Approach to consultation

- 2.3.1. An 'Approach to engagement and public consultation' document was prepared and published on the County Council website in December 2020 to outline plans for the initial engagement exercise and public consultation, a copy of which is also appended to this report and can be found in Appendix 1 Approach to engagement and public consultation.
- 2.3.2. This document set out the Council's two-stage approach, including examples of the channels that would be used to publicise the engagement and consultation, how feedback would be gathered and reported on.
- 2.3.3. It also documented the overarching outcomes of the engagement and consultation that the Council focused on delivering throughout both stages:
  - Raising awareness and understanding local views: explain the rationale behind the proposals, and their benefits, to raise awareness of the improvements and encourage participation in the engagement process from a representative cross-section of communities near each of the proposals.
  - **Informing designs**: initial early engagement, involving both local communities and groups who can help represent the views of wider networks, and formal public consultation to inform detailed design work and our decision-making on the best long-term solutions

## 2.4. Consultation objectives

2.4.1. As well as having overarching outcomes to underpin the complete process, Hertfordshire County Council also identified specific objectives that directed the approach to consultation, which included:

- Generating interest in the proposals by giving people the opportunity to influence the final design
- Ensuring prospective respondents receive sufficient information about the proposals in order to make informed comment
- Raising awareness of the benefits of more sustainable transport modes

## 2.5. Overview of consultation materials and channels for promotion

2.5.1. A range of materials were produced for the consultation to help respondents understand the proposals and submit informed comments. These were subsequently promoted via a number of communications channels to raise awareness and encourage participation.

These materials and channels are explained in Section 2.6 onwards.

## 2.6. Core scheme information

#### 2.6.1. Website

- 2.6.1.1. Information about the consultation was published on the County Council website:

  <u>Active Travel Fund</u>. This URL was included in all information released into the public domain, during both the initial engagement exercise and the consultation.
- 2.6.1.2. The webpage was entitled 'Improvements for those that cycle and walk (Active Travel Fund)'. This was to differentiate from the Active Travel Fund page that was used during the initial engagement.
- 2.6.1.3. The webpage represented the single repository for all information about the consultation. All channels and methods used for raising awareness, as discussed in Section 2.8, directed the public to this page, which provided:
  - An overview of the funding
  - The dates of the consultation
  - A link to the online survey
  - Background information on the proposals, including how the designs were developed in line with public feedback from the engagement exercise, and why the improvements are needed
  - Links to the StoryMaps
  - Contact details for further queries

#### 2.6.2. StoryMap

- 2.6.2.1. An ArcGIS StoryMap Collection was produced to provide detailed information on the proposed schemes.
- 2.6.2.2. A StoryMap is an online platform presenting maps, graphics, and details in a visual and engaging manner. Six individual StoryMaps were created, documenting the proposals in each of the six towns across the county.
- 2.6.2.3. The StoryMaps were then combined into a 'collection': a way to present stories together as a cohesive, easily navigable set.

#### 2.6.2.4. Each StoryMap provided:

- An overview of the proposal and its location
- The key features of the design on an interactive map
- Public-facing mapping and a visualisation of the proposal, explained more in section 2.6.3 and 2.6.4 respectively
- The general arrangement technical drawings
- Link to the survey
- 2.6.2.5. An example copy of one of the StoryMaps can be found in Appendix 2 Example of ArcGIS StoryMap and the <u>original ArcGIS StoryMap Collection with the consultation</u> material is available online.

## 2.6.3. Public-facing mapping

- 2.6.3.1. To help prospective respondents understand the proposals in more detail, public-facing mapping was produced. These were simplified versions of the general arrangement drawings.
- 2.6.3.2. Fifteen maps were created for the eight proposals, in efforts to pair back the technical detail and ensure that the local communities understood what the schemes were showing.
- 2.6.3.3. The maps were hosted on the StoryMaps, both as an image which could be expanded and as a pdf available for download.
- 2.6.3.4. Examples of the public-facing mapping are available in Appendix 3 Public facing mapping.

#### 2.6.4. Visualisations

- 2.6.4.1. Eight computer-generated images (CGIs) were created, one for each scheme, offering a visual guide for how the completed improvements would look.
- 2.6.4.2. These CGIs were used across various promotional materials, including on the postcards, with the press release and on banners, all described in further detail in section 2.8.
- 2.6.4.3. The CGIs were also available on the StoryMaps using the 'slider' function, where visitors to the site could move a slider left and right to switch between an image of the current road layout and the visualisation. This offered a simple mechanism to quickly indicate the impact and change the scheme would bring.
- 2.6.4.4. Copies of the visualisations can be found in the individual sections for each proposal, from Section 5 onwards.

## 2.7. Engagement with key stakeholders

## 2.7.1. County Councillor briefings

- 2.7.1.1. In the week preceding the launch of the consultation, briefing sessions were held with relevant County Councillors (see Table 2 for details) for each of the proposals.
- 2.7.1.2. The sessions were held via MS Teams and led by the project sponsors.
- 2.7.1.3. These briefings were an opportunity for the Councillors to have advance sight of the proposals and the consultation materials before they were available to the public.

**Table 2: Relevant wards** 

Proposal	Wards
London Road, Buntingford	Buntingford
Boundary Way Roundabout, Hemel Hempstead	Harpenden Rural
Boundary Way Roundabout, Hemel Hempstead	Hemel Hempstead East
Central St Albans	St Albans Central
Central St Albans	St Albans South
North Road, Stevenage	Old Stevenage
North Road, Stevenage	St Nicholas
North Road, Stevenage	Royston West & Rural
Stratford Way junction, Watford	Nascot Park
Wiggenhall Road, Watford	Central Watford and Oxhey
North Road, Stevenage	West Watford
Bridge Road, Welwyn Garden City	Handside & Peartree
Digswell Park Road, Welwyn	Welwyn

#### 2.7.2. Letters to MPs

- 2.7.2.1. Letters were sent via email to local MPs to inform them of the start of the consultation and provide a brief description of the proposal(s) in their constituency.
- 2.7.2.2. The letter included the URL to the website, to give MPs the opportunity to participate in the consultation and share the information with their constituents.

#### 2.7.2.3. The MPs contacted are detailed in Table 3.

Table 3: List of MPs

Proposal	Constituency	Member of Parliament
London Road,	East Herts	Rt Hon Sir Oliver Heald MP
Boundary Way Roundabout	Hemel Hempstead	Rt Hon Sir Mike Penning MP
Central St Albans	St Albans	Daisy Cooper MP
North Road	Stevenage	Stephen McPartland MP
Stratford Way junction	Watford	Dean Russell MP
Wiggenhall Road	Watford	Dean Russell MP
Bridge Road	Welwyn	Rt Hon Grant Shapps MP
Digswell Park Road	Welwyn	Rt Hon Grant Shapps MP

2.7.2.4. A copy of the letter can be found in Appendix 4 – Example letter to MPs

#### 2.7.3. Stakeholder email

- 2.7.3.1. An email was issued upon the launch of the consultation (Thursday 1 July 2021) to more than 300 local representative groups and bodies, statutory stakeholders, and organisations, who act as intermediaries to wider communities.
- 2.7.3.2. The emails encouraged recipients to share the details of the consultation amongst their networks and encourage participation.
- 2.7.3.3. A copy of the email can be found in Appendix 5 Stakeholder email

#### 2.7.4. Local schools

- 2.7.4.1. Infant, primary, and secondary schools located close to the proposed schemes were contacted directly by email with information about the consultation.
- 2.7.4.2. The email included the dates of the consultation, details about the local proposal, and a link to the website. It asked the schools to make parents, pupils and staff aware via their own internal mechanisms.
- 2.7.4.3. The list of the schools contacted can be found in Appendix 6 List of schools.

#### 2.7.5. Other meetings

- 2.7.5.1. For one scheme, a further meeting was held between the project team and the local Town Council at the request of the local Councillor. On 23 July 2021, representatives from Buntingford Town Council and the County/District Councillor for the Division/Ward attended a meeting with the project sponsor at the town council offices.
- 2.7.5.2. The project sponsor provided a presentation about the scheme, followed by a question-and-answer session. The key themes and responses to them have been summarised in Section 13.3.
- 2.7.5.3. A copy of the presentation can be found in Appendix 7 Buntingford Town Council Presentation.

## 2.8. Raising awareness

#### 2.8.1. Postcards

- 2.8.1.1. An A5 postcard was sent to more than 10,000 properties across the county to promote the consultation.
- 2.8.1.2. Six different versions of the postcard were created, one for each town where the schemes are proposed. The recipients of the postcard were based on a distribution area set at an approximate 500m radius around the location of each scheme.
- 2.8.1.3. As well as raising awareness of the consultation, the postcard included the CGI to raise interest in the schemes, timescales of the consultation, and how the recipient could access further information.
- 2.8.1.4. Copies of the postcards and the distribution areas to which they were sent can be found in Appendix 8 Postcards and distribution areas.

#### 2.8.2. Social media

- 2.8.2.1. Social media channels including Facebook and Twitter, were used to promote the consultation, sharing information and pictures about the scheme and explaining how the public could share their views.
- 2.8.2.2. Content was created and shared using the Council's Highways account (@Herts\_Highways) and then reposted on the County Council's feed to promote the consultation.
- 2.8.2.3. Hertfordshire County Council also contacted the local District and Borough Councils, encouraging them to promote the consultation by sharing the messages on their own corporate channels.
- 2.8.2.4. Examples of the social posts can be found in Appendix 9 Example social media posts

#### 2.8.3. Banners

- 2.8.3.1. Ten promotional 1m x 4.5m banners were erected in six locations across the county:
  - 2 x London Road, Buntingford
  - 1 x Boundary Way Roundabout, Hemel Hempstead
  - 2 x North Road, Stevenage
  - 1x Wiggenhall Road, Watford
  - 1x Bridge Road, Welwyn Garden City
  - 1x Digswell Park Road, Welwyn
- 2.8.3.2. The banners included a copy of the CGI, showing what the proposal would look like in that location, a QR code (type of barcode) used for digital devices enabling direct access to the engagement materials, and the URL for the website.
- 2.8.3.3. A copy of the banner designs can be found in Appendix 10 Banner designs

#### 2.8.4. Press release

- 2.8.4.1. A press release was issued on the first day of the consultation period to local media.
- 2.8.4.2. The release contained a quote from the Executive Member for Highways and Transport.
- 2.8.4.3. The article was also supported by a short video, published on the County Council's YouTube page, of the Executive Member for Highways and Transport encouraging the public to respond to the consultation.
- 2.8.4.4. The press release helped to generate coverage during the first week of the consultation, with articles noted in a number of outlets, including but not limited to:
  - The Comet
  - Herts Advertiser
  - Herts Live
  - Watford Observer
  - Welwyn Hatfield Times
- 2.8.4.5. A copy of the press release can be found in Appendix 11 Press release

## 2.9. Responding to the consultation

## 2.9.1. Online survey

- 2.9.1.1. The online survey was the main mechanism through which respondents could submit their feedback to the consultation. It was hosted on SmartSurvey, a webbased survey tool, and accessible via the Active Travel Fund project webpage.
- 2.9.1.2. The survey was structured to give participants the option of providing comments on as many schemes as they wished to. Participants were also able to access a printed copy of the questionnaire on request and submit that via email or post to the council.
- 2.9.1.3. Letters were also accepted as a means of a response.

2.9.1.4. A copy of the questionnaire can be found in Appendix 12 – Copy of online questionnaire

#### 2.9.2. Other responses

- 2.9.2.1. Prevailing health guidance on Covid-19 and council policy meant that the primary consultation documents were held online. To ensure that the consultation was still inclusive, hard copies of the materials were available on request for any recipient who was unable to access the information online.
- 2.9.2.2. The hard copies were a clear duplication and use the same language, tone, and information as that presented online.
- 2.9.2.3. Also available on request were any alternative formats required, for instance in a different language, large-print, or braille.
- 2.9.2.4. Hard copy versions of the survey were available on request, in addition to the other consultation materials. Responses were also accepted via letter and email. A dedicated mailbox (<u>ATFconsultation@hertfordshire.gov.uk)</u> was utilised during the consultation as a means of contacting the project team and to gather email responses.
- 2.9.2.5. The following contact details were provided for members of the public to get in touch with any queries regarding the consultation or the proposals:
  - Email: <u>ATFconsultation@hertfordshire.gov.uk</u>
  - Telephone: 0300 123 4040
  - Post: Hertfordshire County Council, County Hall, Pegs Lane, Hertford, SG13 8DQ

## 2.10. Response analysis and methodology

- 2.10.1. The consultation exercise generated a large amount of data, including surveys and a number of emails and letters. A robust process was put in place to manage the large number of responses received.
- 2.10.2. Online responses were processed directly through the SmartSurvey portal, before the data was downloaded into a spreadsheet, with the results of this analysis presented in the series of charts and tables which follow in subsequent sections. This includes any hard copy versions of the questionnaire that were returned via email or post.
- 2.10.3. The survey contained both closed questions, where respondents could select one or more choices from the options provided, and open questions inviting free-text responses. The latter require further analysis, which is summarised in Section 2.11.
- 2.10.4. All other written responses, including letters and emails, were logged as they were received to ensure all comments were collated. They were then included with the free-text response analysis collated via the survey, analysed, and reported on in the following sections.

## 2.11. Coding free-text responses

- 2.11.1. The consultation survey contained one free-text question per proposal. Such data is complex to interpret and analyse but provides valuable insight into respondents' opinions.
- 2.11.2. Free-text responses require further analysis through a process called 'coding' to identify common high-level themes and enable the categorisation of comments in 'codes'. The codes can then be analysed quantitatively to identify the most frequently recurring areas of comment.
- 2.11.3. The code frame is a list of the codes which represent the broad range of comments raised by respondents. This is created by reviewing a sample of the responses and identifying common themes, each of which is given a unique code or number.
- 2.11.4. Both the code frame and the coding underwent a quality assurance check to ensure consistency and accuracy throughout the process.
- 2.11.5. A different code frame was developed for each of the schemes. A copy of each can be found in Appendix 13 Copy of code frames.

## **3 EFFECTIVENESS OF CONSULTATION**

#### 3.1. Introduction

- 3.1.1. The effectiveness of the methods used to publicise the consultation are assessed in this section, looking at the number of responses received, online reach and engagement with the materials.
- 3.1.2. This focuses on the overall consultation exercise, whilst the analysis of the feedback received is broken down by proposal in the subsequent sections.

## 3.2. Responses to the consultation

- 3.2.1. A total of 997 surveys were completed by individual respondents during the consultation period. As respondents were able to complete the questions on more than one proposal, the combined number of surveys received amounted to 1,168. All of these were completed through the online survey, with no questionnaires received via post nor email.
- 3.2.2. As well as the consultation survey, 25 responses were received via letter or email. Of these, 19 were from members of the public, six were from organisations including businesses, community groups, statutory bodies, District and Borough Councils and elected representatives.
- 3.2.3. During the consultation period, the Council received one joint response from 29 local residents, objecting to the St Albans proposal. The number of individual signatures has not been included in our total of responses received, as the council only include completed consultation response forms and individually submitted responses within our analysed figures. Nonetheless, the response has been incorporated into our analysis and the issues raised within it are dealt with in subsequent sections.
- 3.2.4. Table 4 includes a breakdown of the methods by which Hertfordshire County Council received the responses.

Table 4: Number of consultation responses by format received

Response format	Number
Consultation Survey - online	997
Other written responses (letter or email)	25
Joint response by local residents	1
Total	1,023

## 3.3. Types of respondent

- 3.3.1. Question 1 of the survey asked respondents to indicate whether they were responding as an individual or on behalf of an organisation or group. This question was mandatory on the survey, and therefore all 997 respondents provided an answer. The results are shown in Table 5.
- 3.3.2. Also included in the table is the breakdown of the type of respondents that were received via post or email. Responses were only categorised as being on behalf of an organisation where explicitly cited.
- 3.3.3. With both formats of response combined, the vast majority (96%) of participants provided their own response, whilst the remaining 4% were on behalf of a business, community organisation, statutory body, or elected representative.

Table 5: Number of consultation responses by type of respondent

Type of	Survey	Survey	Other	Other	Overall	Overall
respondent	Number	%	written	written	Number	%
			Number	%		
Individual	966	96.9%	19	72.0%	985	96.3%
On behalf of a	31	3.1%	6	28.0%	37	3.7%
business/ charity/						
community						
organisation/						
statutory body						
Total	997	100%	25	100%	1,022	100%

3.3.1. Of the organisations who submitted responses, three completed both the online survey and a separate written response via email or post. As such, the Council received 34 individual organisational responses to the proposals. The organisations, and which proposal they provided a response to, are outlined below in Table 6.

Table 6: List of organisations who provided a response

Organisation	London	Boundary Way	Central	North	Stratford	Wiggenhall	Bridge	Digswell
	Road	roundabout	St Albans	Road	Way	Road	Road	Park Road
					junction			
20's Plenty for	Yes	No	No	No	No	No	No	No
Buntingford	162	NO	INO	INO	INO	INO	INO	INO
Attend2Health	Yes	No	No	No	No	No	No	No
BakerPringle	Yes	No	No	No	No	No	No	No
Box Bike Delivery	No	No	No	Yes	No	No	No	No
Buntingford Chamber of	Yes	No	No	No	No	No	No	No
Commerce	163	140	INO	140	INO	140	INO	INO
Buntingford Town Council	Yes	No	No	No	No	No	No	No
Buntings Nursery	Yes	No	No	No	No	No	No	No
Bus Users' Group	No	No	No	Yes	No	No	No	No
Stevenage	INO	INO	INO	162	INO	INO	INO	INO
Canners & Packers Intl	No	No	Yes	No	No	No	No	No
Ltd	INO	INO	165	INO	INO	INO	INO	INO
Cassiobury Residents'	No	No	No	No	Yes	No	No	No
Association	INO	INO	INU	INO	162	INU	INO	INU
Cycling UK Stevenage	No	No	No	Yes	No	No	No	No
	1		1	1	1	1		l

Organisation	London	Boundary Way	Central	North	Stratford	Wiggenhall	Bridge	Digswell
	Road	roundabout	St Albans	Road	Way	Road	Road	Park Road
					junction			
Dacorum Borough	No	Yes	No	No	No	No	No	No
Council	140	100		140	140	140	140	110
Digswell Residents	No	No	No	No	No	No	No	Yes
Association	140	140	140	140	INO	140	140	163
E. Seymour Funeral	No	No	Yes	No	No	No	No	No
Directors	140	140	163	140	INO	140	140	INO
East Herts District	Yes	No	No	No	No	No	No	No
Council	res	140	140	140	110	110		110
Hertfordshire	Yes	No	No	No	No	No	No	No
Constabulary	103	NO	140	140	140	140	INO	140
Hertfordshire	No	No	No	Yes	No	No	No	No
Constabulary	140	140	140	103	140	140	140	140
Hertfordshire	No	No	No	No	No	No	Yes	Yes
Constabulary	110		110	110	110		100	100
Hertfordshire County	Yes	No	No	No	No	No	No	No
Council (County Cllr)	163	140	140	140	140	140	140	140
Lanchester Community	No	No	No	No	Yes	No	No	No
Free School	140	140	140	140	103	140	140	110

Organisation	London	Boundary Way	Central	North	Stratford	Wiggenhall	Bridge	Digswell
	Road	roundabout	St Albans	Road	Way	Road	Road	Park Road
					junction			
Leverstock Green Village	No	Yes	No	No	No	No	No	No
Association	INO	res	INO	INO	INO	INO	INO	INO
London Northwestern	No	Yes	Yes	Yes	Yes	Yes	No	No
Railway	INO	res	165	165	165	162	INO	INO
Murphy Group	No	Yes	No	No	No	No	No	No
Nascot Residents'	No	No	No	No	Yes	Yes	No	No
Association, Watford	INO	NO	INO	140	163	163	INO	INO
North Hertfordshire	No	No	No	Yes	No	No	No	No
District Council	NO	INO	140	100	140		140	140
Postels sports and social	No	No	No	Yes	No	No	No	No
club	110	140	140	163	INO	140	INO	140
Potters Bar and St.								
Albans transport (bus)	No	No	Yes	No	No	No	No	No
user group								
Ramblers	Yes	No		No	No	No	No	No
Ramblers	No	No	Yes	No	No	No	No	No
SPOKES - SW Herts.								
Cycling Group + Cycling	No	No	No	No	Yes	Yes	No	No
UK local rep								

Organisation	London Road	Boundary Way roundabout	Central St Albans	North Road	Stratford Way junction	Wiggenhall Road	Bridge Road	Digswell Park Road
St Albans Cycle Campaign (STACC)	No	No	Yes	No	No	No	No	No
Stevenage Borough Council	No	No	No	Yes	No	No	No	No
Stevenage Cycling Hub CIC	No	No	No	Yes	No	No	No	No
WelHatCycling	No	No	No	No	No	No	Yes	Yes

- 3.3.2. The analysis of comments from the organisational responses can be found from Section 6 onwards, as part of the analysis of the feedback for each individual proposal.
- 3.3.3. Respondents to the survey were also asked to indicate the age bracket (Question 37) to which they belong. As shown in Figure 1, almost two thirds (64%) of respondents who completed the question were aged between 35–64 years. A quarter of them were over the age of 65.

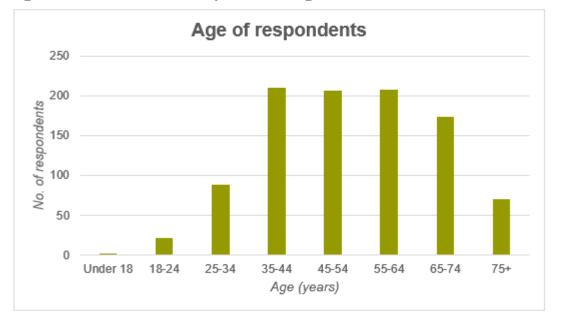
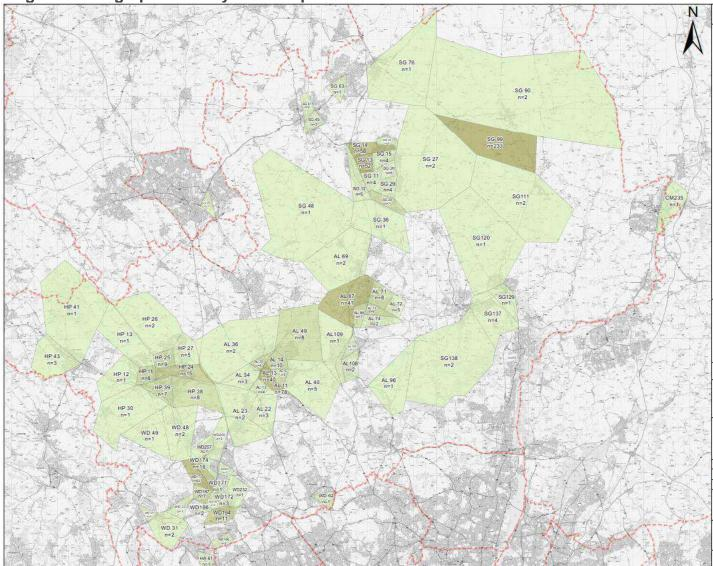


Figure 1: Question 37 - respondents' age

Base: all who provided a response (n: 982)

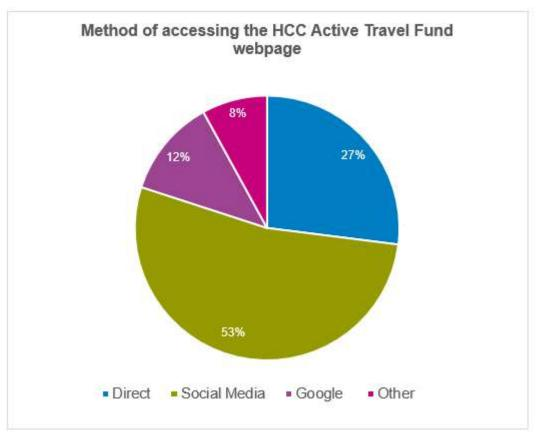
- 3.3.4. The most recently available <u>Census data taken from Nomis</u> (2011) for the county indicates that approximately 63% of the Hertfordshire population fall into the 30-64 and over 65 brackets. This suggests that an above average proportion of middle-aged and older generations responded to the consultation, whilst the younger age groups, particularly the under 18s, were under-represented.
- 3.3.5. Question 38 of the survey asked respondents to provide the first 5 digits of their postcode to enable geographic analysis of the responses. A total of 976 respondents provided their postcode. From this total, a further 94 were precluded from the analysis as they were inputted in varying incomplete formats. As such, a total of 882 postcodes are documented in Figure 2 below.
- 3.3.6. Nearly all of the responses have come from within the county (>99%), with less than five postcodes originating from outside of Hertfordshire. As expected, the closer the postcode regions were to the proposal location, the higher the number of respondents.
- 3.3.7. The highest volume of respondents came from the SG9 9 area, near to the London Road, Buntingford proposal. Further analysis by the individual proposals on the postcode origins of the respondents can be found in Section 5 onwards.



#### 3.4. Consultation awareness

- 3.4.1. Various channels and materials were used during the consultation to provide detail to the public on the designs as well as to raise awareness and encourage participation.
- 3.4.2. The website was the main destination for people interested in the consultation; all promotional content (e.g. press release, social media) directed visitors to this page. Between 1–30 July, the Active Travel consultation page received 4,822 total visits. Of those, 81% were unique visitors (n: 3,907).
- 3.4.3. As shown in Figures 3 and 4, most visitors accessed the site on a mobile device, while the majority of visits were via a social media platform.

Figure 3 Method of accessing site



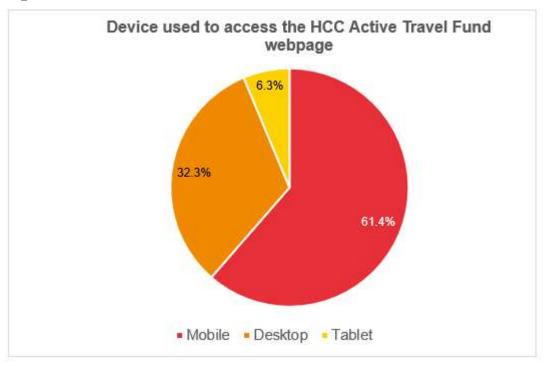


Figure 4 Device used to access site

3.4.4. The StoryMaps were divided by town with six individual URLs, enabling analysis of unique visits to the different proposal pages.

As shown in Table 7, Stevenage received the most unique visits at 1,498. All of the proposals reached similar numbers, with the exception of Welwyn Garden City. Despite the StoryMap containing two proposals, Bridge Road and Digswell Park Road, the site received significantly fewer visits, at 714.

Table 7: Number of visitors to online materials

Town	Number of unique visits to StoryMap
Buntingford	1,191
Hemel Hempstead	1,147
St Albans	1,301
Stevenage	1,498
Watford	1,138
Welwyn Garden City	714
Total	6,989

3.4.5. Question 39 of the consultation survey asked respondents how they found out about the consultation. Respondents were provided with a list of nine options as well as 'other', and asked to tick one, indicating the main mechanism. The results are show in Figure 5 below.

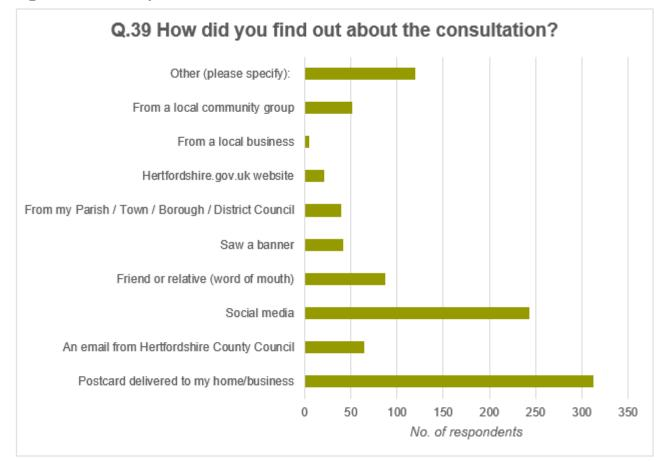


Figure 5: How respondents heard about the consultation

Base: all who provided a response (n: 987)

- 3.4.6. As shown, the most effective means of communicating the consultation was the postcard delivery. Of those that answered the question, 312 individuals, totalling 32%, stated that the main way they heard about the consultation was through the postcard that was delivered to their home or business.
- 3.4.7. The second most popular was social media, with a quarter of respondents stating they found out through the content publicised on Twitter and Facebook. As shown in Figure 4, more than half of the visitors to the webpage arrived through social media sites.
- 3.4.8. 12% of respondents (120) gave 'other' as their answer to the question. When 'other' was selected on the survey, this offered the opportunity to explain where they had found out, in a free-text comment. Of these 'other' responses, 116 provided an information source, whilst the remaining 5 took the opportunity to make a comment about the proposal.
- 3.4.9. The most frequently cited 'other' sources were:
  - Local news sites, including Google localised news (50 comments; 42%)
  - MP and/or Councillor email or newsletter (20 comments; 17%)
  - School newsletter (14 comments; 12%)
- 3.4.10. Six 'other' responses (representing 5% of the feedback) stated that they heard through more than one of the methods listed.

## 4 VIEWS ON ATF PROPOSALS

- 4.1.1. The following sections outline the opinions of the respondents set out in the online survey and from any other written responses. The feedback has been split into individual sections for each proposal.
- 4.1.2. The analysis includes the responses from individuals and those provided on behalf of an organisation, in order to understand the full range of comments on the proposed design.
- 4.1.3. Each section includes the findings of both closed and open response (free text) questions. As described in Section 2, free-text comments provided through the survey have been coded to aid analysis and interpretation.
- 4.1.4. The most frequently recurring codes are included in this section, while a full frequency table, showing the number of times all codes were used in this analysis, can be found in Appendix 14 Full frequency coding table. Our responses to the most frequently recurring themes that emerged from these comments can be found in Section 13.
- 4.1.5. Please note that where percentages have been included, they are rounded to the nearest whole percentage point. As such, totals may not always equal 100.
- 4.1.6. The following sections set out the analysis of the feedback received for the eight proposed schemes:
  - London Road, Buntingford
  - Boundary Way roundabout, Hemel Hempstead
  - Central St Albans
  - North Road, Stevenage
  - Stratford Way junction, Watford
  - Wiggenhall Road, Watford
  - Bridge Road, Welwyn Garden City
  - Digswell Park Road, Welwyn Garden City

# 5 LONDON ROAD, BUNTINGFORD

#### 5.1. Scheme details

- 5.1.1. Buntingford is a compact rural town with good cycling and walking potential, and London Road/Station Road is the main north-south route for all traffic. Traffic congestion is an issue, particularly at peak times, so the proposal would look to offer more choice to those who wish to cycle and walk through the town, to encourage lower vehicle use.
- 5.1.2. The proposal includes the provision of a shared use path for walking and cycling in both directions along the eastern side of Station Road/London Road, with a number of new crossing points installed, new and improved bus stops, and reduction to existing speed limits.
- 5.1.3. An example of what the proposal would look like is included in Figure 6 below.





## 5.2. Demographics

- 5.2.1. In total, the Council received 292 responses regarding the proposal for London Road, the highest number of responses across all eight proposals. This included 287 responses through the online survey and five written responses. Of the 292 responses, 10 were on behalf of an organisation (eight surveys and two provided other written responses).
- 5.2.2. Four respondents to the London Road proposal chose not to complete Question 37, asking for their age bracket. The breakdown of the age of respondents can be seen in Figure 7.

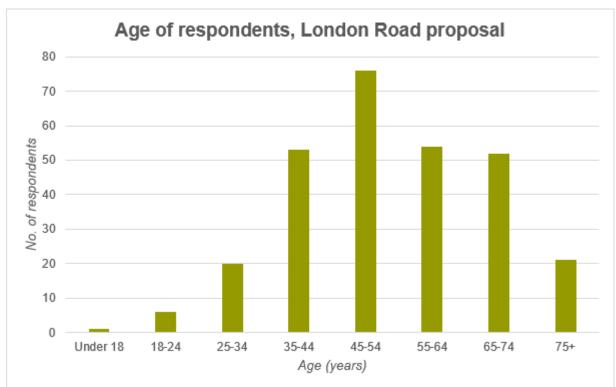


Figure 7: Age of respondents (London Road)

- 5.2.3. The most common age bracket was 45-54 years with 76 of the 283 respondents choosing it (27%). The range of ages provided is similar to that seen across all proposals, with most of the respondents (83%) aged between 35 and 74 years.
- 5.2.4. Of the 287 individual responses received to the London Road proposal, two individuals did not answer Question 39 which asked how they found out about the consultation. From those who did respond, the most effective method for communicating the consultation was through the postcards which were delivered to homes and businesses. More than 40% (115 out of 285) stated they heard through the postcard being delivered, on which contained the computer-generated image of the proposed design, information on the scheme and details of where to share their views.

- 5.2.5. The second most effective mechanism for promoting the consultation was social media, with 99 out of 285 respondents (35%). This meant that three-quarters of the London Road responses were promoted by the postcards and social media. As a proportion, this is higher than across all the proposals.
- 5.2.6. The complete results showing how those who responded to the London Road proposal found out about the consultation can be found in Table 8 below.

Table 8: How respondents heard about the consultation

Source	No. of	% of	
	respondents	respondents	
An email from Hertfordshire County Council	15	5%	
Friend or relative (word of mouth)	22	8%	
From a local business	2	1%	
From a local community group	11	4%	
From my Parish / Town / Borough / District Council	2	1%	
Hertfordshire.gov.uk website	5	2%	
Other	14	5%	
Postcard delivered to my home/business	115	40%	
Social media	99	35%	

- 5.2.1. Of the 287 responses received through the online survey to the London Road proposals, 260 provided their postcode to allow geographic analysis of the responses.
- 5.2.2. Figure 8 below shows this analysis, highlighting both where the respondents are answering from, and what response they gave when asked about their thoughts on the proposals. The darker the shading, the more responses from individuals in that postcode. The pie charts indicate respondents' attitudes to the proposals with red and orange attributed to 'strongly disagree' and 'tend to disagree' respectively, and the dark and light green representing 'strongly agree' and 'tend to agree'.
- 5.2.3. The full breakdown of the responses received in the survey are analysed in more detail in Section 5.3.
- 5.2.4. The highest levels of respondents to the scheme were based around the proposal location in Buntingford, as shown by the darker shading. The highest numbers of respondents to the scheme were based around the proposal location, either just to the south of Buntingford or around the town itself. There were also a number of responses from other towns across the county, including Hertford, St Albans and Watford.

5.2.5. The pie charts give an overall view of the prevailing attitudes to the proposals, with the five-point scale represented in the colour scheme. It is clear that the negative views, shown in red and orange, are more prevalent closer to the scheme location, whereas as we move further away, generally opinions shift to positive, either 'strongly agree' or 'tend to agree'.

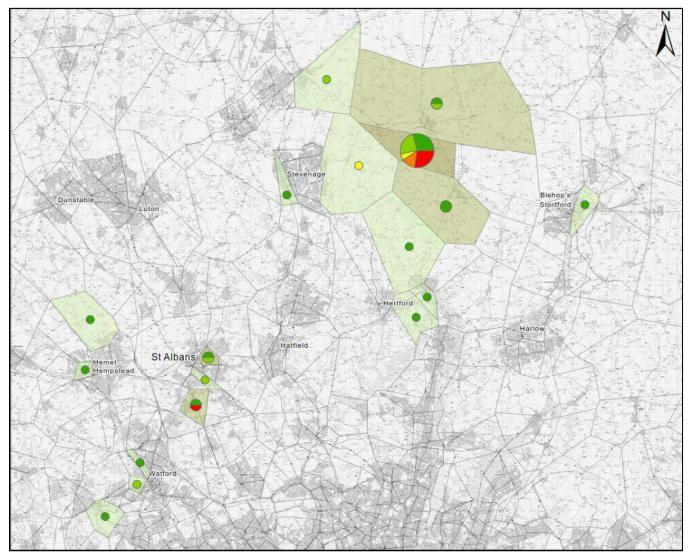


Figure 8: Geographical analysis of responses (London Road)

## Key:

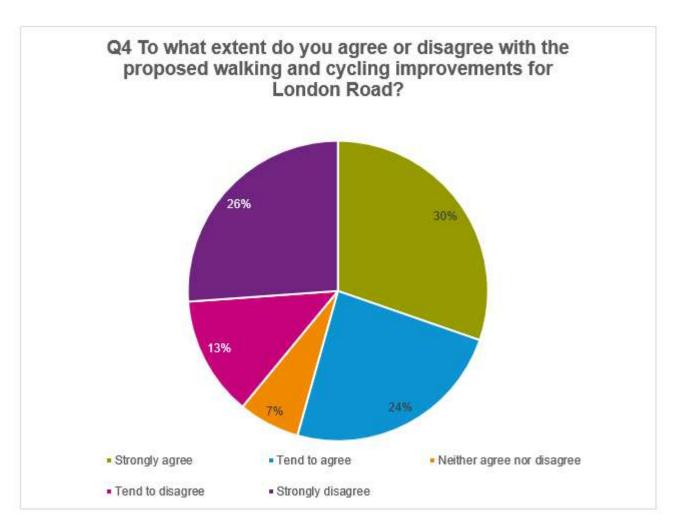
Q5. To what extent do



## 5.3. Survey results

- 5.3.1. Question 4 asked respondents to what extent they agree or disagree with the overall proposals for London Road. They were asked to respond using a five-point scale ranging from 'strongly agree' through to 'strongly disagree' as well as a 'don't know' options.
- 5.3.2. Figure 9 shows that the majority of respondents agree with the proposals, with 156 out of 287 (54%) stating they either 'strongly agree' or 'agree' with the proposals. Forty per cent (112 of 287) opposed the proposal, while 19 individual responses (7%) stated that they neither agreed nor disagreed with the plans.

Figure 9: Extent of agreement with the London Road proposal

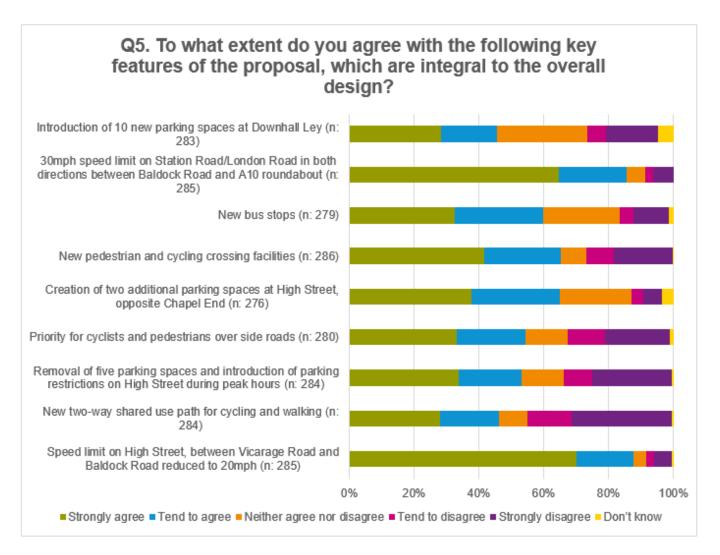


Base: all who responded (n: 287)

- 5.3.3. Respondents were subsequently asked about their attitudes to certain key features of the proposal which are integral to the design.
- 5.3.4. As shown in Figure 10, the question focused on nine key features of the design, including:
  - Reduction to the speed limit between Vicarage Road and Baldock Road

- A new two-way shared use path
- Removal of parking spaces and new parking restrictions on High Street
- Priority for cyclists and pedestrians over side roads
- Creation of two new parking spaces opposite Chapel End
- New pedestrian and cycling crossing facilities
- New bus stops
- Reduction to the speed limit between Baldock Road and A10 roundabout
- Introduction of new parking spaces at Downhall Ley
- 5.3.5. The two features which received the most support was the reduction in speed limits: the 30mph limit on Station Road/London Road with 86% overall agreement (244 of 285 responses) and the 20mph limit on High Street with 88% combined agreement (250 of 285).
- 5.3.6. The feature that received the largest number of 'strongly disagree' and 'tend to disagree' results was the proposed new two-way shared use path for cycling and walking. 127 respondents out of 284 (45%) disagreed with the proposal to some extent. Although this aspect of the proposal attracted more disagreement than other features, the results were polarised and a higher proportion (46%, 131 of 284) agreed with it to some extent.
- 5.3.7. The two features related to the additional parking spaces received the highest number of 'neither agree nor disagree' views. The 10 spaces at Downhall Ley received 79 responses (of 283; 28%) and the two new spaces opposite Chapel End received 61 responses (of 276; 22%). Both features attracted more overall agreement than disagreement.

Figure 10: Extent of agreement with different key features of the design



- 5.3.8. Of the 287 respondents via the online survey, 217 chose to answer Question 7, which was a free text answer asking participants if they had any further comments on the proposal. These were coded as per the code frame in Appendix 13. The most frequently recurring codes (top ten unique code descriptions, or where the description accounts for 3% or more of the total coded comments) for the London Road proposals have been included in Table 9 below.
- 5.3.9. The results show that the most frequently occurring code was the opposition to the removal of vegetation along the route. Forty-five (of 713) coded comments were accumulated from the respondents' feedback, amounting to 6% of the total coded comments. The designs indicated the need to remove some existing vegetation along the route to provide space for the shared use path, however multiple comments were received in opposition to this, with examples including 'the removal of any mature trees to facilitate plans must be strongly resisted' and 'the removal of mature tree for them to be replaced by young trees and shrubs is just ridiculous'.

- 5.3.10. The second most frequently recurring theme related to existing issues of speeding and unsafe driving. For this theme, 33 coded comments were collated (5%), with respondents specifically highlighting problems around anti-social driving, the lack of clarity on the existing speed limit, and the danger that poses to those walking and cycling. As well as supporting the need for a speed limit reduction, a theme which received 29 coded comments (3%), the comments also suggested further traffic calming measures such as speed bumps and signage.
- 5.3.11. There were a number of comments that opposed the proposal, with some key themes emerging that stated the design was a waste of money (28; 4%), the cycle lane was not needed (20; 3%) or that they fundamentally disagree with shared space for cycling and pedestrians (18; 3%). This last point may well be reflective of the lack of support for the shared use path seen in the results to Question 5.

Table 9: Most frequently recurring codes for London Road

Code description	No. of coded	% of coded
	comments	comments
Oppose removal of vegetation	45	6%
Existing road speeding / speed monitoring /unsafe	33	5%
driving		
General support	29	4%
Support speed limit reduction	29	4%
Oppose - waste of money	28	4%
Oppose new crossings	24	3%
Existing situation is dangerous for	23	3%
pedestrians/cyclists		
Scheme will decrease safety	23	3%
Oppose - cycle lane not needed/ won't be used	20	3%
Existing issues with unsafe cycling	19	3%
Existing issues with junctions	19	3%
Need to monitor speed limits	19	3%
Oppose new/increase parking spaces	19	3%
Oppose - don't support shared space for	18	3%
cyclist/pedestrians		
Shared spaces between cycles and pedestrians are	17	2%
dangerous		
Scheme would increase congestion traffic flow	17	2%

### 5.4. Individual written responses

- 5.4.1. During the consultation period, Hertfordshire County Council received three written responses regarding the London Road proposal from individuals. These were all received through our dedicated ATF inbox. The key points that emerged from these responses are summarised below:
  - i. Item Number ATF012
  - The respondent welcomed the proposals for London Road but noted a number of factors that should be incorporated into design including lower speed limits, more parking spaces, more crossings and the widening of het footpath
  - The respondent also proposed the possibility of converting the space by Snells Mead into parking spaces
    - ii. Item Number ATF031
  - The respondent disagreed with the proposal, and stated that wider consideration needs to be taken looking at the whole town and its upcoming developments to address issues like inadequate public transport and vehicle movements
  - They also noted that, in accordance with LTN1/20, a shared use path should be the last resort and the design would bring conflict with pedestrians
  - They referenced a number of perceived design flaws, specifically the removal of mature trees, vehicle and non-motorised user conflict, and the enforcement of parking restrictions
  - The respondent also provided further suggestions for restricting vehicle movements around the High Street area

# 5.5. Organisational responses

5.5.1. In total, 10 organisational responses were received regarding the London Road proposals. Of these, eight organisations completed the online survey and the analysis of their responses has been included in Section 5.3. Two of the organisations submitted their response via email and these are summarised in Table 10 below.

Table 10 Other written responses from organisations (London Road)

Organisation	Primary themes of response		
Buntingford Town Council	BTC was generally supportive of the proposed scheme for London Road and provided comments on the design to be considered, including:		
	The number of mature trees that may need to be removed and proposed if the route can deviate to avoid the losses		
	Further restrictions to parking around the Owles     Lane entrance to facilitate traffic flow and farm     access		
	<ul> <li>Safety audits to ensure driver visibility where pedestrians and cyclists have priority</li> </ul>		
	Re-design of Aspenden Road junction to limit potential congestion		
	<ul> <li>Introduction of the 20mph speed limit on feeder roads around High Street</li> </ul>		
East Hertfordshire District Council	East Herts DC support the scheme's overall concept and its individual measures		
	They extend their support further stating the proposals adheres to the LTN1/20 and the East Herts District Plan, support active travel measures and improving conditions for vulnerable road users		

# **6 BOUNDARY WAY ROUNDABOUT, HEMEL HEMPSTEAD**

#### Scheme details 6.1.

- 6.1.1. Boundary Way is one of the key access roads through Hemel Hempstead Industrial Estate. The roundabout is a key junction of the Buncefield Lane quietway project, which is a proposed north-south corridor for pedestrians and cyclists along Buncefield Lane, extending from Green Lane in the south to the Nickey Line in the north.
- 6.1.2. The scheme proposes road layout changes to provide a 'Dutch style' roundabout, which would involve a reduction to the number of lanes on each arm, with dedicated space for cyclists around the entire junction, separated from the carriageway. It would also include widened footways with pedestrian crossings on all arms, and lower speed limit of 20mph on all approaches.
- 6.1.3. An example of what the proposal would look like is included in Figure 11 below.

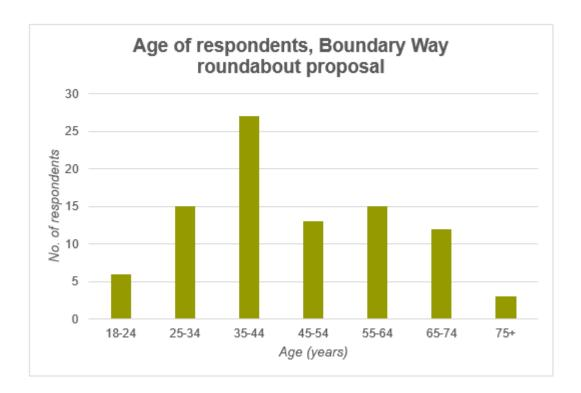




### 6.2. Demographics

- 6.2.1. In total, Hertfordshire County Council received 92 responses regarding the proposal for Boundary Way roundabout. This included 91 responses through the online survey and one other written response. Of the 92 responses, four were on behalf of an organisation (three online surveys and one provided the written response).
- 6.2.2. All those who responded to the questions on the Boundary Way roundabout proposal completed Question 37, asking for their age bracket. The most common age bracket was 35-44 years with 26 of the 90 respondents choosing it, amounting to 28%. The breakdown of the age of respondents can be seen in Figure 12.
- 6.2.3. This follows the trend set by all respondents to the survey, with the majority falling in the 35-44 bracket. However, the Boundary Way proposal did receive a higher proportion of younger respondents, with 23% (21 respondents) between the ages of 18-34.

Figure 12: Age of respondents (Boundary Way Roundabout)



6.2.4. All 91 respondents to the Boundary Way proposal answered Question 39 asking how they found out about the consultation. The most effective means of communicating the consultation in Hemel Hempstead was social media, where 43 out of 91 respondents (47%) said they found out through a social media channel such as Facebook, Twitter or LinkedIn. Dacorum Borough Council also supported with the promotion of the consultation by sharing content through its social media channels, which may have led to the high percentage of respondents choosing it.

- 6.2.5. Contrary to the overall responses, only 3% of respondents found out through the postcard. This may well be reflective of both the volume sent, which was significantly lower than the other proposals, and the profile of residences in the area, with lots of commercial and industrial units.
- 6.2.6. The complete results showing how those who responded to the Boundary Way proposal found out about the consultation can be found in Table 11 below.

Table 11 How respondents heard about the consultation (Boundary Way responses)

Source	No. of	% of
	respondents	respondents
An email from Hertfordshire County Council	17	19%
Friend or relative (word of mouth)	2	2%
From a local business	1	1%
From a local community group	4	4%
From my Parish / Town / Borough / District Council	3	3%
Hertfordshire.gov.uk website	2	2%
Other	16	18%
Postcard delivered to my home/business	3	3%
Social media	43	47%

(Note: percentages do not equal 100 due to rounding)

- 6.2.7. Of the 91 responses received through the online survey to the Boundary Way proposals, 74 provided their postcode to allow geographic analysis of the responses. Seventeen either did not provide a postcode or were inputted in an incomplete format and therefore cannot be included.
- 6.2.8. Figure 13 below shows this analysis, highlighting both where the respondents are answering from and what response they gave on the survey when asked about their attitude on the proposals area. The majority of the respondents were based around Hemel Hempstead, however there were also a number of responses from varying locations across the county. As the proposal is in an industrial estate, this result may be representative of those who work near the scheme location, and are therefore keen to share their views, but live in a different town or city.
- 6.2.9. The colours on the pie charts indicate attitude towards the proposal, with red and orange attributed to 'strongly disagree' and 'tend to disagree' respectively, and the dark and light green showing more positive attitudes, representing 'strongly agree' and 'tend to agree'. The full breakdown of the responses received in the survey are analysed in more detail in Section 6.3.

6.2.10. The results for the Boundary Way proposal shows that the negative views were more common the closer to the scheme location, whilst the more positive responses were situated slightly further away although overall the proposal appears to be more widely supported.

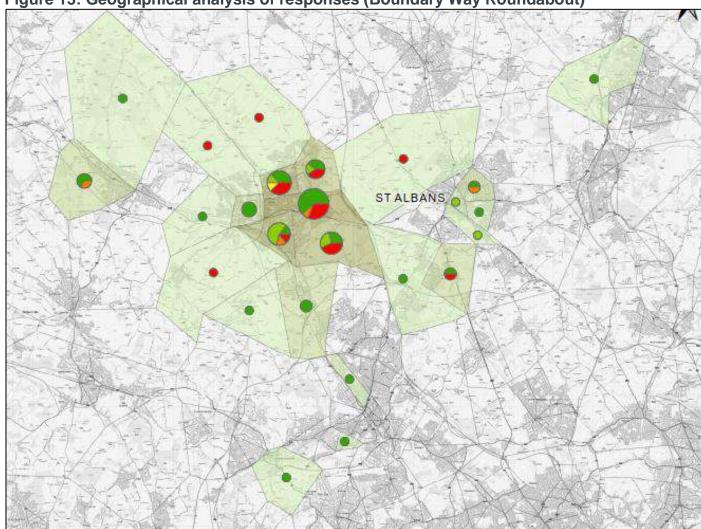


Figure 13: Geographical analysis of responses (Boundary Way Roundabout)

## Key:

Q8. To what extent do you agree of disagree with the proposed walking and cycling improvements for Boundary Way Roundabout?



### 6.3. Survey results

- 6.3.1. Question 8 asked respondents to what extent they agree or disagree with the overall proposals for Boundary Way roundabout. They were asked to respond using a five-point scale ranging from 'strongly agree' through to 'strongly disagree' as well as a 'don't know' option.
- 6.3.2. Figure 14 shows that the majority of the respondents agreed with the proposals to some extent, with 58 out of 91 responses stating they either 'strongly agree' or 'agree' with the proposals. This equates to almost two-thirds of all respondents. Twenty-one (23%) respondents said they strongly disagreed with the designs overall.

Figure 14: Extent of agreement with the Boundary Way proposals

Base: all who provided a response (n: 91)

- 6.3.3. Respondents were subsequently asked about their attitudes to certain key features of the proposal which are integral to the design. This allows a more in-depth analysis of the scheme by providing a better understanding of participants opinions on certain aspects.
- 6.3.4. As shown in Figure 15, Question 9 pulled out five key features of the design, including the new signage and lighting, the reduction to the speed limit, the reduction to traffic lanes, a new cycle track, and new pedestrian facilities. For each of the five features, the highest proportion of respondents agreed (either strongly agree or tend to agree) with the designs.

- 6.3.5. The strongest majority was for the new signage and lighting that would be installed, with 85% of respondents (76 individual replies) choosing either strongly agree or tend to agree and only 7 respondents selecting strongly disagree or tend to disagree.
- 6.3.6. The reduction of lanes to one lane for traffic in each direction on all approaches was less well supported. Although the highest number of individual respondents agreed with the feature at 55 (61%), almost a third disagreed with the lane reduction. Twenty-nine respondents said they strongly disagree or tend to disagree, which was the highest number of replies against an individual feature.

Q9. To what extent do you agree with the following key features of the proposal, which are integral to the overall design?

New signage and lighting installed
Reduction in speed limit to 20mph

Reduction of lanes to one lane for traffic in each direction on all approaches

New circular, protected cycle track around the roundabout

New pedestrian crossings and wider footways around the roundabout

Figure 15: Extent of agreement with different key features of the design

Base: all who provided a response (n: 90)

■ Strongly agree

■ Tend to disagree

6.3.7. Of the 91 respondents via the online survey, 58 chose to answer Question 10, which was a free text answer asking participants if they had any further comments on the proposal. These were coded as per the code frame in Appendix 13. Table 12 Most frequently recurring codes for Boundary Way below shows the results of the most frequently mentioned coded comments for the Boundary Way proposal.

10%

■Tend to agree

■ Strongly disagree

20%

30%

40%

Don't know

50%

Neither agree nor disagree

60%

70%

80%

6.3.8. Table 12 shows that the most commonly recurring code was in support of the proposals in Hemel Hempstead with 18 out of 147 coded comments (12%). Following this, 9% (13 comments) gave feedback suggesting only partial support, and that they would prefer such improvements to be put in place elsewhere. Namely, respondents whose replies were coded to this theme suggested that cycling and walking improvements were required in the town centre and around residential areas, rather than the industrial estate.

90% 100%

- 6.3.9. The third most frequently occurring code was around the concern that the proposal of the 'Dutch-style' roundabout would increase congestion and/or worsen traffic flow. Twelve coded comments were attributed to this description, accounting for 8% of all coded comments, with examples including 'It'll just cause more traffic jam during rush hour with people trying to get to the M1' and '...the junction is already at capacity during certain periods of the day. Removal of highway lanes can only exacerbate this'.
- 6.3.10. Of the 12 coded comments, a third explicitly referenced the impact that the lane reduction would have on traffic flow, which was the same proportion to the 33% who disagreed with the reduction in traffic lanes highlighted in Figure 15.

Table 12 Most frequently recurring codes for Boundary Way

Code description	No. of coded comments	% of coded comments
General support	18	12%
Partial support - improvements needed elsewhere	13	9%
Scheme would increase congestion/ worsen traffic flow	12	8%
Suggestion of other improvements outside of scope	8	5%
Further information required	8	5%
Further proposal- additional cycling improvements	7	5%
Oppose - cycle lane not needed/ won't be used	6	4%
Scheme will decrease safety	6	4%
Oppose - waste of money	5	3%
Further proposal - additional safety improvements	5	3%
Oppose - road improvements should be prioritised	4	3%
Existing situation is dangerous for pedestrians/ cyclists	4	3%
Scheme will improve safety	4	3%

# 6.4. Individual written responses

6.4.1. No other written responses were received from individuals regarding the Boundary Way roundabout proposals.

# 6.5. Organisational responses

6.5.1. Four responses were received on behalf of an organisation regarding the Boundary Way proposals during the consultation period. Three completed the survey and analysis of their responses has been included in Section 6.3. One response was received via email and this is summarised in Table 13.

**Table 13: Organisational responses to Boundary Way proposals** 

Name of	Primary themes of response	
Organisation		
Dacorum Borough Council	<ul> <li>DBC was generally supportive of the proposed changes to provide a Dutch-style roundabout</li> <li>Comments were provided asking for consideration of further road markings, signage and lighting requirements to ensure safety for all users</li> <li>The response reiterated the existing congestion issues around the roundabout and asked for reassurance that the modelling is thorough to ensure that it will have a minimal impact on queuing</li> </ul>	

# 7 NORTH ROAD, STEVENAGE

#### 7.1. Scheme details

- 7.1.1. North Road is a key north-west route, connecting Stevenage Old Town, past the Lister Hospital, to Graveley Road. The proposal includes the reallocation of road space to provide a separated two-way cycle lane running along the eastern side of North Road between Coreys Mill Lane and the A602 Lytton Way gyratory. There would also be new crossing facilities installed and better signage to local routes.
- 7.1.2. As well as this proposal, two extensions to the scheme were also proposed as part of the consultation. These included a link northward, from Coreys Mill Lane and Lister Close, and southwards, between the A602 Lytton Way gyratory and High Street.
- 7.1.3. The proposal was identified as a strategic route between north Stevenage and the Old Town as part of Stevenage Borough Council's Local Cycling and Walking Infrastructure Plan. It would link up the proposed housing development identified in the Local Plan with key employment centres, schools and transport hubs. The route would also provide connections to the National Cycling Network, Stevenage High Street and surrounding countryside.
- 7.1.4. An example of what the proposal would look like is included in Figure 16 below.



Figure 16: Computer-generated image of the North Road proposals

### 7.2. Demographics

- 7.2.1. In total, Hertfordshire County Council received 196 responses regarding the North Road proposals, the third highest response rate. Of the 196 responses, 191 were received through the online survey with five other written responses received through the dedicated inbox. Nine responses were made on behalf of an organisation, with seven completing the online survey and two sending their response via email.
- 7.2.2. Five individuals who responded to the questions on the North Road proposals chose not to answer Question 37, which asked participants to indicate their age bracket. Of the 186 respondents who answered, 28% (53 responses) were aged between 55 and 64. The second most common age bracket was 35-44 years with 40 (22%) respondents selecting it.
- 7.2.3. As with the other proposals the vast majority fall within the middle and older age brackets, with 81% of respondents aged between 35 and 74 years. The fewest responses came from the youngest age bracket, with four individuals completing the responses aged 24 or younger.
- 7.2.4. The breakdown of the age of respondents can be seen in Figure 17 below.

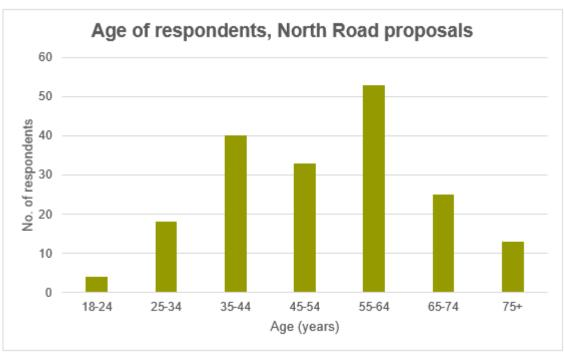


Figure 17: Age of respondents (North Road)

Base: all who responded (n: 186)

7.2.5. Question 39 asked participants of the online survey to state how they found out about the consultation. Five individuals chose not to answer this question. Of the 186 responses, the most common source was the postcard to homes and businesses, which accounted for one-third of respondents (61 out of 186).

- 7.2.6. The second most common method was through social media with 36 of 186 respondents (19%) selecting it. Twenty-nine respondents (16%) chose 'other' as their main method, which was the third most popular choice. The majority of these (16 of 29; 55%) stated that they found out through a local paper, with examples including The Comet and the Herts Advertiser. Seven of the 29 'other' responses (24%) stated that they heard through a local school.
- 7.2.7. The complete results showing how those who responded to the North Road proposals found out about the consultation can be found in Table 14 below.

Table 14: How respondents heard about the consultation (North Road, Stevenage)

Source	No. of	% of
Source	respondents	respondents
An email from Hertfordshire County Council	10	5%
Friend or relative (word of mouth)	18	10%
From a local business	1	1%
From a local community group	9	5%
Hertfordshire.gov.uk website	5	3%
Other	29	16%
Postcard delivered to my home/business	61	33%
Saw a banner	17	9%
Social media	36	19%

- 7.2.1. Of the 191 responses received through the online survey, 159 provided their postcode in Question 38 to allow geographic analysis of the responses. Thirty-two either did not provide a postcode or were inputted in an incomplete format and therefore cannot be included.
- 7.2.2. Figure 18 below shows this analysis, highlighting both where the respondents are answering from, and what response they gave when asked about their thoughts on the proposals. The darker the shading, the more responses from individuals in that postcode. The pie charts indicate respondents' attitudes to the proposals with red and orange attributed to 'strongly disagree' and 'tend to disagree' respectively, and the dark and light green representing 'strongly agree' and 'tend to agree'.
- 7.2.3. The full breakdown of the responses received in the survey are analysed in more detail in Section 7.3.
- 7.2.4. As expected, the highest levels of respondents to the scheme are clustered around the proposal location and Stevenage town centre. There are a number of outliers, with responses coming in from as far south as Watford, St Albans, Hatfield, and Hertford. A small number of responses were received from further north, around Hitchin.

7.2.5. The pie charts give an overall view of the prevailing attitudes to the proposals, with the five-point scale represented in the colour scheme. Most of the negative views, shown in red and orange, are situated closer to the scheme particularly to the north and east of Stevenage. Towards the southern end of the tow, and looking wider across the county, generally the opinions shift to positive, either 'strongly agree' or 'tend to agree' shown in the shades of green. This is common, as those closest to the scheme are more likely to view the proposal negatively as it will have the greatest impact on them.

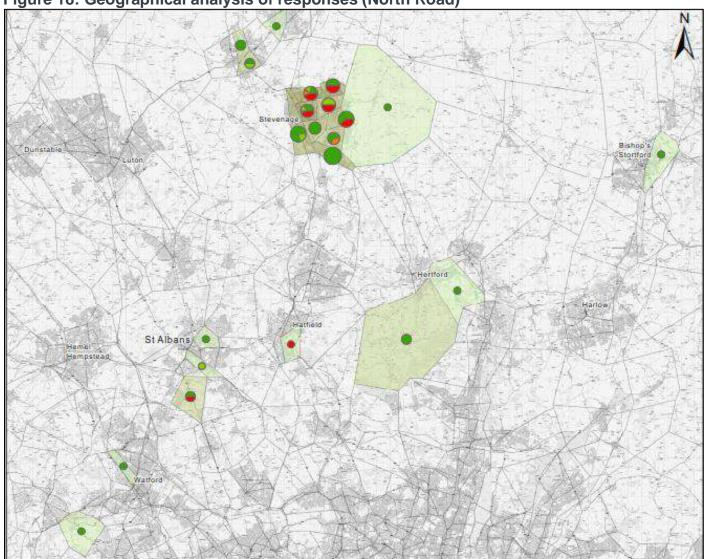


Figure 18: Geographical analysis of responses (North Road)

## Key:

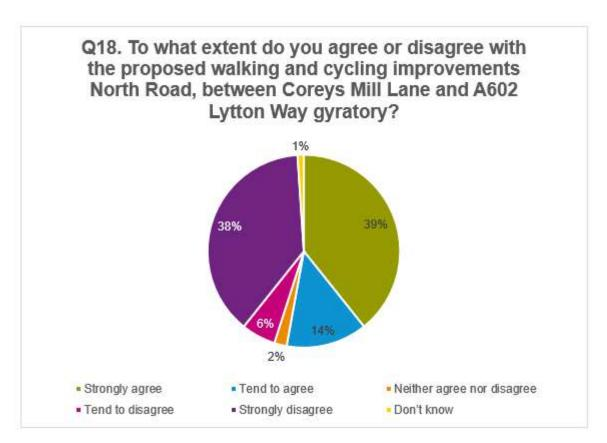
Q18. To what extent do you agree of disagree with the proposed walking and cycling improvements for North Road, beween Coreys Mill Lane and A602 Lytton Way gyratory?

		Responses	
	Strongly agree	1	
0	Tend to agree	2	
0	Neither agree or disagree	3 - 4	
0	Tend to disagree	5 - 7	
•	Strongly disagree	8 - 57	

### 7.3. Survey results

- 7.3.1. Question 18 asked respondents to what extent they agree or disagree with the proposals for the North Road scheme, between Coreys Mill Lane and A602 Lytton Way gyratory. They were asked to respond using a five-point scale ranging from 'strongly agree' through to 'strongly disagree' as well as a 'don't know' options.
- 7.3.2. Figure 19 shows that the opinions on the North Road proposal were polarised, with 39% of respondents (75 of 191) stating they strongly agreed with the proposal, and 38% (73 of 191) stating that they strongly disagreed. However, when the responses that selected tended to agree/disagree are included, the majority shifts to agreement, with 53% of responses compared to 44% disagreement.

Figure 19: Extent of agreement with the North Road (Coreys Mill Lane - A602 Lytton Way) proposal

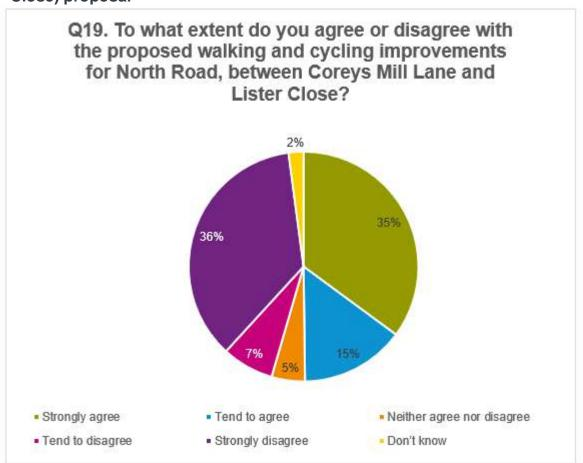


Base: all who responded (n: 191)

7.3.3. Respondents were subsequently asked (Question 19) about the extensions of the scheme to the north and the south. Again, they were asked to respond using a five-point scale ranging from 'strongly agree' through to 'strongly disagree' as well as a 'don't know' options.

7.3.4. Attitudes to the northern extension, between Coreys Mill Lane and Lister Close, can be seen in Figure 20. The polarisation of responses was similar to the results of Question 18, with very similar numbers choosing either 'strongly agree' or 'strongly disagree'. Again, when the results for tend to agree/disagree are also considered, there was a higher level of agreement with 50% (95 of 191) compared to 43% (83) disagreement.

Figure 20: Extent of agreement with the North Road (Coreys Mill Lane - Lister Close) proposal



Base: all who responded (n: 191)

- 7.3.5. Attitudes to the southern extension, between A602 Lytton Way gyratory and High Street, are shown in Figure 21 and the same polarisation of views is evident.
- 7.3.6. In this case, the same number of respondents stated that they agreed as those who disagreed with the proposal. In agreement, 70 individuals selected 'strongly agree' and 22 selected 'tend to agree', while 79 individuals selected 'strongly disagree' and 13 selected 'tend to disagree'. There were therefore 92 responses (48%) which either agreed or disagreed to some extent.
- 7.3.7. Please note that the percentages shown in Figure 21 do not reflect the values stated above. This is due to the way they are rounded.

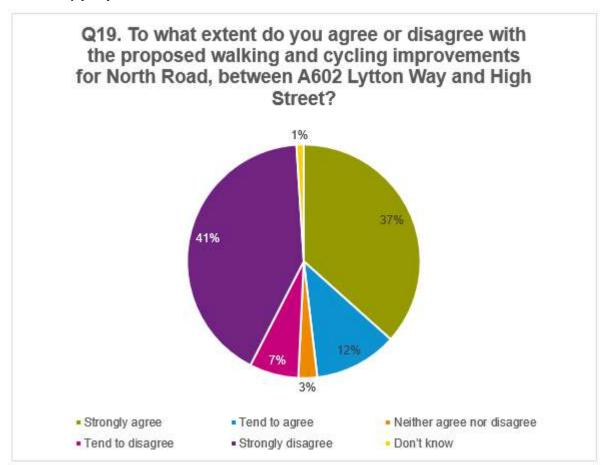


Figure 21: Extent of agreement with the North Road (A602 Lytton Way - High Street) proposal

Base: all who responded (n: 191)

- 7.3.8. Respondents were then asked about their attitudes to certain key features of the proposal which are integral to the design. Again, they were asked to respond using a five-point scale ranging from 'strongly agree' through to 'strongly disagree' as well as a 'don't know' options.
- 7.3.9. For the North Road proposals, respondents were asked for views on key features which were applicable to each proposal, as well as more specific features of either the central section between Coreys Mill Lane and A602 Lytton Way gyratory and the northern/southern extensions.
- 7.3.10. Figure 22 shows the results for respondents' attitudes to features across all parts of the North Road proposals. These included the new two-way cycle lane, and pedestrian improvements including crossings and better footways.
- 7.3.11. For the pedestrian improvements, the majority agreed with the feature to some extent, with 115 out of 188 participants (61%) selecting 'strongly agree' or 'tend to agree'. There was no absolute majority with regards to the new two-way cycle lane, where attitudes were once again divided. In agreement, 49% of respondents selected 'strongly agree' or 'tend to agree' and 46% disagreed.

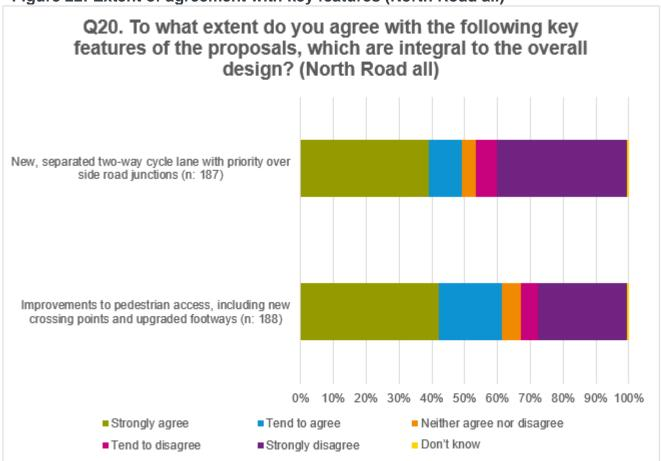


Figure 22: Extent of agreement with key features (North Road all)

- 7.3.12. Respondents were then asked for their opinions on key features for each of the three sections of the proposals for North Road. Figure 23 shows the results for Question 21, which referenced the central section between Coreys Mill Lane and A602 Lytton Way gyratory. There was no overall majority but of the 188 which answered the question, 88 of them (47%) disagreed with the proposed parking restrictions, double yellow line extension and the removal of parking spaces near Coreys Mill Lane. Eighty individuals (43%) stated they either 'strongly agree' or 'tend to agree' with the restrictions.
- 7.3.13. The results to Question 22 are shown in Figure 24, which asked for opinions on key features for the northern extension, between Coreys Mill Lane and Lister Close. This identified three key features: the relocation of the bus stop closer to Granby Road, the removal of parking spaces near Chancellors Road, and the conversion of the Chancellors Road Coreys Mill Lane mini roundabouts to signal controlled junctions.
- 7.3.14. Most individuals supported the relocation of the bus stop, with 37% (69 out of 187) choosing 'strongly agree' or 'tend to agree' and only 26% disagreeing. This feature received the highest volume of 'neither agree nor disagree' responses, with a third of individuals selecting it, suggesting fewer strong opinions on the feature.
- 7.3.15. The responses to the removal of parking spaces were almost evenly split, with 44% (83 out of 190) disagreeing with the feature and 43% (82 out of 190) agreeing with it. Twenty-three individuals selected 'neither agree nor disagree'.

7.3.16. The final feature, the junction redesign received the highest amount of disagreement with 91 out of 191 (48%) selecting 'strongly disagree' or 'tend to disagree'. Forty-five per cent (85 out of 191) agreed with the proposed design feature.

Figure 23: Extent of agreement with key features (North Road central)

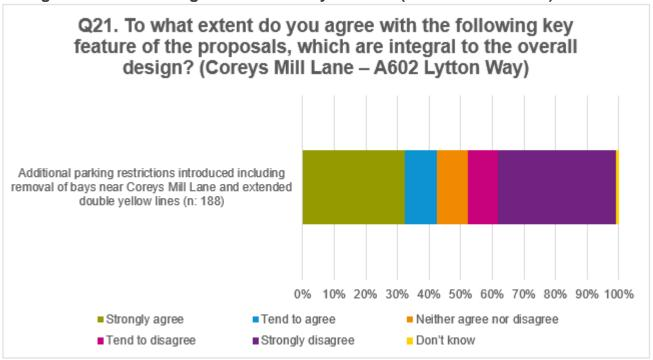
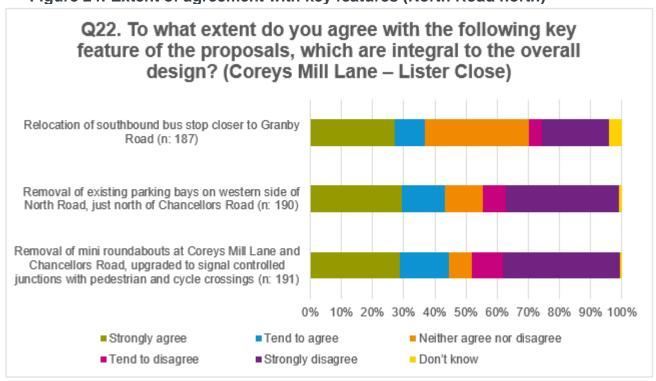
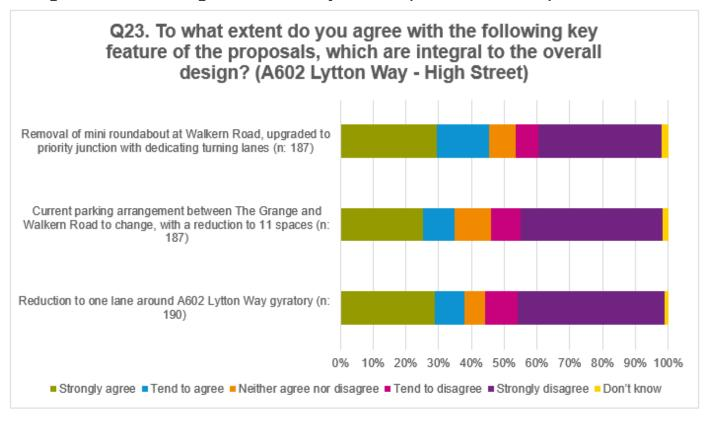


Figure 24: Extent of agreement with key features (North Road north)



- 7.3.17. Figure 25 shows the results for Question 23, which referenced the southern extension proposals, between A602 Lytton Way gyratory and High Street. Respondents were asked for their opinion on three key features of the design; the conversion of the Walkern Road roundabout to a priority junction, rearrangement of the parking between The Grange and Walkern Road, and the reduction of a lane around the gyratory.
- 7.3.18. In line with most of the responses to the features along North Road, the redesign of the Walkern Road roundabout received almost an even split between agreement and disagreement. Of the 187 respondents, 85 (45%) selected 'strongly agree' or 'tend to agree' and then 83 (44%) selected 'strongly disagree' or 'tend to disagree'. Fifteen individuals stated they neither agree nor disagree, and four said they don't know.
- 7.3.19. The two other features were less evenly split, with more respondents disagreeing with them. Of the 190 responses, 104 (55%) of them disagreed with the reduction to one lane around the gyratory, with 72 (38%) agreeing. For the rearrangement to the parking, 98 out for 187 responses (52%) stated they disagreed whilst 65 (35%) said they agreed.

Figure 25: Extent of agreement with key features (North Road south)



7.3.20. Of the 191 respondents via the online survey, 137 chose to answer Question 24, which was a free text answer asking participants if they had any further comments on the proposals. These were coded as per the code frame in Appendix 13. The most frequently recurring codes (top ten unique code descriptions, or where the description accounts for 3% or more of the total coded comments) for the North Road proposals have been included in Table 15 below.

- 7.3.21. The results show that the most frequently occurring code was that the scheme would increase congestion or worsen traffic flow along North Road, with 34 out the 510 total coded comments (7%). Comments in particular noted the impact of the reduction of a lane on the gyratory, with text coded to this description including 'it will cause traffic chaos reducing this currently major route to one lane' and 'by reducing it to one lane is absurd, the build-up of traffic would be horrific'. Responses which were also coded to this description mentioned the impact of the design at peak times outside of local schools, and the impact that the planned developments in the area will have on the already busy road.
- 7.3.22. The second most frequently coded comments were in opposition to the proposals, stating that the cycling facilities are not needed and/or that they will not be used and the impact the proposals would have on local communities and schools. These two descriptions both received 29 coded comments each, amounting to 6% of all coded comments.
- 7.3.23. The responses that were received in opposition based on the cycle lane not being needed were focused on the lack of cyclists along that route and that there is already a route located close to North Road. Comments that were coded to the description regarding the impact of the route on homes and schools, overwhelming were concerned about the removal of parking along the route. These comments are further supported by the fourth most frequently occurring code being opposition to parking restrictions, accounting for 5% of all coded comments (28 out of 510).

Table 15: Most frequently recurring codes for North Road

Code description	No. of coded	% of coded
Code description	comments	comments
Scheme would increase congestion/ worsen traffic flow	34	7%
Oppose - cycle lane not needed/ won't be used	29	6%
Impact on houses/people/schools	29	6%
Oppose parking restrictions	28	5%
General support	26	5%
Oppose lane reduction	24	5%
Scheme will decrease safety	23	5%
Existing issues with road users speeding/unsafe driving/parking	21	4%
Oppose - waste of money	19	4%
Further proposal - additional cycling improvements	18	4%
Oppose new crossings	15	3%
Existing facilities poor/ not maintained	14	3%

Code description	No. of coded comments	% of coded comments
Impact on air pollution	13	3%

### 7.4. Individual written responses

During the consultation period, Hertfordshire County Council received four written responses regarding the North Road proposals from individuals. They were received through the ATF inbox, and the key points are summarised below:

#### i. Item Number ATF003

- The respondent was concerned about the scheme and the negative impact it would have for residents in the area
- They specifically were concerned about the removal of parking, and how it
  would prevent access to the property, reduce the value of the property, and
  push traffic closer to the property which could have a negative impact on
  health

#### ii. Item Number ATF021

 The respondent was worried about access to Thomas Alleyne Academy, and how the scheme would make it impossible to park and collect children, especially those with special needs who have to be transported

#### iii. Item Number ATF026

- The respondent strongly objected to the proposals, stating it was waste of money and that the number of cyclists on the route is minimal
- They also wanted further information about how the proposal would affect parking outside their property

#### iv. Item Number ATF035

- The respondent supports measures to improve cycling, active travel and safer streets, and states that the proposals are beneficial to the area
- They specifically support particular elements, which included:
  - The extension of the proposals to Walkern Road, supporting school children who cycle to/from Thomas Alleyne Academy
  - The priority of cyclists and pedestrians over side turnings
- They provided further comments for consideration, which included:
  - The route extending to the new housing development and beyond to Graveley, connecting into existing popular routes
  - Entry and exit from the new housing development should encourage car traffic to head north and not overload North Road further
  - A continuation of the route towards the town centre and train station
  - Consideration of waiting times at cyclists' crossings, clear signage to other routes and entry/exit angles to the cycle lanes at both ends

• The respondent also had reservations regarding the crossing of the cycle route from the east of North Road, around Coreys Mill Lane, to the west and back again, stating the route should be direct

## 7.5. Organisational responses

7.5.1. In total, nine responses were received on behalf of an organisation regarding the North Road proposals. Seven of them completed the online survey and the analysis of their responses has been included in Section 7.3. Two of the organisations submitted their response via email and are summarised in Table 16 below.

Table 16 Organisational responses to North Road proposals

Table 16 Organisational responses to North Road proposals			
Name of	Primary themes of response		
Organisation	,		
	SBC stated their wholehearted support for the proposals along North Road, stating that cycling infrastructure has long been under-provided along this stretch		
Stevenage Borough Council	They noted the importance of the route, connecting important residential, health and retail destinations		
	They also mentioned the scheme would integrate well into other cycle infrastructure schemes being proposed		
	The Stevenage branch of Cycling UK supported the North Road proposals and provided further comments for consideration, including:		
Cycling UK Stevenage	<ul> <li>Raised concerns over the cycle route crossing over from the east side to the west near Coreys Mill Lane, stating their preferred option was to have an unbroken route</li> </ul>		
	<ul> <li>The need for additional signage and resurfacing work at the southern end to improve access from the new route to the rest of the network</li> </ul>		

#### **8 CENTRAL ST ALBANS**

#### 8.1. Scheme details

- 8.1.1. A series of improvements were proposed throughout St Albans, which would connect local schools, new housing developments with the town centre. It would help improve wider connections through the city, including joining up with existing routes as well as the National Cycle Network.
- 8.1.2. The improvements were split into four proposal sections; dedicated space for cyclists and changes to traffic flows to improve southbound access along Upper Marlborough Road and Marlborough Road; a junction redesign where London Road meets Keyfield Terrace with new cyclist and pedestrian crossings, new cycling route and crossings on Old London Road near Watson Walk; and safety improvements and onward links at Approach Road.
- 8.1.3. An example of what the proposal would look like is included in Figure 26 below.



Figure 26: Computer-generated image of the central St Albans proposals

### 8.2. Demographics

- 8.2.1. In total, 209 responses were received regarding the central St Albans proposals. Of these, 207 were received through the online survey, of which six were submitted on behalf of organisations. Three responses were received through email, two from individuals, and one joint response was submitted on behalf of 29 local residents. The St Albans proposals received the second highest number of responses across the eight proposals.
- 8.2.2. One individual who responded to the questions about the central St Albans proposals chose not to answer Question 37, which asked participants to indicate their age bracket. Of the 205 respondents who answered, 27% (56 respondents) were between the ages of 35 and 44 years. Almost two thirds of all the respondents (64%; 132 respondents) were aged between 35 and 64 years.
- 8.2.3. The fewest responses were received from the youngest age bracket, with 5 of 205 (2%) aged 18-24 years which is the same as across the other proposals.
- 8.2.4. The breakdown of the age of respondents can be seen in Figure 27 below.

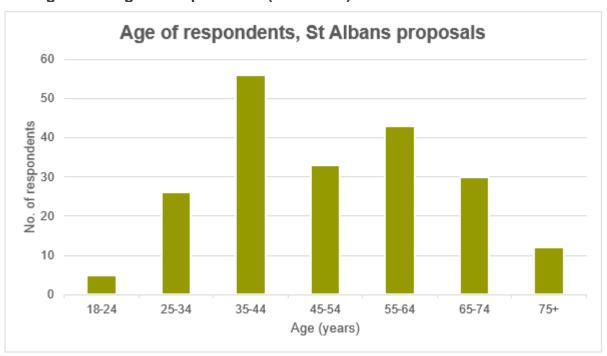


Figure 27: Age of respondents (St Albans)

Base: all who responded (n: 205)

8.2.5. Of the 206 individual responses received about the St Albans proposals, two individuals did not answer Question 39 which asked how they found out about the consultation. From those who did respond, the most effective method for communicating the consultation was through the postcards which were delivered to homes and businesses with 38% of respondents (77 out of 204) selecting that option.

- 8.2.6. The second most commonly selected answer was 'other', with 42 respondents (21%) stating that none of the options listed were how they heard. Of those 42 individuals, the most popular response was through a local paper, with 43% of respondents (18 out of 42) stating they heard through a local paper, namely the Herts Advertiser. A close second was the 33% (14 out of 42) who heard through the local MPs newsletter.
- 8.2.7. The third most effective mechanism for promoting the consultation was social media, with 25 out of 204 respondents (12%) selecting it. The complete results showing how those who responded to the St Albans proposals heard about the consultation can be found in Table 17.

Table 17: How respondents heard about the consultation (St Albans)

Source	No. of	% of
Cource	respondents	respondents
An email from Hertfordshire County Council	9	4%
Friend or relative (word of mouth)	31	15%
From a local business	1	0%
From a local community group	15	7%
From my Parish / Town / Borough / District Council	2	1%
Hertfordshire.gov.uk website	2	1%
Other	42	21%
Postcard delivered to my home/business	77	38%
Social media	25	12%

Note: percentages may not equal 100 due to rounding

- 8.2.8. Of the 206 responses received through the online survey, 184 provided their postcode in Question 38 to allow geographic analysis of the responses. Twenty-two either did not provide a postcode or were inputted in an incomplete format and therefore cannot be included.
- 8.2.9. Figure 28 below shows this analysis, highlighting both where the respondents are answering from, and what response they gave when asked about their thoughts on the proposals. The darker the shading, the more responses from individuals in that postcode. The pie charts indicate respondents' attitudes to the proposals with red and orange attributed to 'strongly disagree' and 'tend to disagree' respectively, and the dark and light green representing 'strongly agree' and 'tend to agree'.
- 8.2.10. As expected, the highest levels of respondents to the scheme were based around the proposal locations, specifically along the London Road corridor. There were a few outlier responses near Hertford and Rickmansworth, but the vast majority of responses were from in and around St Albans, with slightly more to the north and east of the proposals.

8.2.11. The attitudes towards the proposals were mixed across the postcodes and there was no strong pattern, but in general the more positive responses (strongly agree and tend to agree), shown in green shaded, are more prevalent the further away from the proposal locations. The full breakdown of the responses received in the survey are analysed in more detail in Section 8.3.

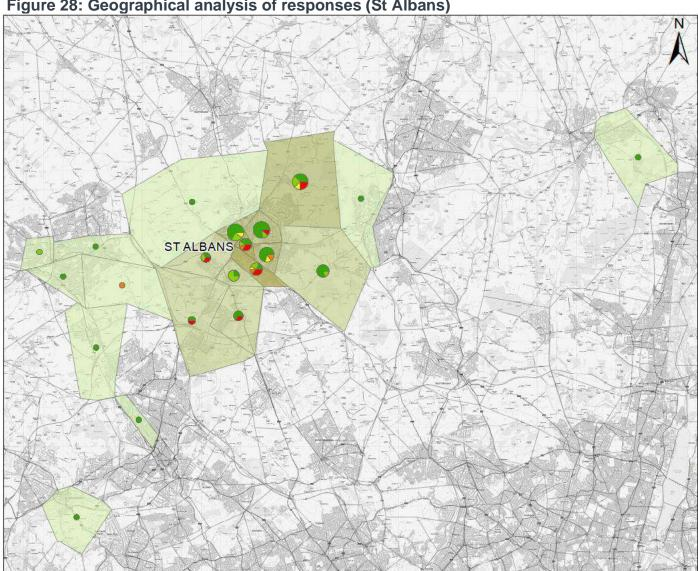
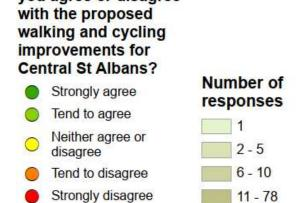


Figure 28: Geographical analysis of responses (St Albans)

# Key:

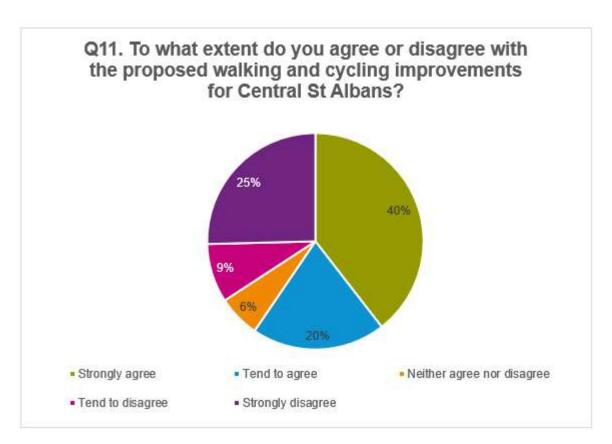


Q11. To what extent do you agree or disagree

#### 8.3. Survey results

- 8.3.1. Question 11 asked respondents to what extent they agree or disagree with the overall proposals for central St Albans. They were asked to respond using a five-point scale ranging from 'strongly agree' through to 'strongly disagree' as well as a 'don't know' options. One respondent chose not to answer this question.
- 8.3.2. Figure 29 shows that the majority of respondents agreed with the central St Albans proposals overall, with 122 out of 205 (60%) stating they 'strongly agree' and 'tend to agree'. Just over a third (70 out of 205) disagreed to some extent.

Figure 29: Extent of agreement with the central St Albans proposal

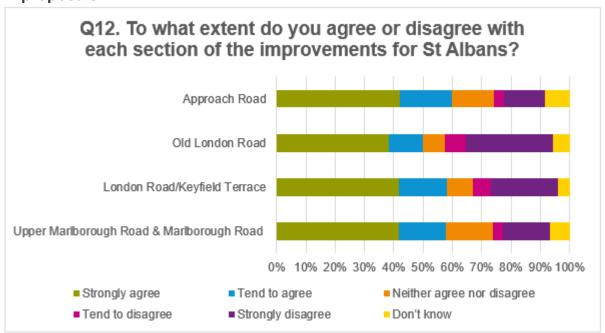


Base: all those who responded (n: 205)

8.3.3. Respondents were subsequently asked (Question 12) about each of the four sections of the proposal: Upper Marlborough Road & Marlborough Road; London Road/Keyfield Terrace; Old London Road; and Approach Road. Again, they were asked to respond using a five-point scale ranging from 'strongly agree' through to 'strongly disagree' as well as a 'don't know' options.

- 8.3.4. Attitudes to the four sections of the overall St Albans proposals can be seen in Figure 30. All of the sections received similar results, with the majority of respondents agreeing with the proposals. Both the Upper Marlborough Road & Marlborough Road and London Road/Keyfield Terrace sections received 58% agreement (120 out of 206). Approach Road was the most well supported, with 60% of respondents (123 out of 206) selecting 'strongly agree' or 'tend to agree' about the proposal section.
- 8.3.5. The least well supported section was Old London Road where half of respondents stated their agreement (103 out of 206), and 37% (76 out of 206) selected 'strongly disagree' and 'tend to disagree' with the section design.

Figure 30: Extent of agreement with the individual sections of St Albans proposals

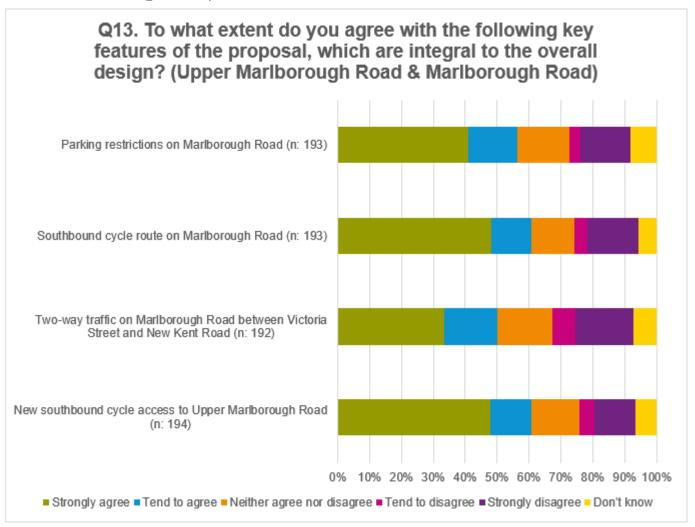


Base: all those who responded (n: 206)

- 8.3.6. Respondents were then asked about their attitudes to certain key features of the proposal which were integral to the designs. Again, they were asked to respond using a five-point scale ranging from 'strongly agree' through to 'strongly disagree' as well as a 'don't know' options.
- 8.3.7. For the central St Albans proposals, respondents were asked to complete the questions highlighting key features for each of the four sections. Figure 31 shows the results for respondents' attitudes to features on the Upper Marlborough Road & Marlborough Road section.
- 8.3.8. The two most popular features were the new southbound cycle access to Upper Marlborough Road and the southbound cycle route on Marlborough Road. These features both received 61% agreement (n: 118 out of 194; n: 117 out of 193, respectively).

- 8.3.9. The change of access on Marlborough Road between Victoria Street and New Kent Road to two-way for traffic received the most disagreement, with 47 out of 192 respondents (25%) selecting 'strongly disagree' or 'tend to disagree'.
- 8.3.10. Across each of the key features for the Upper Marlborough Road & Marlborough Road section, between 13-18% of respondents stated they 'don't know' their extent of agreement or disagreement with the design features, which is higher than other features across the different proposals.

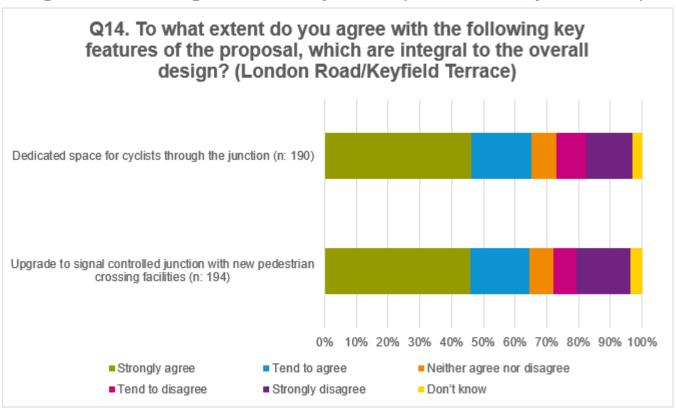
Figure 31: Extent of agreement with key features (Upper Marlborough Road & Marlborough Road)



- 8.3.11. Question 14 asked respondents their attitudes to the key features for the London Road/Keyfield Terrace section, and the results can be seen in Figure 32. This identified two key features: the upgrade to a signal-controlled junction with new pedestrian crossing facilities and dedicate space for cyclists through the junction.
- 8.3.12. The results were the same for the two, with both receiving 65% agreement and 34% disagreement. For the upgraded crossing 125 respondents selected 'strongly agree' or 'tend to agree' and for the space for cyclists, 124 out of 190 respondents selected them.

- 8.3.13. Figure 33 shows the results for respondents' attitudes to features on the Old London Road section. Three features were identified: a trial road closure at the Old London Road/Keyfield Terrace junction; a new two-way cycle lane; and the redesign of the Watson Walk roundabout to a raised table junction. The change at the Watson Walk junction received the highest levels of agreement, with 57% of respondents (114 out of 200) selecting 'strongly agree' or 'tend to disagree'. Only 27% disagreed with the design feature (54 out of 200).
- 8.3.14. The least well supported feature was the road closure trial for three weeks at the Old London Road/Keyfield Terrace junction, which would result in changing Old London Road to one-way traffic westbound only. More respondents did agree than disagree, but across the three features it received the highest proportion of disagreement with 29% of respondents (58 out of 198) selecting 'strongly disagree' or 'tend to disagree'.

Figure 32: Extent of agreement with key features (London Road/Keyfield Terrace)



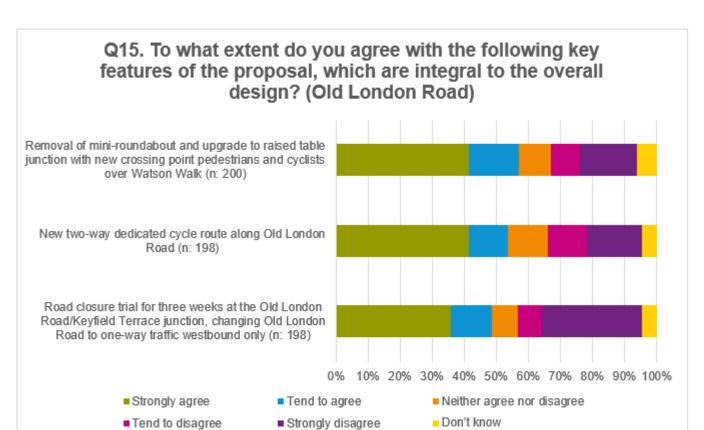


Figure 33: Extent of agreement with key features (Old London Road)

- 8.3.15. Question 16 asked respondents their attitudes to the key features for the Approach Road section, and the results can be seen in Figure 34. This identified three key features: a new raised table junction, a cycle cut-through and the removal of two parking spaces.
- 8.3.16. All three features received over 50% agreement from the respondents. The new cycle cut through between Approach Road and Old London Road was the most strongly supported, with 63% of responses (124 out of 196) selecting 'strongly agree' or 'tend to agree'. Only 17% (34 out of 196) disagreed with this design feature.
- 8.3.17. The new raised table junction received 56% agreement (110 out of 196) which was the lowest of the three key features. It also received the highest amount of disagreement, with 40 out of 196 respondents (20%) selecting 'strongly disagree' or 'tend to disagree'.

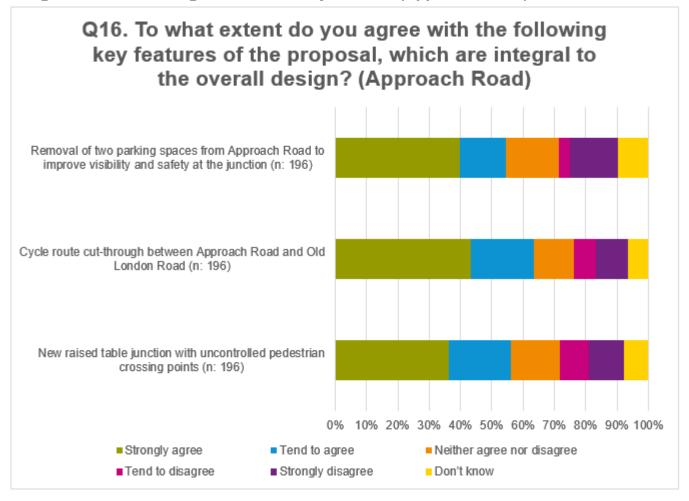


Figure 34: Extent of agreement with key features (Approach Road)

- 8.3.18. Of the 206 respondents who completed the online survey, 157 chose to answer Question 17, which was a free text answer asking participants if they had any further comments on the proposal. These were coded as per the code frame in Appendix 13. The most frequently recurring codes (top ten unique code descriptions, or where the description accounts for 3% or more of the total coded comments) for the central St Albans proposals have been included in Table 18 below.
- 8.3.19. The results show that the most frequently occurring code was the opposition to the changes in road access and/or use which received 56 coded comments out of 510, accounting for 11% of all coded comments. Feedback that was received and coded to this description was primarily in opposition to the road closure trial at the junction of Old London Road and Keyfield Terrace, raising concerns about access for residents, impact on surrounding traffic, and being cut off from local parking.
- 8.3.20. There were a number of comments made that were also coded to this description that opposed making Marlborough Road two-way to traffic, with examples coded including: 'making the road a two-way street along this section would have a very significant negative impact on the safety and wellbeing of pedestrians and the residents' and 'We have grave concerns about the proposal to lift one-way restrictions on the section of Marlborough Road...and strongly oppose this proposal'.

- 8.3.21. Forty-four comments (9%) were coded under the scheme would increase congestion and/or worsen traffic flow, making this description the second most frequently occurring code. As noted in Section 8.3.19, a number of comments were in relation to the road closure trial at the Old London Road/Keyfield Terrace junction, stating the alternative route would add to congestion on already busy roads.
- 8.3.22. The third most frequently occurring code is general support, which received 40 out of the total 510 coded comments (8%). Comments that were coded to this description included: 'a very good start for St Albans which currently has next to none cycling infrastructure in the town centre' and 'fully support these proposals and hope for their speedy implementation'. The general support comments tended to mention all or most of the scheme sections, stating their support for the proposal as a whole, whereas comparatively the oppositional comments appear to be in relation to specific features, such as the road closure trial or the change to two-way traffic on Marlborough Road.

Table 18: Most frequently recurring codes for St Albans

Code description	No. of coded	% of coded
ode description	comments	comments
Oppose changes in road access/use	56	11%
Scheme would increase congestion/ worsen traffic	44	9%
flow	44	970
General support	40	8%
Impact on houses	34	7%
Impact on air pollution	20	4%
Oppose parking reduction	20	4%
General Opposition	18	4%
Partial support - only support part of the proposal	15	3%
Existing issues with road users speeding /unsafe	15	3%
driving/parking		370
Scheme will decrease safety	14	3%
Further proposal - extend the route further	13	3%
Partial support - improvements needed elsewhere	10	2%

# 8.4. Individual written responses

8.4.1. During the consultation period, Hertfordshire County Council received two written responses from individuals regarding the central St Albans proposals. Both of these were received through our dedicated ATF inbox and the key points that emerged from the responses are summarised below:

- i. Item Number ATF007
- The respondent strongly objected to proposals for St Albans
- They stated that the plans are ill-thought out and the money should be spent on something worthwhile
  - ii. Item Number ATF025
- The respondent strongly opposes the plans due to two main reasons: parking and the two-way system on Marlborough Road.
- They state their disappointment with the impact on residential parking and that the removal would negatively impact access to their home, their business and the community support services provided
- They also are concerned about making Marlborough Road two-way for traffic, as they believe it would increase the amount of traffic on the road, make it less safe for pedestrians and increase pollution
- The respondent also provides a suggested alternative design along the western side of Marlborough Road with a lower speed limit
- 8.4.2. Also, during the consultation period, Hertfordshire County Council received one joint response on behalf of 29 homeowners and residents at Davis Court, a complex of retirement flats on Marlborough Road. The key themes are summarised below:
  - They express concern over the age of the residents and related health issues that may make the interaction between cyclists and pedestrians unsafe
  - They are also concerned about access for refuse collections into the complex
  - They note that by making Marlborough Road two-way, this will encourage more traffic, pollution and noise to the road
  - They object to the restrictions to parking, and how the proposal removes parking for residents on the road, impacts emergency access and delivery vehicles, as well as those using the church for services such as weddings and funerals
  - They state that the proposal will lead to more traffic on the road and result in tailbacks
  - They note that there are very few improvements for pedestrians when the footway and surfacing are in poor quality

# 8.5. Organisational responses

8.5.1. Six responses were received on behalf of an organisation regarding the central St Albans proposals. All of these were received through the online survey and analysis of their responses has been included in the Section 8.3.

# 9 STRATFORD WAY JUNCTION, WATFORD

#### 9.1. Scheme details

- 9.1.1. The junction of Stratford Way with Hempstead Road is just north of Watford town centre and sits at the southern end of the Cassiobury Estate. Hempstead Road is a busy main route in and out of the town connecting to the A41, severing east-west routes between the western part of Watford with Watford Junction station. The junction improvements and changes to Stratford Way would provide a safer cycle link between this area and Cassiobury Park and the business parks to the west.
- 9.1.2. The proposals include the introduction of new crossing facilities at the Hempstead Road/ Stratford Way/Stratford Road junction, providing dedicated space and timings for those walking and cycling to cross Hempstead Road. The scheme also includes the extension of shared-use paths on both sides of Hempstead Road, providing off-carriageway space for cyclists as well as pedestrians to bypass the busy junction.
- 9.1.3. An example of what the proposal would look like is included in Figure 35 below.



## 9.2. Demographics

- 9.2.1. In total, 134 responses were received regarding the Stratford Way junction proposal. Of these, 133 were received through the online survey with one other written response. Of the survey responses, five were submitted on behalf of an organisation.
- 9.2.2. One individual who responded to the questions on the Stratford Way junction proposal chose not to answer Question 37, which asked participants to indicate their age bracket. Of the 132 respondents who answered, 30% (40 respondents) were between the ages of 65-74.
- 9.2.3. The breakdown of the age of respondents can be seen in Figure 36.

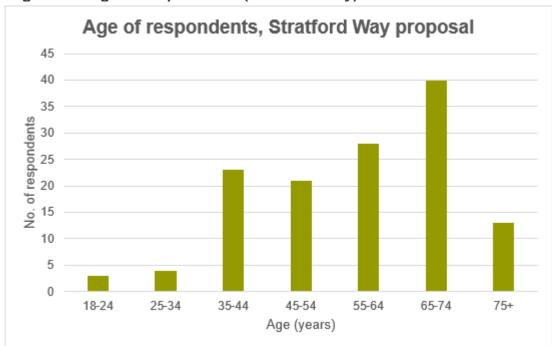


Figure 36: Age of respondents (Stratford Way)

Base: all who responded (n: 132)

- 9.2.4. The lowest number of responses (3), accounting for 2% of respondents, was the 18-24 age bracket.
- 9.2.5. All the respondents completed Question 39, which asked participants how they had found out about the consultation. The most popular method chosen was 'From my Parish/Town/Borough/District Council', with 34 of 133 responses (26%).
- 9.2.6. The second most popular method was through the postcards delivered to homes and businesses. One-fifth of respondents selected this option (26 of 133). This was followed by social media (21 responses: 16%). Watford Borough Council also shared the content through its own channels, which may well be reflected of the high number who found out through their local council.
- 9.2.7. The complete results showing how those who responded to the Stratford Way junction proposal found out about the consultation can be found in Table 19.

Table 19: How respondents heard about the consultation (Stratford Way)

Source	No. of	% of
	respondents	respondents
An email from Hertfordshire County Council	13	10%
Friend or relative (word of mouth)	7	5%
From a local community group	14	11%
From my Parish / Town / Borough / District Council	34	26%
Hertfordshire.gov.uk website	1	1%
Other	14	11%
Postcard delivered to my home/business	26	20%
Saw a banner	3	2%
Social media	21	16%

- 9.2.8. Of the 133 responses received through the online survey, 123 provided their postcode in Question 38 to allow geographic analysis of the responses. Ten either did not provide a postcode or were inputted in an incomplete format and therefore cannot be included.
- 9.2.9. Figure 37 below shows this analysis, highlighting both where the respondents are answering from, and what response they gave when asked about their thoughts on the proposals. The darker the shading, the more responses from individuals in that postcode. The pie charts indicate respondents' attitudes to the proposals with red and orange attributed to 'strongly disagree' and 'tend to disagree' respectively, and the dark and light green representing 'strongly agree' and 'tend to agree'.
- 9.2.10. The full breakdown of the responses received in the survey are analysed in more detail in Section 9.3.
- 9.2.11. As expected, the highest levels of respondents to the scheme were based around the proposal location. Question 38 only asked for the first five digits of the postcode, covering quite a large area, though it's evident that most respondents came from along the Hempstead Road corridor and around the Cassiobury Estate. There were a number of responses from further afield, mainly south and west of Watford, around Rickmansworth and Bushey, but also as far north as Hemel Hempstead and St Albans.
- 9.2.12. The colours on the pie charts indicate attitude and it is clear that those closest to the proposals do not agree, shown by the large amount of red shading (strongly disagree). When you look beyond the immediate vicinity of the proposal, there is a slight trend where disagreement with the design is more prevalent to the north and east of the proposal location, whereas to the south and west respondents appear to agree as shown by the green shading indicating they either 'strongly agree' or 'tend to agree'.

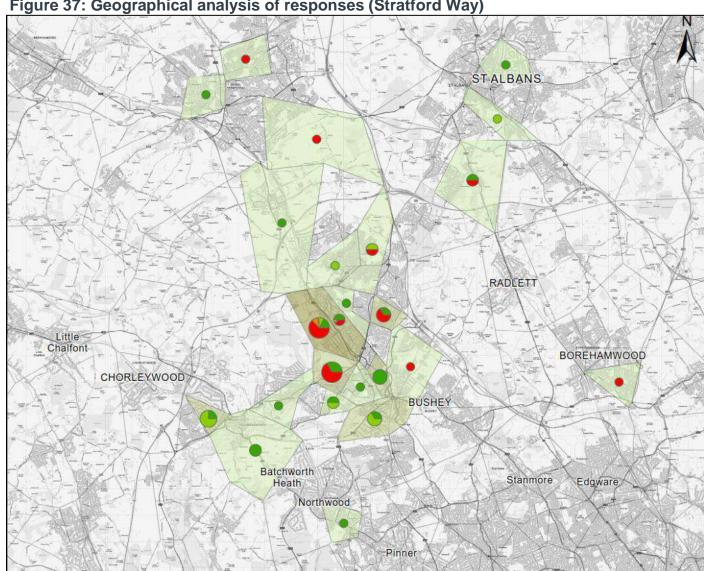
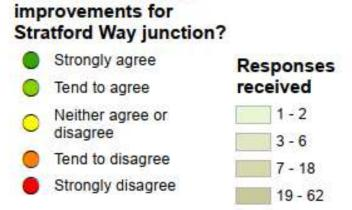


Figure 37: Geographical analysis of responses (Stratford Way)

Key:



Q25. To what extent do you agree of disagree

with the proposed walking and cycling

## 9.3. Survey results

- 9.3.1. Question 25 asked respondents to what extent they agree or disagree with the overall proposals for Stratford Way junction. They were asked to respond using a five-point scale ranging from 'strongly agree' through to 'strongly disagree' as well as a 'don't know' options.
- 9.3.2. Figure 38 shows that just more than half of the respondents disagreed with the Stratford Way junction proposal, with 68 out of 133 responses (51%) stating they either 'strongly disagree' or 'tend to disagree' with the design. This is the only proposal to receive a majority of disagreement from the respondents. Sixty-one respondents (46%) agreed to some extent.

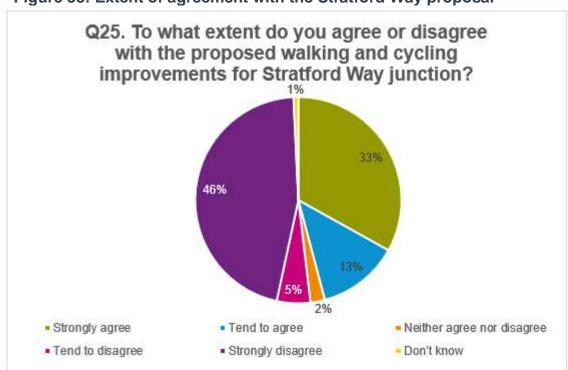
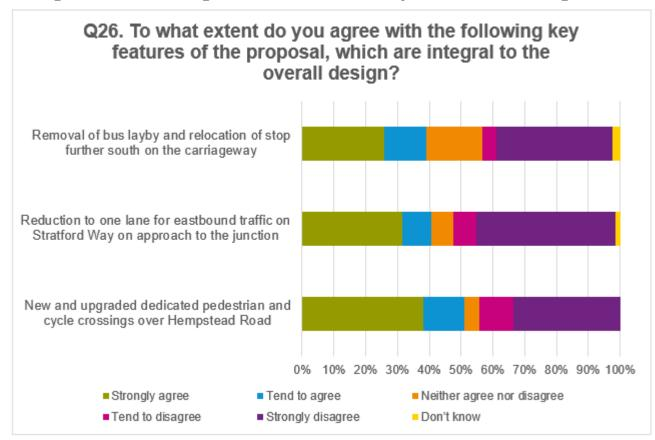


Figure 38: Extent of agreement with the Stratford Way proposal

- 9.3.3. Respondents were subsequently asked about their attitudes to certain key features of the proposal which are integral to the design in Question 26. Again, they were asked to respond using a five-point scale ranging from 'strongly agree' through to 'strongly disagree' as well as a 'don't know' options.
- 9.3.4. As shown in Figure 39, the question identified three key features of the design, including the new and upgraded pedestrian and cycle crossings over Hempstead Road, the reduction of traffic to one lane on Stratford Way, and the removal of the bus layby and relocation of the stop.

- 9.3.5. Of the 131 who provided their opinion on the new and upgraded pedestrian and cycle crossing, the majority agreed with the design feature to some extent, with 67 individuals (51%) selecting 'strongly agree' or 'tend to agree'. In contrast, of the 133 who provided an answer on the reduction to one lane on Stratford Way, 68 (51%) selected 'strongly disagree' or 'tend' to disagree'.
- 9.3.6. Views on the proposed removal of the bus lay-by were polarised with 39% of respondents in agreement to some extent (51 of 131) and 41% disagreeing to some extent (54 of 131). A relatively high proportion of respondents also did not have an opinion on the bus lay-by removal, with 18% (23 of 131) neither agreeing nor disagreeing.

Figure 39: Extent of agreement with different key features of the design



9.3.7. Of the 133 responses via the online survey, 103 answered Question 27, which was a free text answer asking participants if they had any further comments on the proposal. These were coded as per the code frame in Appendix 13. Table 20 shows the results of the most frequently mentioned coded comments.

- 9.3.8. The results show that the top two most frequently occurring codes for the Stratford Way proposal were related to congestion. The most frequently recurring code at 12% of all coded comments is that the proposal would increase congestion and negatively impact traffic flow around the junction (42 of 337 coded comments). The second most common code with 37 coded comments attributed (11%) was that there is an existing issue with traffic flow and congestion at the junction. Examples of comments coded to these descriptions included '...this would cause even more chaos to the traffic' and '...the proposals are likely to cause even more traffic congestion on an already busy road'.
- 9.3.9. There were a number of descriptions which opposed the scheme in the top ten most frequently occurring coded comments. The third most frequently occurring theme (20; 6%) was in opposition to the bus lay-by removal, followed by 19 (6%) in opposition to the lane reduction on Stratford Way and 16 (5%) stating the scheme is not required. Comments categorised in this way suggested that the junction is already adequate to cross and/or there are not enough cyclists to require the change.
- 9.3.10. In contrast, 14 coded comments (4%) were noted having generally supportive comments with examples including 'I am very much in favour of this scheme and it will make cycling to the station and elsewhere easier' and '...any proposals increasing safety for cyclists and pedestrians is what I consider to be a priority'.

Table 20 Most frequently recurring codes for Stratford Way

Code description	No. of coded comments	% of coded comments
Scheme would increase congestion/ worsen traffic flow	42	12%
Existing issues with traffic flow / congestion	37	11%
Oppose bus layby removal/stop relocation	20	6%
Oppose lane reduction	19	6%
Oppose - changes not needed/ won't be used	16	5%
General support	14	4%
Oppose - waste of money	12	4%
Scheme will decrease safety	12	4%
Impact on air pollution	11	3%
Existing issues with unsafe cycling	10	3%
Further proposal - additional junction improvements	10	3%
Further proposal - additional safety improvements	10	3%
General Opposition	9	3%
Existing issues with traffic light / crossing timings	9	3%

Code description	No. of coded comments	% of coded comments
Shared space for peds/cyclists is dangerous	9	3%
Further proposal- additional cycling improvements	9	3%

# 9.4. Individual written responses

- 9.4.1. One written response was received through the dedicated inbox regarding the Stratford Way junction proposal, and this is summarised below:
  - iii. Item Number ATF029
  - The respondent was supportive of the scheme and the investment in more walking and cycling facilities generally
  - They proposed that the width of the pavement should allow adequate space for cycle lanes to improve cycle access into the town
  - The respondent noted that additional measures, such as vegetation planting or bollards could be installed to improve safety

# 9.5. Organisational responses

9.5.1. Five responses were received on behalf of an organisation regarding the Stratford Way junction proposal. All of these were received through the online survey and analysis of their responses has been included in the Section 9.3.

# 10 WIGGENHALL ROAD, WATFORD

#### 10.1. Scheme details

- 10.1.1. Wiggenhall Road is a north-south A-road through West Watford, which acts as a link to the current National Cycle Network route 6/61 that runs between Watford and Rickmansworth. The proposed scheme would provide that missing link on the cycle route, provide safe cycling and walking access over the road, as well as connecting popular recreation grounds on either side of the road.
- 10.1.2. The proposal includes the removal of the existing temporary cycle lane and the creation of a new two-way shared use path between the existing toucan crossing and Blackwell Drive, along the western side of Wiggenhall Road. The footway on the eastern side would also be resurfaced and double yellow lines provided to prevent footway parking and ease traffic flow along the route.
- 10.1.3. An example of what the proposal would look like is included in Figure 40.

Figure 40: Computer-generated image of the Wiggenhall Road proposal



## 10.2. Demographics

- 10.2.1. In total, there were 68 responses regarding the Wiggenhall Road proposal, the fewest responses across all of the schemes. Hertfordshire County Council received 66 of the responses through the online survey, which included three on behalf of an organisation, and two other written responses.
- 10.2.2. All those who responded to the questions on the Wiggenhall Road proposal completed Question 37, asking for their age bracket. The most common age bracket was 45-54 years with 17 of the 66 respondents choosing it, amounting to 26%. The breakdown of the age of respondents can be seen in Figure 41.

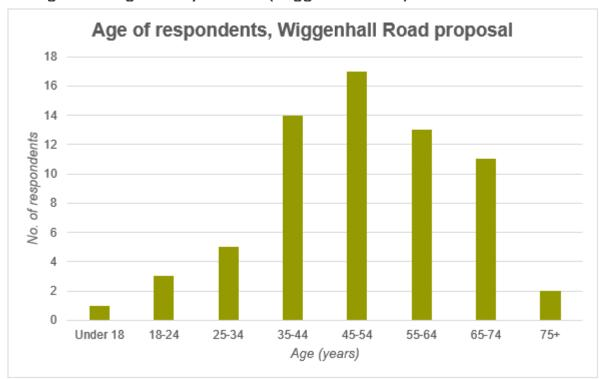


Figure 41: Age of respondents (Wiggenhall Road)

Base: all who provided a response (n: 66)

- 10.2.3. The lowest number of responses were noted at either end of the age brackets, with only one respondent stating they were under 18 and two over the age of 75 years, accounting for 5%. The spread of responses across the age brackets is very similar to the trend noted when reviewing all responses received, with the vast majority (83%) falling between the ages of 35 and 74.
- 10.2.4. The most effective means of communicating the consultation for those who answered the questions on Wiggenhall Road was through social media, with more than a quarter of respondents stating that was how they heard about the process.

- 10.2.5. The second most popular answer for Question 39 by those that responded to the Wiggenhall Road proposal was 'other'. Fourteen responses chose 'other' as the way in which the found out about the consultation, amounting to 21%. Of those 14 responses, the highest proportion (6; 43%) stated that they found out through a local paper, such as the Watford Observer or Herts Advertiser.
- 10.2.6. Contrary to the overall responses, only 3% of respondents found out through the postcard. This may well be reflective of both the volume sent, which was lower than the other proposals, and the profile of residences in the area, with lots of commercial and industrial units.
- 10.2.7. The complete results showing how those who responded to the Wiggenhall Road proposal found out about the consultation can be found in Table 21.

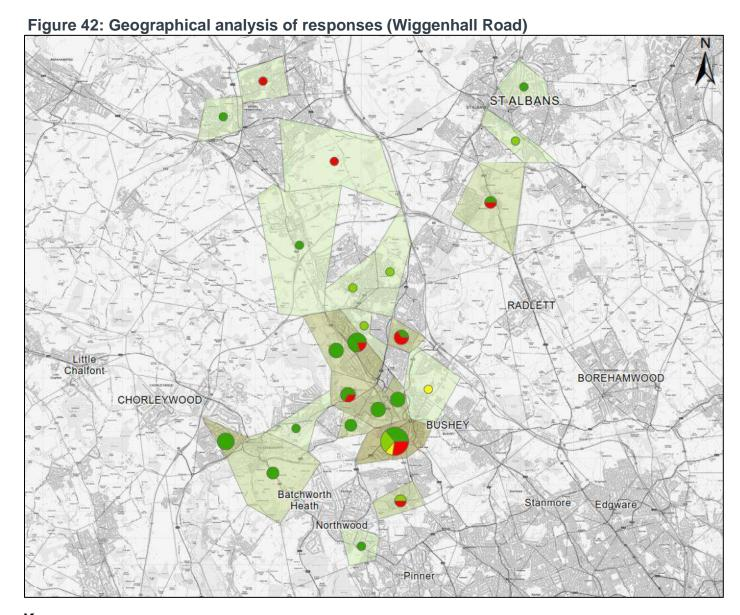
Table 21: How respondents heard about the consultation (Wiggenhall Road responses)

Source	No. of	% of
Cource	respondents	respondents
An email from Hertfordshire County Council	9	14%
Friend or relative (word of mouth)	5	8%
From a local community group	10	15%
From my Parish / Town / Borough / District Council	3	5%
Hertfordshire.gov.uk website	2	3%
Other	14	21%
Postcard delivered to my home/business	2	3%
Saw a banner	4	6%
Social media	17	26%

Note: percentages may not equal 100 due to rounding

- 10.2.1. Of the 66 respondents who submitted an online survey, 58 provided their postcode to allow geographic analysis of the responses. Eight either did not respond or the postcodes were inputted in an incomplete format and therefore cannot be included.
- 10.2.2. Figure 42 below shows this analysis, highlighting both where the respondents are answering from, and what response they gave on the survey when asked about their attitude on the proposals area. As expected, the highest levels of respondents to the Wiggenhall Road scheme were based around the proposal location, as shown by the darker shading. There were also a higher number of respondents north of the scheme, towards Watford town centre and the Cassiobury Estate. This may well be reflective of the previous schemes proposed for across Watford that were not brought forward to this consultation.

- 10.2.3. The colours on the pie charts indicate attitude towards the proposal, with red and orange attributed to 'strongly disagree' and 'tend to disagree' respectively, and the dark and light green showing more positive attitudes, representing 'strongly agree' and 'tend to agree'. The full breakdown of the responses received in the survey are analysed in more detail in Section 10.3.
- 10.2.4. The results for the Wiggenhall Road proposal show quite polarised views, with people either 'strongly agreeing' or 'strongly disagreeing' with the designs. However, it is clear from initial review that the majority of responses are positive towards the proposed shared use path, shown by the green shading on the pie charts.



Key:



Q28. To what extent do

#### 10.3. Survey results

- 10.3.1. Question 28 asked respondents to what extent they agree or disagree with the overall proposals for Wiggenhall Road. They were asked to respond using a five-point scale ranging from 'strongly agree' through to 'strongly disagree', as well as a 'don't know' option.
- Figure 43 shows that more than three guarters of the respondents (50 of 66) agreed 10.3.2. to some extent with the Wiggenhall Road proposals. None of the respondents selected 'tend to disagree' but 12 individuals said they 'strongly disagree' with the proposal, further indicating polarised views on the scheme.

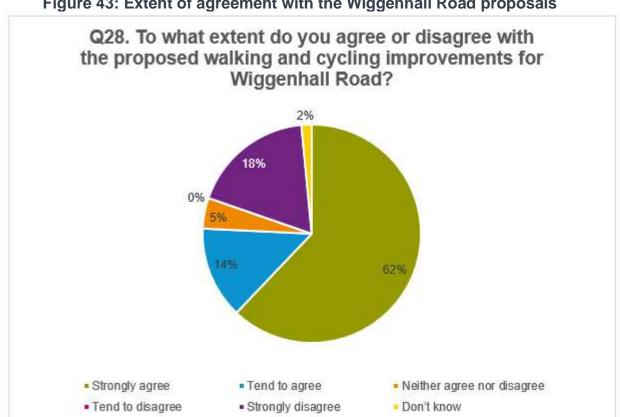


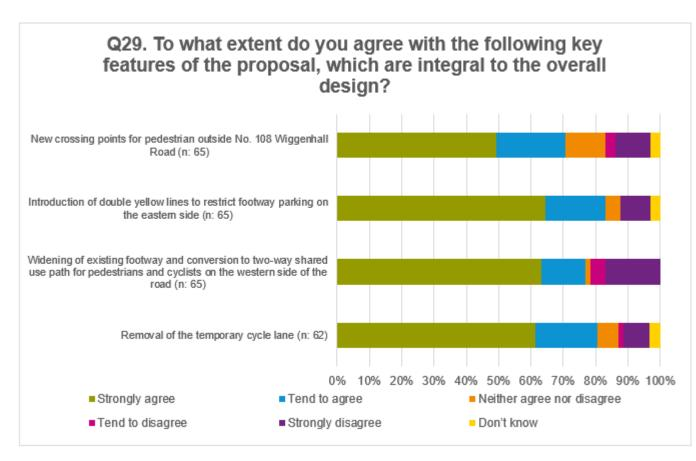
Figure 43: Extent of agreement with the Wiggenhall Road proposals

Base: all who provided a response (n: 66)

- Respondents were subsequently asked about their attitudes to certain key features 10.3.3. of the proposal which are integral to the design (Question 29).
- 10.3.4. As shown in Figure 44, the question identified four key features of the design, including the removal of the temporary cycle lane, the widening and resurfacing of the footpath, the introduction of yellow lines, and a new pedestrian crossing point. For each of these features, the majority of respondents agreed to some extent with the proposals.
- The most strongly supported feature was the introduction of double yellow lines to 10.3.5. restrict footway parking on the eastern side of the road and assist traffic flow, to which 83% of respondents (54 of 65) stated they 'strongly agree' or 'tend to agree'.

10.3.6. Although the majority (77%) did agree with the widening of the footway and conversion to a shared-use path on the western side, this feature received the most negative feedback compared to the other key features. Of the 65 respondents to this feature, 14 (22%) selected 'tend to disagree' or 'strongly disagree'.

Figure 44: Extent of agreement with different key features of the design



- 10.3.7. Of the 66 respondents who completed the online survey, 41 chose to answer Question 30, which was a free text answer asking participants if they had any further comments on the proposal. These were coded as per the code frame in Appendix 13. Table 22 below shows the results of the most frequently mentioned coded comments for the Wiggenhall Road proposal.
- 10.3.8. The most commonly occurring code was in support of the Wiggenhall Road proposals with 14 out of 76 coded comments (18%). Example comments coded to that theme including '...anything to improve cycling is essential' and '...this is a good proposal that removes a gap in a Sustrans route'. The second most frequently occurring codes were design focused, with 5 of 76 coded comments (7%) received for both 'remove barriers/street furniture blocking routes' and 'further proposal widen/separate cyclists and pedestrians on the existing crossing'.

- 10.3.9. In regard to the removal of barriers, a number of respondents noted that there is a lot of street furniture (e.g. signage, bollards and barriers) around the crossing area which impede the desire lines for cyclists. In order to make using the shared path and crossing point easier and safer for all, it was suggested that any unnecessary barriers should be removed.
- 10.3.10. As for the theme to widen/separate cyclists and pedestrians on the crossing, comments stated how the existing toucan crossing could potentially be widened to accommodate higher volumes of users or if cyclists and pedestrians could be separated, for instance with a white line, to improve safety and accessibility over the crossing point. This proposal would provide the missing link on a popular cycle route between Watford and Rickmansworth so respondents commented that improving the crossing could improve safety for all using the scheme.
- 10.3.11. On a similar trend, a number of coded comments were received discussing the safety of a shared used path. Three coded comments were counted stating that they oppose the scheme as they do not agree with shared space, and another three were counted suggesting that shared spaces for cyclists and pedestrians are dangerous. This may be reflective of the 22% of respondents to Question 29 who stated they strongly disagree with widening and conversion to a shared use path.

Table 22: Most frequently recurring codes for Wiggenhall Road

Code description	No. of coded comments	% of coded comments
General support	14	18%
Remove barriers / street furniture blocking cycle routes/desire lines	5	7%
Further proposal - Widen / separate cyclists and peds on existing crossing	5	7%
Support parking restriction	4	5%
Suggestion of other improvement outside of scope	4	5%
Oppose - don't support shared space for cyclist/pedestrians	3	4%
Existing facilities poor/ not maintained	3	4%
Shared spaces between cycles and pedestrians are dangerous	3	4%
No comments	3	4%
Oppose - waste of money	2	3%
Oppose - cycle lane not needed/ won't be used	2	3%

Code description	No. of coded comments	% of coded comments
Existing issues with junctions	2	3%
Scheme will improve safety	2	3%
Further proposal - separate cyclists and pedestrians	2	3%
Scheme would increase congestion traffic flow	2	3%
Oppose uncontrolled crossing	2	3%
Emergency vehicle access	2	3%
Comments unrelated to scheme	2	3%
Further information required	2	3%

# 10.4. Individual written responses

- 10.4.1. Two other written responses were received via email during the consultation period regarding the Wiggenhall Road proposals, and these are summarised below:
  - i. Item Number ATF001
  - Opposed the temporary cycle lane currently in place on Wiggenhall Road, stating it is dangerous to both cyclists and pedestrians and it should be removed
  - Respondent also questioned the need for the temporary cycle lane as so few cyclists seem to use it
  - The respondent did not pass comment on the proposed shared use path
    - ii. Item Number ATF018
  - Opposed the temporary cycle lane currently in place on Wiggenhall Road and making it permanent, stating that it is unnecessary
  - Respondent indicated that the temporary cycle lane was rarely used, and impeded traffic flow caused congestion, resulting in pollution and poor air quality in the area
  - The respondent did not comment on the proposed shared use path

# 10.5. Organisational responses

10.5.1. Three responses were received on behalf of an organisation regarding the Wiggenhall Road proposals. All of these were received through the online survey and analysis of their responses has been included in the Section 10.3.

# 11 BRIDGE ROAD, WELWYN GARDEN CITY

#### 11.1. Scheme details

- 11.1.1. Bridge Road is an east-west main road that connects Welwyn Garden City and the largely commercial units around Peartree. The proposed scheme could provide a cycling facility linking the town centre with the existing cycle network along Broadwater Road and Bessemer Road which provides onward connections to National Cycle Network Route 12.
- 11.1.2. The scheme design proposed the removal of the temporary one-way cycle lanes on both sides of Bridge Road, to be replaced with a new two-way protected cycle lane on southern side of the road. This would connect into the existing shared provision on Broadwater Road to the east and to the improvements in Stonehills completed in December 2021. It would include a new segregated crossing for pedestrians and cyclists over Osborn Way and see improvements made to existing bus stops on the bridge.
- 11.1.3. An example of what the proposal would look like is included in Figure 45.





## 11.2. Demographics

- 11.2.1. In total, Hertfordshire County Council received 98 responses regarding the Bridge Road proposal, of those 93 were completed via the online survey and five written were received through our dedicated email address. Only two of the 98 responses were on behalf of an organisation, one received via email and one through the survey.
- 11.2.2. Three individuals who responded to the Bridge Road proposal questions chose not to state their age bracket in Question 37. The most common age bracket was 45-54 years, with 26 of 90 respondents choosing it, amounting to 29%. Second highest was ages 35-44 at 25% (n: 22 out of 90).
- 11.2.3. The range of ages follow the same trend as seen across the other proposals, with the fewest responses from the youngest and oldest age brackets, and the majority (70%) of respondents being between 35 and 64 years old.
- 11.2.4. The breakdown of the age of respondents can be seen in Figure 46.

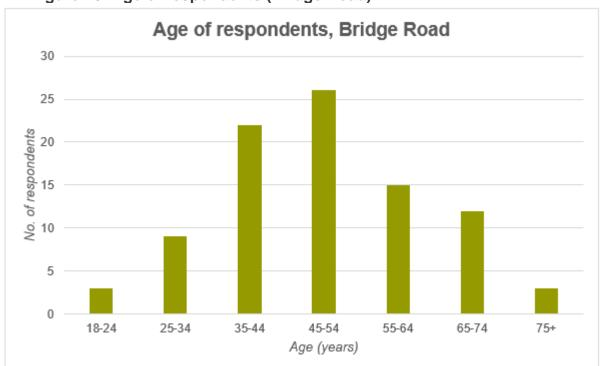


Figure 46: Age of respondents (Bridge Road)

Base: all who provided a response (n: 90)

11.2.5. As with a number of the other proposals, the most effective means of communicating the consultation for those who answered the questions on Bridge Road was through social media. Of the 92 respondents who answered, 34 (37%) stated they found out through one of the council's social media channels. The content was also shared on the Welwyn Hatfield Borough Council channels which may have boosted the impact of the posts.

- 11.2.6. The second most popular answer was 'postcard delivered to my home/business', accounting for 20% of responses (18 of 92). Eleven respondents chose 'other' (12%) when asked to state how they found out about the consultation. A variety of answers were provided when asked to expand, but more than half of them stated that they found out through a local paper, for instance the WelHat Times.
- 11.2.7. A full list of the sources by which individuals responding to the Bridge Road proposals found out about the consultation can be found in Table 23.

Table 23: How respondents heard about the consultation (Bridge Road responses)

Source	No. of	% of
Source	respondents	respondents
An email from Hertfordshire County Council	6	7%
Friend or relative (word of mouth)	9	10%
From a local business	1	1%
From a local community group	4	4%
Hertfordshire.gov.uk website	4	4%
Other	11	12%
Postcard delivered to my home/business	18	20%
Saw a banner	5	5%
Social media	34	37%

- 11.2.8. Of the 93 responses, 81 provided their postcode to allow geographic analysis of the responses. Twelve either did not provide a postcode or provided the postcode in a format which cannot be included.
- 11.2.9. Figure 47 shows this analysis, highlighting both where the respondents are answering from, and what response they gave when asked about their thoughts on the proposals. The darker the shading, the more responses from individuals in that postcode. The pie charts indicate respondents' attitudes to the proposals with red and orange attributed to 'strongly disagree' and 'tend to disagree' respectively, and the dark and light green representing 'strongly agree' and 'tend to agree'.
- 11.2.10. The full breakdown of the responses received in the survey are analysed in more detail in Section 11.3.
- 11.2.11. As expected, the highest levels of respondents to the scheme were based around the proposal location in Welwyn Garden City, as shown by the darker shading. Negative attitudes are also more prevalent, clustered closest to the scheme, which can be expected as they are likely to be the most impacted by the proposal.

11.2.12. There was a large range of postcodes of the respondents to the Bridge Road scheme, with more than 15 respondents having unique postcode areas. These singular responses are also more frequently providing 'strongly agree' and 'tend to agree' replies, where attitudes towards the scheme appear to be more positive the further away from the scheme, mirroring the negative replies.

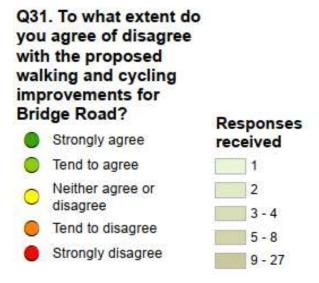
Duristable Lutin

SIAbans

Hemel
Hemel
Hemiostrad

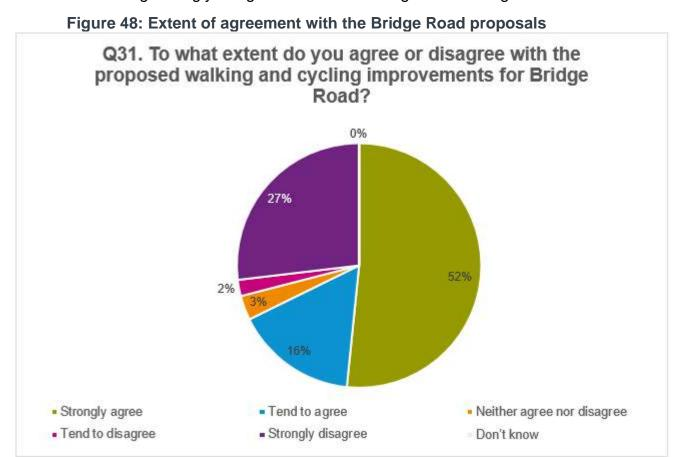
Figure 47: Geographical analysis of responses (Bridge Road)

Key:



## 11.3. Survey results

- 11.3.1. Question 31 asked respondents to what extent they agree or disagree with the overall proposals for Bridge Road. They were asked to respond using a five-point scale ranging from 'strongly agree' through to 'strongly disagree' as well as a 'don't know' options.
- 11.3.2. Figure 48 shows that more than two thirds of the respondents agrees with the Bridge Road proposals to some extent, with 63 out of 93 responses stating they either 'strongly agree' or 'agree' with the proposals. Almost 30% did not agree with the proposals, with 27 selecting 'strongly disagree' and two selecting 'tend to disagree'.

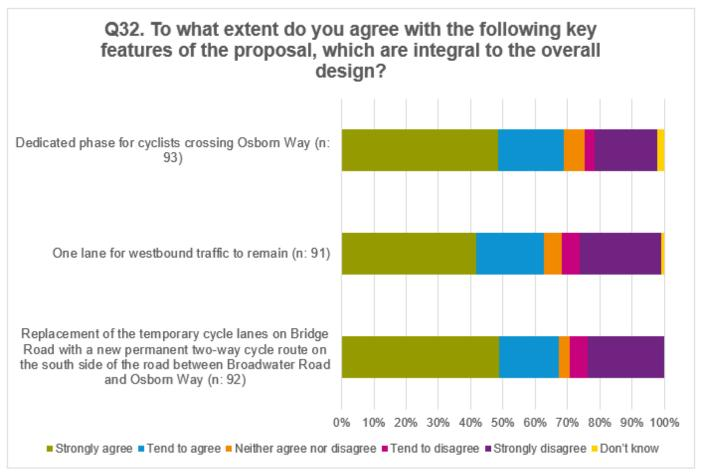


Base: all who provided a response (n: 93)

- 11.3.3. Respondents were subsequently asked about their attitudes to certain key features of the proposal which are integral to the design (Question 32).
- 11.3.4. As shown in Figure 49 the question identified three features of the design, including the replacement of temporary cycle lane with a new two-way cycle lane, one lane for westbound traffic remaining and a dedicated phase for cyclists crossing. All of the three features were supported, with each receiving more than 60% agreement to some extent.

11.3.5. Almost a third of respondents (28 of 91; 31%) disagreed to some extent with the retention of one lane for westbound traffic.

Figure 49: Extent of agreement with different key features of the design



11.3.6. Of the 93 respondents who completed the online survey, 67 opted to answer Question 33, which was a free text answer asking participants if they had any further comments on the proposal. These were coded as per the code frame in Appendix 13. Table 24 below shows the results of the most frequently mentioned coded comments for the Bridge Road proposal.

Table 24: Most frequently recurring codes for Bridge Road

Code description	No. of coded	% of coded
Code description	comments	comments
General support	25	13%
Further proposal - extend route further / better	16	8%
connections	10	070
Oppose - cycle lane not needed/ won't be used	15	8%
Existing issues with traffic flow / congestion	10	5%
Oppose - waste of money	9	5%
Further proposal- additional cycling improvements	9	5%
Oppose the reduction traffic lanes (westbound/rdbt)	9	5%
Further proposal - shared space for peds/cyclists	8	4%
Scheme will improve safety	6	3%
Scheme would increase congestion/traffic flow	6	3%
Impact on air pollution	5	3%
Scheme is dangerous for those joining/leaving the	5	3%
route		0 /0
Further information required	5	3%

- 11.3.7. The most commonly recurring code was general support for the Bridge Road (13%). The second most frequently recurring code was a proposal to extend the route further/better connections, to which 16 (8%) coded comments were attributed.
- 11.3.8. Comments that were coded to this theme mentioned if the route was long enough to encourage more cycling, how this would form part of the total journey made around the town centre, and in particular, how the lanes should continue west towards The Campus. Other comments coded to this theme queried how the route would connect into the provision at Broadwater Road and how cyclists were to join/leave the lanes by the roundabout at Waitrose. There was another specific theme that discussed this issue, stating that the 'scheme is dangerous for those joining/leaving the route', which received five coded comments amounting to 3% of total coded comments.

11.3.9. Ten coded comments were also attributed to an existing issue about traffic flow, stating that the reduction to one lane for traffic in each direction because of the temporary cycle lanes has resulted in congestion on Bridge Road. Example comments coded to this description are 'The reduction in lanes...to facilitate the space for this cycle Lane, is appalling - creating congestion almost the whole day long' and '...the reduction to one lane of traffic causes queues and pollution'. Although the proposal includes the re-opening of the eastbound lane to traffic, retaining the westbound lane closure is opposed (9 coded comments; 5%) and some comments stated that this would increase congestion/traffic (6 coded comments; 3%) and have an impact on air quality (5 coded comments; 3%).

# 11.4. Individual written responses

- 11.4.1. Four written responses were received from individuals through the dedicated email during the consultation period regarding the Bridge Road proposals, and these are summarised below:
  - Item Number ATF020
  - The respondent strongly opposed the cycle provision, stating that it has resulted in increased traffic emissions, noise pollution, congestion and journey times
  - They further pointed out that the temporary provision is rarely used by cyclists, and negatively impacts motorised road users by taking road space
  - The respondent stated the scheme is unjustified and a waste of taxpayers' money
    - ii. Item Number ATF028
  - The respondent stated their strong support for the proposal on Bridge Road
    - iii. Item Number ATF037
  - The respondent noted that before the temporary cycle lanes were in place, there
    was an issue with speeding on Bridge Road that made using the route on foot
    feels dangerous
  - The respondent proposed that if the cycle provision is removed, further traffic calming would be required to ensure the route is safe for pedestrians
    - iv. Item Number ATF038
  - The respondent noted that the signage and road markings around the junction at the eastern end of the cycle lane need improving
  - The respondent stated that the reduction to one lane has had a negative impact on drivers trying to join Bridge Road and head into town

# 11.5. Organisational responses

Two responses were received on behalf of an organisation regarding the Bridge 11.5.1. Road proposals. One of these was received through the online survey and analysis of that responses has been included in the Section 11.3. One response was received through email, which included comments on both of the schemes in Welwyn Garden City. The key points about the Bridge Road scheme have summarised in Table 25:

Table 25: Organisational responses to Bridge Road proposals	
Name of Organisation	Primary themes of response
WelHat Cycling	<ul> <li>The group proposed that the crossing over Osborn Way should be west of the pedestrian crossing and pedestrians and cyclists should cross at the same time</li> <li>They noted that joining/leaving the route at the western end is difficult and unsafe, and the route should continue across the junction to The Campus to reflect demand for cross-town journeys</li> <li>A floating bus stop design was proposed</li> <li>At the eastern end of the route, they proposed eastbound cyclists should join the shared use path earlier for safety</li> <li>The group proposed a redesign of the Broadwater Road junction due to perceptions that the current layout is unsafe for cyclists and misused by cars</li> </ul>

# 12 DIGSWELL PARK ROAD, WELWYN GARDEN CITY

#### 12.1. Scheme details

- 12.1.1. Digswell Park Road represents a key link between the northern part of Welwyn Garden City and Digswell village and Welwyn North. As well as providing a direct route between residential areas and local schools, including St John's Primary and Monk's Walk Secondary, it also forms part of the Centenary Walk around Welwyn Garden launched in 2020. The road was often used as a rat-run, with vehicles travelling at high speeds.
- 12.1.2. The proposed scheme would see the temporary closure by the Digswell Viaduct made permanent, preventing through traffic and creating a quitter route for pedestrians and cyclists. There would also be a new crossing and traffic calming measures installed on Hertford Road and an improved crossing on Bessemer Road to aid cycle and pedestrian access to the route.
- 12.1.3. An example of what the proposal would look like is included in Figure 50.

Figure 50: Computer-generated image of the Digswell Park Road proposal



## 12.2. Demographics

- 12.2.1. In total, Hertfordshire County Council received 103 responses regarding the Digswell Park Road proposals. Of these, 101 were completed via the online survey, while two written responses were received through our dedicated email address. Three of the 103 responses were on behalf of an organisation, one received via email and two through the survey.
- 12.2.2. Of the 101 responses, two individuals chose not to state their age bracket in Question 37. The most common age bracket was 45-54 years, with 30 of 99 respondents choosing it, equating to 30% of the total. The difference between the most popular and the second is larger than in some of the other proposals, with a >10 percentage point difference between the number of respondents aged 45-54 and those aged 55-64 (19 of 99).
- 12.2.3. The range of ages follow the same trend as seen across the other proposals, with the fewest responses from the youngest and oldest age brackets, and the majority (82%) of respondents stating their age as between 35 and 64 years.
- 12.2.4. The breakdown of the age of respondents can be seen in Figure 51.

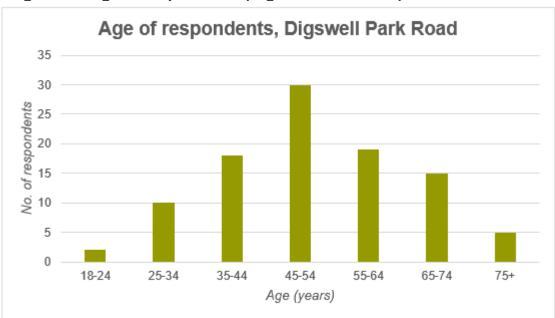


Figure 51: Age of respondents (Digswell Park Road)

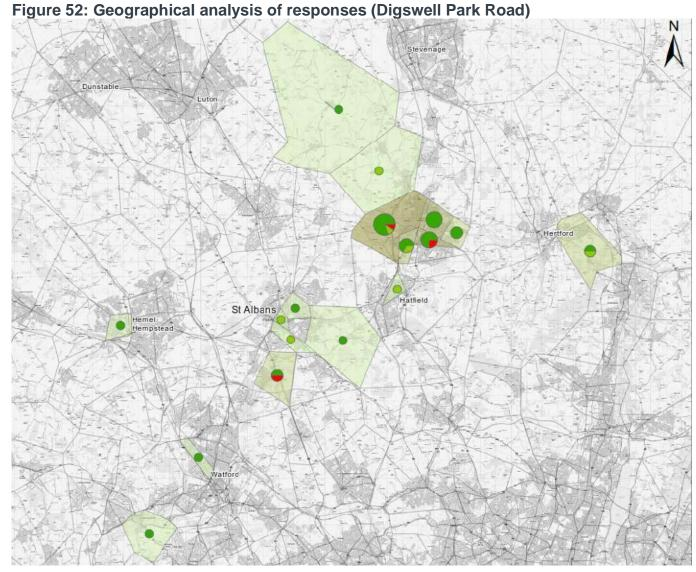
12.2.5. Of the 101 who answered the questions on Digswell Park Road through the survey, one chose to not answer Question 39 when asked the primary method of how they found out about the consultation. The trend across the sources is representative of the results achieved from all respondents across the proposals, with the postcard delivered to homes or businesses accounting for 30% and social media accounting for 22%.

- 12.2.6. The third highest method for finding out about the consultation at 17% of responses was by seeing a banner. A large banner was erected on the side of Digswell Park Road which included a copy of the computer-generated image seen in Figure 50, a QR code enabling direct access to the engagement materials and the URL for the website.
- 12.2.7. A full list of the sources by which individuals responding to the Bridge Road proposals found out about the consultation can be found in Table 26.

Table 26: How respondents heard about the consultation (Digswell Park Road)

Source	No. of	% of
Cource	respondents	respondents
An email from Hertfordshire County Council	7	7%
Friend or relative (word of mouth)	7	7%
From a local business	1	1%
From a local community group	4	4%
Hertfordshire.gov.uk website	3	3%
Other	9	9%
Postcard delivered to my home/business	30	30%
Saw a banner	17	17%
Social media	22	22%

- 12.2.1. Of the 101 respondents who completed the online survey to the Bridge Road proposals, 91 provided their postcode to allow geographic analysis of the responses.
- 12.2.2. Figure 52 below shows this analysis, highlighting both where the respondents are answering from, and what response they gave when asked about their thoughts on the proposals. The darker the shading, the more responses from individuals in that postcode. The pie charts indicate respondents' attitudes to the proposals with red and orange attributed to 'strongly disagree' and 'tend to disagree' respectively, and the dark and light green representing 'strongly agree' and 'tend to agree'.
- 12.2.3. As expected, the highest number of respondents were situated closest to the scheme, around Welwyn Garden City, Welwyn town and Digswell. There were also a range of respondents from across the county, including a number from St Albans.
- 12.2.4. The large amount of green on the pie charts indicate that the scheme has significant support across the board, regardless of where individual is situated. This goes against the trend seen with the other proposals where the greatest support tends to be from those further away from the scheme.
- 12.2.5. The full breakdown of the responses received in the survey are analysed in more detail in Section 12.3.





## 12.3. Survey results

- 12.3.1. Question 34 asked respondents to what extent they agree or disagree with the overall proposals for Digswell Park Road. They were asked to respond using a five-point scale ranging from 'strongly agree' through to 'strongly disagree' as well as a 'don't know' options.
- 12.3.2. Figure 53 shows that more than three quarters of the respondents strongly agreed with the Digswell Park Road proposals. Twelve respondents stated that they 'tend to agree' with the design and, as such, the proposal is one of the most well supported schemes, with 88% (89 of 101) agreeing with the proposal to some extent.
- 12.3.3. Ten people disagreed with the scheme, nine selecting 'strongly disagree' and one selecting 'tend to disagree'. Nobody selected they didn't know, and only two expressed no opinion either way, choosing 'neither agree nor disagree'.

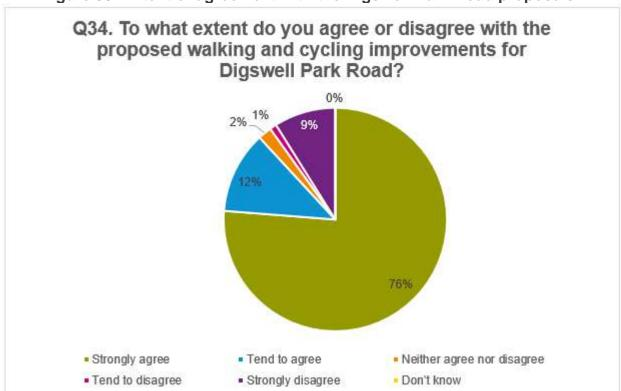


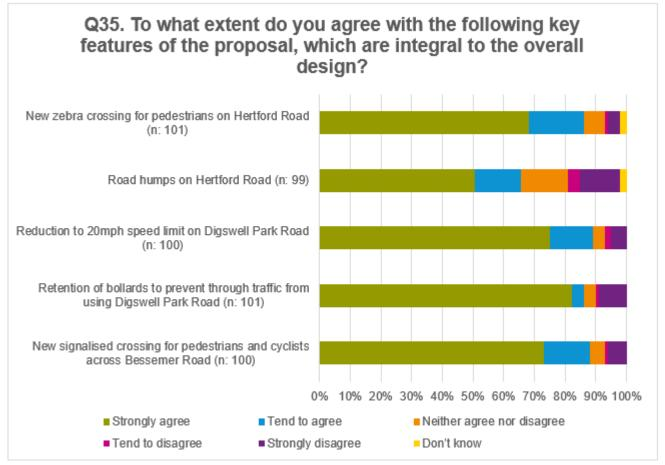
Figure 53: Extent of agreement with the Digswell Park Road proposals

Base: all those who responded (n: 101)

- 12.3.4. Respondents were subsequently asked about their attitudes to certain key features of the proposal which are integral to the design (Question 35).
- 12.3.5. As shown in Figure 54 the question identified five key features of the design, including the new zebra crossing on Hertford Road, road humps on Hertford Road, the speed limit reduction, the retention of the bollards and the new signalised crossing on Bessemer Road. As with Question 34, respondents were able to select their opinion on a five-point scale.

12.3.6. All of the five features were strongly supported, with four of them receiving more than 80% agreement where respondents selected either 'strongly agree' or 'tend to agree'. Although still well supported with 65% agreement, the road humps on Hertford Road were the feature which received the highest amount of negative views, with 15 of 99 respondents (15%) saying they 'strongly disagree' or 'tend to disagree'.

Figure 54: Extent of agreement with different key features of the design



- 12.3.7. Of the 101 respondents who completed the online survey, 67 chose to answer Question 36, which was a free text answer asking participants if they had any further comments on the proposal. These were coded as per the code frame in Appendix 13. Table 27 below shows the results of the most frequently mentioned coded comments for the Digswell Park Road proposal.
- 12.3.8. The most frequently occurring coded comment was feedback received in general support of the Digswell Park Road scheme. Examples of comments coded to this description included '...the proposed improvements for the permanent scheme are welcome' and '...this is an excellent scheme which gives freedom for people to safely travel by foot or bicycle between Welwyn Garden City and Digswell'.
- 12.3.9. After general support, the two second most common themes were further proposals, suggesting the implementation of additional measures. There were 12 coded comments (8%) for 'additional bollards / signage required' and 'additional crossing point needed'.

  The comments which referenced the additional bollards were concerned about cars not

- recognising there was no access from Bessemer Road and being forced to do a U-turn when they reached the bollards. They suggested the installation of more bollards at the western end of the road to prevent such incidences occurring.
- 12.3.10. The comments that referenced an additional crossing point were particularly keen to have a new crossing installed on Bessemer Road where the Welwyn Garden City 2020 Centenary Walks crosses from the footpath towards Digswell Lake. They noted that it was a popular walking route, but the current road layout is dangerous to cross with high traffic speeds.
- 12.3.11. Generally, the comments received on the Digswell Park Road proposals were positive and offering further suggestions of how to improve safety. However, there were a few negative themes, including six coded comments (4%) opposing the new speed humps on Hertford Road and four coded comments (3%) opposing the new crossings.

Table 27: Most frequently recurring codes for Digswell Park Road

Code description	No. of coded comments	% of coded comments
General support	31	20%
Further proposal - additional bollards / signage required	12	8%
Further proposal - additional crossing point needed	12	8%
Scheme will improve safety	10	6%
Support new crossings	8	5%
Support speed limit reduction	7	5%
Further proposal - additional traffic calming measures	6	4%
Oppose new speed humps	6	4%
Further information required	6	4%
Existing issues with traffic flow / congestion	5	3%
Support new speed humps	5	3%
Existing issues with road users speeding /unsafe driving/parking	4	3%
Oppose new crossings	4	3%

### 12.4. Individual written responses

- 12.4.1. We received one written response by an individual regarding the Digswell Park Road proposals through our dedicated email address. This is summarised below:
  - i. Item Number ATF015

- The respondent noted that traffic travels fast on Bessemer Road and the curve in the road means the crossing point could be dangerous for pedestrians and cyclists
- They asked if some protection and warning can be provided to help improve the safety of those crossing

### 12.5. Organisational responses

- 12.5.1. Three responses were received on behalf of an organisation regarding the Digswell Park Road proposals. Two of these were received via the online survey and the analysis of those responses has been included in the Section 12.3. One email response commented on both of the schemes in Welwyn Garden City.
- 12.5.2. The key points about the Digswell Park Road scheme have been summarised in Table 28 below:

Table 28: Organisational responses to Digswell Park Road proposals

Organisation	Primary themes of response	
WelHat Cycling	<ul> <li>WelHat Cycling expressed their support for the proposals, especially the toucan crossing on Bessemer Road</li> <li>The group provided further design ideas for the Hertford Road end, including further traffic calming measures and cycle provision over the crossing</li> <li>They suggested converting the north side pavement to shared use to improve connections to existing routes</li> </ul>	

#### 13 RESPONSES TO ISSUES RAISED

#### 13.1. Introduction

- 13.1.1. We have considered all comments received through the consultation. This section summarises the key themes that emerged from more than 875 free text responses that were received in relation to the proposals. This includes those that were submitted via the online survey and those from letters and emails.
- 13.1.2. The themes and responses have been split into nine sections, one for each of the proposals, and one for general comments that transcend across the individual schemes. In each of the proposal sections, responses have been provided to the most frequently occurring codes, which was either the top ten unique code descriptions, or where the proportion accounts for 3% or more of the total coded comments received. The council have also sought to address matters raised by organisations and key stakeholders where appropriate.
- 13.1.3. Please note that a table showing the number of times every code description was used in this analysis, can be found in Appendix 14.

### 13.2. General comments

Table 29 Responses to the most frequently occurring codes (General)

	Nature of	quently occurring codes (General)
Theme	comments	Hertfordshire County Council response
	received	
General	Agreement with	We welcome these comments in support of the
support	proposals	scheme. They have been noted as part of the process
		to determine the outcome taken forward.
General	Any proposals	We welcome these comments in support of the
support	increasing safety	scheme. They have been noted as part of the process
	for cyclists and	to determine the outcome taken forward.
	pedestrians is a	
	priority	
General	More of this	We welcome these comments in support of the
support		scheme. They have been noted as part of the process
		to determine the outcome taken forward.
General	Proposals are a	In November 2020, Hertfordshire County Council was
opposition	waste of money	awarded £6.4m by the Department for Transport (DfT),
		which was a combination of capital and revenue
		grants through Tranche 2 of the government's Active
		Travel Fund programme.
		The funding pot was created by the government and
		designed to support the development of longer-term
		active travel projects, following the emergency
		interventions put in place temporarily in summer 2020
		to support social distancing measures. The grant is
		ring-fenced so is only available to invest in dedicated
		cycling and walking facilities across the county.
General	There are not	The ATF programme is in place to provide new, and
opposition	enough cyclists for	improvements to existing, cycling and walking
	the changes to be needed	infrastructure for communities across Hertfordshire.

	Nature of	
Theme	comments	Hertfordshire County Council response
	received	
		Evidence from across the UK indicates that people will
		only consider taking up cycling if they have a safe,
		protected space away from vehicles. By introducing
		more facilities and improving the ones already in
		place, cycling becomes a safer and easier option for
		travel.
		With more and better active travel options, and
		encouraging more walking and cycling in communities,
		using the car for shorter journeys becomes less
		attractive. This in turn, will help reduce congestion,
		improve air quality and create more pleasant places in
		which to live, work and do business.
		The proposed schemes support the council's aims and
		objectives set out in the Local Transport Plan (LTP4)
		to promote active travel and encourage more walking
		and cycling across the county, as well as the local
		district or borough council policies such as Local
		Cycling and Walking Infrastructure Plans (LCWIPs).
		They were identified by considering a variety of
		criteria, and included suggestions made by elected
		representatives, the public, and local cycling and
		walking groups.
General	Proposals would	The ATF programme provides investment in dedicated
opposition	worsen traffic flow	cycling and walking facilities across the county,
	and cause	offering more active travel choices for communities.
	congestion	
		By encouraging more walking and cycling, particularly
		for shorter journeys, we can support the Sustainable
		Hertfordshire Strategy objectives to encourage walking
		and cycling over car travel resulting in reduced
		congestion, improved air quality and create safer,

Nature of	
comments	Hertfordshire County Council response
received	
	more pleasant places in which to live, work and do
	business.
	It is part of our commitment to inspire residents and
	businesses to act in making Hertfordshire cleaner,
	greener, and more sustainable.
Would be better to	The grant is ring-fenced so is only available to invest
improve the quality	in dedicated cycling and walking facilities across the
of the existing	county.
roads	We carry out regular works to improve the roads and
	pavements. The frequency of inspections depends on
	the classification of the road and can be monthly,
	quarterly, 6 monthly or annual. You can find out more
	about our repair timescales and report a particular
	problem on our website.
	The County Council consider maintenance repairs
	including road resurfacing, footway repairs, and
	vegetation clearance as part of the works funded from
	other budgets.
Shared paths are	In accordance with the Local Transport Note (LTN
dangerous for	1/20), the government standard on shared paths for
pedestrians	both pedestrians and cyclists states they are deemed
	an acceptable solution where demand is less than 300
	pedestrians per hour. Shared use paths will only be
	introduced where monitoring indicates they are an
	acceptable solution.
	New signage will be installed where shared use paths
	are being introduced, clearly indicating the space is for
	cyclists use as well as pedestrians. Where possible,
	white line segregation will be introduced on shared
	paths, providing dedicated space on the route for
	pedestrians and cyclists.
	Would be better to improve the quality of the existing roads  Shared paths are dangerous for

	Nature of	
Theme	comments	Hertfordshire County Council response
	received	
Opposition to	Shared space	In accordance with the Local Transport Note (LTN
shared use	causes conflict	1/20), the government standard on shared paths for
spaces	between cyclists	both pedestrians and cyclists states they are deemed
	and pedestrians	an acceptable solution where demand is less than 300
		pedestrians per hour. Shared use paths will only be
		introduced where monitoring indicates they are an
		acceptable solution.
		New signage will be installed where shared use paths
		are being introduced, clearly indicating the space is for
		cyclists use as well as pedestrians. Where possible,
		white line segregation will be introduced on shared
		paths, providing dedicated space on the route for
		pedestrians and cyclists.
Wayfinding	More and clearer	The proposals were selected by the Council using
	signage is needed	previously identified projects as well as suggestions
		made by elected representatives, the public, and
		cycling and walking groups. As well as providing new
		and improved cycling and walking facilities for
		communities across the county, the routes have been
		chosen to connect to popular routes and connect gaps
		in the existing cycling network.
		All proposals that are taken ahead to delivery will have
		new signage installed, including for wayfinding and
		designation of paths. This may include connections
		other established routes and destinations.
Wayfinding	Need to connect to	The proposals were selected by the Council using
	existing routes	previously identified projects as well as suggestions
		made by elected representatives, the public, and
		cycling and walking groups. As well as providing new
		and improved cycling and walking facilities for
	1	116

Theme	Nature of comments received	Hertfordshire County Council response
		communities across the county, the routes have been
		chosen to connect to popular routes and connect gaps
		in the existing cycling network.
		All proposals that are taken ahead to delivery will have
		new signage installed, including for wayfinding and
		designation of paths. This may include connections
		other established routes and destinations.

# 13.3. London Road, Buntingford

Table 30 Responses to the most frequently occurring codes (London Road)

Theme	Nature of	Hortfordshire County Council response
rneme	comments received	Hertfordshire County Council response
Impact on	Oppose the removal	We are working closely with the council's landscaping
vegetation	of vegetation	team to inform the development of this design. Whilst
		we attempt to limit the reduction of trees, to provide
		the space for the shared use path there will be some
		trees that need to be removed.
		During consultation, the design required the removal
		of approximately 25 trees between the fire station
		and the A10 roundabout. Taking into consideration
		the consultation responses, the design has been
		refined to limit the number of trees being removed to
		approximately 10 trees.
		Any trees that are removed will be done so under
		supervision of a qualified ecologist to ensure no
		birds, nesting animals
		or protected wildlife are harmed. Also, we will work
		with arboriculturists to assess the quality and
		condition of the trees before they are removed and
		ensure that any under preservation orders are not
		felled as part of the design.
		A tree mitigation plan has been devised which
		includes landscaping plating and the introduction of
		approximately 20 new trees. We will endeavour to
		vary the size and species, but this is still to be
		determined.
Impact on	Concern over	We are working closely with the council's landscaping
vegetation	implications for	team to inform the development of this design. Whilst
	wildlife and	we attempt to limit the reduction of trees, to provide
	biodiversity from	the space for the shared use path there will be some
	removal of	trees that need to be removed.
	vegetation	

Nature of Hartfordshire County Council rooms		Hantfordakina Carmtu Carmail naanana
Theme	comments received	Hertfordshire County Council response
		During consultation, the design required the removal
		of approximately 25 trees between the fire station
		and the A10 roundabout. Taking into consideration
		the consultation responses, the design has been
		refined to limit the number of trees being removed to
		approximately 10 trees.
		Any trees that are removed will be done so under
		supervision of a qualified ecologist to ensure no
		birds, nesting animals or protected wildlife are
		harmed. Also, we will work with arboriculturists to
		assess the quality and condition of the trees before
		they are removed and ensure that any under
		preservation orders are not felled as part of the
		design.
		A tree mitigation plan has been devised which
		includes landscaping plating and the introduction of
		approximately 20 new trees. We will endeavour to
		vary the size and species, but this is still to be
		determined.
Impact on	Disagree with	The proposal has been revised and this has reduced
vegetation	removal of	the amount of verge needed to be removed to
	vegetation for	provide the parking. With the updated design, the
	Downhall Ley	majority of the verge will remain intact.
	parking	
Safety	The crossing is	The Aspenden Road junction will be realigned and
concerns	dangerous with low	significantly narrowed, with the central island and the
	visibility at Aspenden	left slip lane removed. The pavements around the
	Road junction	junction will be widened and dropped kerbs and
		tactile paving will be installed, helping to improve the
		safety of pedestrians crossing the road.
		Taking into consideration the consultation responses,
		design work is underway to include a new zebra

Th	Nature of	Hartfordakina Casmta Casmail mananan
Theme	comments received	Hertfordshire County Council response
		crossing over Aspenden Road which will further
		improve safety.
Safety	Dangerous for cars	In line with guidance from the LTN 1/20 and with the
concerns	to give way to	county's Local Transport Plan (LTP4), junctions
	pedestrians and	should be designed to remove or manage conflicts
	cyclists at side road	between cyclists, motor traffic and pedestrians, and
	junctions	this can be achieved by giving priority to pedestrians
		and cyclists over side roads.
		New road markings will be introduced indicating
		where vehicles should give way and raised tables
		installed on the shared path to encourage lower
		vehicle speeds.
		Multiple road safety audits (RSAs) will be completed
		throughout the design process and following the
		scheme construction which assess the safety of the
		scheme for all highway users.
Safety	Conflict between	In accordance with the LTN 1/20, the government
concerns	pedestrians and	standard on shared paths for both pedestrians and
	cyclists on shared	cyclists states they are deemed an acceptable
	path	solution where demand is less than 300 pedestrians
		per hour.
		The existing footway will be widened to 3m, to
		provide adequate space for safe use by both
		pedestrians and cyclists. There may be some
		localised narrowing in some locations, but the shared
		path will be an absolute minimum of 2.5m. New
		signage will also be installed and where possible,
		white line segregation will be introduced.
		The shared provision will only be on the eastern side
		of Station Road / London Road, with cyclists

Thoma	Nature of	Hortfordobiro County Council roomana
Theme	comments received	Hertfordshire County Council response
		prohibited from using the existing footway on the
		western side of the road.
1	0	Alexander Development (Otation Development)
Issues with	Support the speed	Along London Road / Station Road there is currently
speeding	limit reduction	a posted 40mph speed limit and speed monitoring
		results have indicated that measures will be required
		to reduce vehicle speeds to bring this section in line
		with the national design standards and the County's
		Speed Management Plan.
		Also noted from the consultation responses, there is
		a known issue with speeding through Buntingford. As
		such, we are proposing to reduce the speed limit to
		30mph in both directions on London Road / Station
		Road and 20mph on High Street between Hare
		Street Road and Vicarage Road. The speed limit
		change will be subject to a further statutory process
		with the publication of a Traffic Regulation Order
		(TRO).
Jacuas with	Oppose the speed	Along London Dood / Station Dood there is gurrently
Issues with	Oppose the speed	Along London Road / Station Road there is currently
speeding	limit reduction	a posted 40mph speed limit and speed monitoring
		results have indicated that measures will be required
		to reduce vehicle speeds to bring this section in line
		with the national design standards and the County's
		Speed Management Plan.
		Also noted from the consultation responses, there is
		a known issue with speeding through Buntingford. As
		such, we are proposing to reduce the speed limit to
		30mph in both directions on London Road / Station
		Road and 20mph on High Street between Hare
		Street Road and Vicarage Road. The speed limit
		change will be subject to a further statutory process

Thoma	Nature of	Hartfordahira Caunty Caunail raananaa
Theme	comments received	Hertfordshire County Council response
		with the publication of a Traffic Regulation Order
		(TRO).
Issues with	Introduce 20mph	London Road / Station Road is not considered
speeding	speed limit across	suitable for a change to a 20mph limit due to the
	the whole town	environment and the geometry of the road. However,
		the introduction of a 30mph limit along with the
		inclusion of new pedestrian crossing points, should
		encourage lower vehicle speeds along the route.
		Consideration is being given to extending the 20mph
		limit to cover the High Street down towards Hare
		Street Road and this will be consulted on again in
		spring 2022.
Issues with	Need to enforce	The design does not include the introduction of speed
speeding	speed limits / put up	cameras along this route and the proposals will be
	cameras	designed to 30mph speeds.
		Cameras will only be considered if there is continued
		non-compliance with the limits and a notable number
		of crashes involving speed related behaviour.
		New signage will be installed clearly indicating the
		new limits, and speed surveys will be conducted
		post-implementation to show whether further
		measures are required to slow traffic.
Changes to	Oppose parking	Following the consultation and analysis of the
parking	removal on High	feedback, officers are reviewing the proposals along
	Street due to	the High Street between Hare Street Road and
	negative impact on	Baldock Road. We will consult again on a new design
	business	in spring 2022 which could include an adjustment to
		the type of facility, new crossings, and an extension
		to the 20mph.
		This design is being developed and may still affect
		parking but will take into consideration the

Thoma	Nature of	Hertfordshire County Council response
Theme	comments received	nertiorusime County Countii response
		consultation responses noting the impact of removing
		parking.
Changes to	Oppose having	Following the consultation and analysis of the
parking	parking on High	feedback, officers are reviewing the proposals along
	Street	the High Street between Hare Street Road and
		Baldock Road. We will consult again on a new design
		in spring 2022 which could include an adjustment to
		the type of facility, new crossings, and an extension
		to the 20mph.
		This design is being developed and may still affect
		parking but will take into consideration the
		consultation responses noting the impact of removing
		parking.
Changes to	Impact on blue	Following the consultation and analysis of the
parking	badge (disabled)	feedback, officers are reviewing the proposals along
	parking	the High Street between Hare Street Road and
		Baldock Road. We will consult again on a new design
		in spring 2022 which could include an adjustment to
		the type of facility, new crossings, and an extension
		to the 20mph.
		This design is being developed and may still affect
		parking but will take into consideration the
		consultation responses noting the impact of removing
		parking.
Changes to	Further restrictions	Taking into consideration the consultation responses,
parking	needed along	and the impact on-street parking may have on traffic
	Station Road /	flow, we are updating the design to see if additional
	London Road	parking restrictions e.g. double yellow lines, could be
		introduced along London Road.

Theme	Nature of	Hartfordahira Caunty Caunail roomana
Theme	comments received	Hertfordshire County Council response
Issues with	Too many crossings	The number and position of zebra crossings has
proposed	- will cause	been developed to assist the movement of
crossing	congestion	pedestrians and cyclists and are an important part of
points		providing access to the shared cycleway to people
		from western side of London Road.
		We do not expect the crossings to have an adverse
		effect on traffic flow along London Road, however
		monitoring will be conducted post-implementation to
		ensure congestion does not result.
		Multiple road safety audits (RSAs) will be completed
		throughout the design process and following the
		scheme construction which assess the safety of the
		scheme for all highway users.
Issues with	Crossing location is	The number and position of zebra crossings has
proposed	a hazard	been developed to assist the movement of
crossing		pedestrians and cyclists and are an important part of
points		providing access to the shared cycleway to people
		from western side of London Road.
		We do not expect the crossings to have an adverse
		effect on traffic flow along London Road, however
		monitoring will be conducted post-implementation to
		ensure congestion does not result.
		Multiple road safety audits (RSAs) will be completed
		throughout the design process and following the
		scheme construction which assess the safety of the
		scheme for all highway users.

# 13.4. Boundary Way roundabout, Hemel Hempstead

Table 31 Responses to the most frequently occurring codes (Boundary Way)

	Nature of	y occurring codes (Boundary Way)
Theme	comments	Hertfordshire County Council response
	received	, , , ,
Impact on traffic flow	Reduction in lanes would cause congestion	Modelling suggests that neither the reduction in speed nor number of lanes would have an adverse effect on the capacity of the roundabout, and therefore the traffic flow around it.
		The reduction from a very short flared 1.5 lanes of traffic on the approach to 1 discrete lane will have no discernible impact on the capacity of the roundabout. The lowering of the speed limit would help the traffic flow, reducing the speed of vehicles on the approach and enable it to operate more smoothly.
		By introducing new infrastructure at this roundabout, cycling would become a safer and easier option for travel and could reduce the number of cars on the roads, further improving traffic flow. The speed limit change will be subject to a further statutory process with the publication of a Traffic Regulation Order (TRO).
Impact on traffic flow	Oppose reduction to 20mph as would cause congestion	Modelling suggests that neither the reduction in speed nor number of lanes would have an adverse effect on the capacity of the roundabout, and therefore the traffic flow around it.
		The reduction from a very short flared 1.5 lanes of traffic on the approach to 1 discrete lane will have no discernible impact on the capacity of the roundabout. The lowering of the speed limit would help the traffic flow, reducing the speed of vehicles on the approach and enable it to operate more smoothly.
		By introducing new infrastructure at this roundabout, cycling would become a safer and

	Nature of	
Theme	comments	Hertfordshire County Council response
	received	,
		easier option for travel and could reduce the number of cars on the roads, further improving traffic flow. The speed limit change will be subject to a further statutory process with the publication of a Traffic Regulation Order (TRO).
Design	Maintenance of	Once complete, the new cycle route would fall
comment/suggestion	the cycle tracks	into the ongoing maintenance schedule in place from HCC of all cycle infrastructure.
		The materials selected (MMA Reflective beads in the road marking paint) for the cycle lane itself will be more durable and requiring less frequent maintenance, helping to encourage year-round cycling, and minimizing the risk of hazards e.g., potholes
Design	Proposals should	The Boundary Way roundabout proposal is part
comment/suggestion	be in alternative location e.g. town centre	of a wider project, the Buncefield Lane quietway. This is a proposed north-south corridor for pedestrians and cyclists along Buncefield Lane, extending from Green Lane in the south to the Nickey Line in the north.  The roundabout has been identified as a core part of the quietway project, and the improvements would make it easier and safer to negotiate the junction by pedestrians and cyclists by lowering speeds, improving connectivity and offering better visibility for all.
		The quietway would help improve links between workplaces and residential areas and would be enjoyed in a more leisurely fashion during weekends and evenings. As a consolidated, safe, easy and attractive pedestrian and cycle corridor that is no longer dominated by cars or HGVs, the quietway would support the planned developments in Maylands and the significant number of large residential developments in the area.

Theme	Nature of comments received	Hertfordshire County Council response
		Consultation responses for further locations across Hemel Hempstead town centre have been noted and passed onto the relevant team in the council to help inform future developments.
Design comment/suggestion	No cyclists here so why we are the changes needed	In accordance with government guidance on cycle design (LTN 1/20), the current road layout is not suitable for all cyclists. We also are aware through feedback from the community and local traffic / cycle count data and speed monitoring that the road feels unsafe for cycling. This perception of safety is critical; if people think the route is unsafe then it will not be used for cycling or walking.  There is a latent demand for better cycling infrastructure across the whole of the highway network, and with the expansion of the industrial estate and the planned 10,000 new residential homes at Hemel Gardens development, cycling
Design	Have a signal-	infrastructure needs to be improved to provide safe, easier active travel choices.  Modelling suggests that the implementation of
comment/suggestion	controlled junction	traffic signals at the junction would have a detrimental impact on traffic capacity and flow through the roundabout. Traffic would build up whilst waiting for the lights leading to dangerous tailbacks.
Safety concerns	Not enough space for HGVs which could cause collisions	A 'Dutch-style' roundabout is an approved design and current examples in place around Europe and in the UK have been implemented successfully.
		Multiple road safety audits (RSAs) will be completed throughout the design process and following the scheme construction which assess the safety of the scheme for all highway users.

Theme	Nature of comments received	Hertfordshire County Council response
Safaty concorns	Docigo is	Traffic counts indicate that HGV percentage is typical for the area but the location in an industrial area means the use of the roundabout needs to be acceptable for larger vehicles. The design includes an overrun area in the centre of the roundabout for longer vehicles to use, and the safety audits will include swept path analysis for articulated and large lorries.
Safety concerns	Design is dangerous and will cause accidents	A 'Dutch-style' roundabout is an approved design and current examples in place around Europe and in the UK have been implemented successfully.  Multiple road safety audits (RSAs) will be completed throughout the design process and following the scheme construction which assess the safety of the scheme for all highway users.
		Traffic counts indicate that HGV percentage is typical for the area but the location in an industrial area means the use of the roundabout needs to be acceptable for larger vehicles. The design includes an overrun area in the centre of the roundabout for longer vehicles to use, and the safety audits will include swept path analysis for articulated and large lorries.

# 13.5. North Road, Stevenage

Table 32 Responses to the most frequently occurring codes (North Road - general)

	Nature of	
Theme	comments	Hertfordshire County Council response
	received	
Design	Need to stop	Parking is not permitted on cycle lanes. To prevent
comment /	parking on cycle	illegal parking, where possible and there is space to
suggestion	lanes	do so, the proposed cycleway will be separated from
		traffic by a verge and a full height raised kerb.
Design	Cycleway not	The route was identified in the Stevenage Local
comment /	required as already	Cycling & Walking Infrastructure Plan and supports
suggestion	sufficient cycling	the Local Transport Plan objectives for walking and
	infrastructure	cycling. It provides a direct cycleway between the Old
		Town, Lister Hospital and ongoing connections north
		to Graveley Road for use by all ages and abilities.
		The planned housing growth in Stevenage and North
		Hertfordshire identified in the Local Plan will drive
		demand for improved connections to local schools,
		shops and other facilities.
		The ATF programme is about providing more, and
		better quality, provisions to encourage walking and
		cycling. Evidence from across the UK indicates that
		people will only consider taking up cycling if they have
		a safe, protected space away from vehicles.
		We have an ongoing maintenance schedule in place
		for HCC cycle infrastructure, and any new provision
		will be added into this.
Design	Improve existing	The route was identified in the Stevenage Local
comment /	cycling provisions	Cycling & Walking Infrastructure Plan and supports
suggestion	before installing a	the Local Transport Plan objectives for walking and
	new route	cycling. It provides a direct cycleway between the Old
		Town, Lister Hospital and ongoing connections north
		to Graveley Road for use by all ages and abilities.
		The planned housing growth in Stevenage and North
		Hertfordshire identified in the Local Plan will drive
		demand for improved connections to local schools,
		shops and other facilities.

Theme	Nature of comments received	Hertfordshire County Council response
		The ATF programme is about providing more, and better quality, provisions to encourage walking and cycling. Evidence from across the UK indicates that people will only consider taking up cycling if they have a safe, protected space away from vehicles.  We have an ongoing maintenance schedule in place
		for HCC cycle infrastructure, and any new provision will be added into this.
Design comment / suggestion	Where will the space come from for the design	Existing road space will be reallocated to provide the two-way cycle route. This will be achieved by removing the central hatching and traffic islands, with localised footway widening where required.  Most of the changes can be accommodated within the existing highway boundary. Where land is required from third parties the Council is in direct consultation with those affected.
Design comment /	Need to improve pedestrian	The proposed scheme includes improvements for pedestrians along North Road.
suggestion	provision	There are a number of new crossing facilities (such as zebra crossings) along the route, providing safe locations for pedestrians to cross North Road, connecting neighbourhoods on either side of this main road. We will also be upgrading the footways through widening and resurfacing, and this will be in line with current design standards.  With the separated cycleway, cyclists would be removed from the footways, providing dedicated space for pedestrians. Waymarking will also be upgraded along the route to assist with orientation.
Design comment / suggestion	Need to maintain greenery along the route	The proposal has been designed to minimise the impact on vegetation along North Road, and only one tree will be lost to provide space for the new cycling provision. Further planting will be included to replace the lost tree and any shrubs that will be removed. Where there is space, a green verge will be introduced between the cycleway and footway.

Theme	Nature of comments received	Hertfordshire County Council response
Safety and accessibility	How do vehicles reach properties on eastern side	Pedestrians and cyclists will have priority over traffic at side roads and properties on the eastern side of North Road, meaning vehicles will need to give way to anyone crossing at that point.  Access will be maintained with dropped kerbs allowing vehicles to cross over the footway/cycleway between the carriageway and properties.
Safety and accessibility	Proposals do not consider those who have to use a car	The proposal includes a number of developments that will improve accessibility for all users, including realigning kerbs at bus stops to aid access to/from buses, widening, and resurfacing pavements, installing dropped kerbs and tactile paving.  We do not want to prevent those who need to travel by car from using one, but instead are looking to provide more choices for the way people are able to safety travel and encouraging those who can, to walk and cycle.
Safety and accessibility	Dangerous at night as too dark to see pedestrians and cyclists	We want the cycle route to be used all year round and, in all weathers, so street lighting will be upgraded along the route to ensure cyclists and pedestrians are visible during darkness and that the lighting will cover the new cycleway / footway.
Congestion	This will make traffic worse	The proposals are in line with our Local Transport Plan (LTP4) and the Borough Council's Local Cycling and Walking Infrastructure Plan (LCWIP) to promote active travel and encourage more walking and cycling.  Once the proposals are in place, we will continue monitor the impact of them to ensure there are no adverse impacts on traffic flow.
Congestion	Proposals will hold up emergency services	The carriageway will need to be narrowed slightly to provide space for the cycleway, however the traffic lanes will still be at standard minimum widths of 3.25m as per current guidance from the government.  The emergency services were informed of scheme and could provide their feedback during the consultation. We continue to work closely with them to

Theme	Nature of comments received	Hertfordshire County Council response
		ensure the design has no adverse effect on their services.
Public	Would negatively	All existing bus stops and shelters will remain and be
transport	impact bus services	upgraded along the route. This includes new
		segregated waiting areas, raised kerbs for easier
		access to/from the bus, and formal crossing points
		over the cycleway. No stops are being removed.

### Central section: Coreys Mill Lane - A602 Lytton Way gyratory

Table 33 Responses to the most frequently occurring codes (North Road - central)

	Nature of	
Theme	comments	Hertfordshire County Council response
	received	
Safety	Toucan crossing is too close to the gyratory and dangerous for	The location of the toucan crossing has been selected in order to provide both pedestrian and cyclist access between the new proposed cycleway on the eastern side of North Road to the existing provision to the north
	users	of the gyratory.  The proposed reduction of traffic lanes around the gyratory will help reduce vehicle speeds, allow a
		straighter approach, and therefore improve visibility for vehicles heading north to the toucan crossing location.  Multiple road safety audits (RSAs) will be completed
		throughout the design process and following the scheme construction which assess the safety of the scheme, including the location of the crossing point.
Safety	Speed limit should be reduced	North Road currently has a 30mph speed limit which is a suitable speed for the proposed design and aligns with Local Transport Note (LTN) 1/20. The proposed design will separate cyclists from vehicles by a grass verge and full height kerb. We are not proposing a further reduction to the speed limit at this time.
		The route will be monitored after installation, including a review of vehicle speeds. Any additional safety measures will be considered.
Safety	Cycle priority over junctions could cause accidents	In line with guidance from LTN 1/20 and with the county's Local Transport Plan (LTP4), junctions should be designed to remove or manage conflicts between cyclists, motor traffic and pedestrians, and this can be achieved by giving priority to pedestrians and cyclists over side roads.
		New road markings will be introduced indicating where vehicles should give way and raised tables on the cycleway and footway to encourage lower vehicle speeds.

Theme	Nature of comments received	Hertfordshire County Council response
		We are investigating the introduction of temporary signage once the scheme is constructed to inform drivers of the changed priorities at the junctions.
Connections	How do cyclists join route from western side of North Road	The proposed scheme provides a direct cycleway between the Old Town, Lister Hospital and ongoing connections north to Graveley Road for use by all ages and abilities.
		For those joining the route from the residential areas to the west of North Road, we would expect cyclists to dismount and use the new zebra crossing points which are located close to the side roads. More confident cyclists may choose to cycle on the carriageway through the junction and join the cycle route at the next available point.
Connections	Does the route need to cross the road at Coreys Mill Lane	To connect to the existing cycle network and limit the impact on the vegetation, the proposed route sees the cycleway cross over North Road to the western side at Coreys Mill Lane.
		We recognise that a continuous direct route along the eastern side would be the optimum provision so further works are underway to investigate if the junction can be redesigned to maintain the footway/cycleway on the eastern side of the road, whilst keeping the scheme within the highway boundary.
Connections	Improved wayfinding	The proposal includes the introduction of new wayfinding signage, which will help direct pedestrians and cyclists to existing and new facilities around North Road.
Parking	Impact on disabled parking for hospital	No dedicated disabled spaces will be impacted by the design changes. We are working closely with the hospital to investigate options that may mitigate the impact the loss of parking may have on staff and visitors.
		An equalities impact assessment is being produced, and non-motorised user audits are being completed, as part of the detailed design process to ensure the

Theme	Nature of comments received	Hertfordshire County Council response
		scheme does not disproportionately impact pedestrians, cyclists, equestrians and disabled users.
Parking	Loss of parking would negatively impact residents	Demand management is a core policy of the Local Transport Plan (LTP4) which looks at how limiting parking demand and the reallocation of road space can work to enhance walking, cycling or passenger transport provision.
		In order to provide the space for the cycleway, the existing parking provision along North Road will need to be removed. We are working with the Borough Council to investigate opportunities for alternative parking for local residents to ensure they are not adversely affected by the proposal.
Design	Should be on-road	In accordance with government guidance on cycle
comment/ suggestion	cycle lanes	design (LTN 1/20), the traffic volumes and current vehicle speeds means that on-road cycle lanes are not suitable for all cyclists.
		Evidence from across the UK indicates that people will only consider taking up cycling if they have a safe, protected space away from vehicles. Segregating cyclists from vehicular traffic will encourage more people of all ages and abilities to use it.
Design comment/ suggestion	Should be shared use	In accordance with the Local Transport Note (LTN 1/20), shared paths are an acceptable solution only in particular circumstances. Along North Road, the traffic volumes, current vehicle speeds and cycle demand are too high to provide a shared use path.
Design	Interaction with	In line with LTN 1/20 (as per Figure 6.3), the cycleway
comment/	bus stops is not	will bypass the bus stops along North Road. There will
suggestion	safe	be a dedicated waiting area for pedestrians at the stop, and cyclists will give way to pedestrians accessing the bus stop at the formal crossing points.
Design	Improve provision	These suggestions are outside the scope of the
comment/	along Rectory	proposal.
suggestion	Lane	

### Northern extension: Coreys Mill Lane – Lister Close (new development site)

Table 34 Responses to the most frequently occurring codes (North Road - northern ext.)

ext.)	Nature of	
Theme	comments received	Hertfordshire County Council response
Provision to	Need to continue	Our proposal continues to Lister Close and we are
new	proposal to new	working closely with developers to ensure there is a
development	development	cycling and walking provision to the housing
		development set out in the Local Plan. The exact
		provision will be subject to their designs.
Provision to	Should get cycle	Our proposal continues to Lister Close and we are
new	lanes in before new	working closely with developers to ensure there is a
development	homes built	cycling and walking provision to the housing
		development set out in the Local Plan. The exact
		provision will be subject to their designs.
Design	Need footway on	We are looking at other adjacent schemes within the
comment /	western side of the	area and along the scheme route to ensure there is
suggestion	road	no incompatibility with the proposals. As such, the
		requirement for the footway on the western side is
		currently outside the scope of the proposal but these
		comments have been noted to help inform future
		developments. The preferred proposal is for a
		continuous cycleway / footway route of the eastern
		side of North Road with crossing points and links to
		the western side and the existing other facilities
Design	Should remove	The shared use path will only be introduced around
comment /	shared use	the crossing points, to facilitate access to/from the
suggestion		crossing for pedestrians and cyclists who are using
		the footway and cycleway. At these points, the
		cyclists and pedestrians will be separated by white
		line segregation.
Parking	Impact on hospital	We are working closely with the hospital to
	users and staff	investigate options that may mitigate the impact the
		loss of parking may have on staff and visitors.
New junction	Removal of mini	The proposal will see the mini roundabouts at
alignment	roundabout would	Chancellors Lane / Coreys Mill Lane removed and
	make exiting	changed to a signal-controlled junction with cyclist
	Chancellors Lane	and pedestrian crossing points. As well as improving
	difficult	the safety for vehicles, it will help facilitate egress of
		vehicles from the side roads onto North Road at
		busier times.

Theme	Nature of comments received	Hertfordshire County Council response
		Traffic modelling is underway to fully understand the impact the changes at this junction would have on traffic flows. This modelling will help inform the developing design for the northern extension.
New junction alignment	New design would cause congestion and noise pollution	The proposal will see the mini roundabouts at Chancellors Lane / Coreys Mill Lane removed and changed to a signal-controlled junction with cyclist and pedestrian crossing points. As well as improving the safety for vehicles, it will help facilitate egress of vehicles from the side roads onto North Road at busier times.
		Traffic modelling is underway to fully understand the impact the changes at this junction would have on traffic flows. This modelling will help inform the developing design for the northern extension.

#### Southern extension: A602 Lytton way gyratory - High Street

Table 35 Responses to the most frequently occurring codes (North Road - southern ext.)

ext.)			
Theme	Nature of comments received	Hertfordshire County Council response	
Congestion	Route would cause congestion especially around the school drop off/pick up	Traffic modelling is underway to fully understand the impacts the reduction to one lane for vehicles would have on traffic flows. This modelling will help inform the developing design for the southern extension.	
		The introduction of a safe, protected cycle route which connects into the school will help encourage staff and pupils use active travel methods, which in turn would help reduce number of vehicles dropping off and picking up. We continue to work closely with Thomas Alleyne Academy to ensure our design does not have an adverse effect on congestion at school drop off/pick up times and that staff and pupils are safe.	
		The aim of the funding is to promote and encourage more walking and cycling through the introduction of new and better facilities. This in turn should help minimise the impact on congestion, improving air quality and creating a safer and more pleasant town centre.	
Congestion	Reduction to one lane around gyratory would cause congestion	Traffic modelling is underway to fully understand the impacts the reduction to one lane for vehicles would have on traffic flows. This modelling will help inform the developing design for the southern extension.	
		The introduction of a safe, protected cycle route which connects into the school will help encourage staff and pupils use active travel methods, which in turn would help reduce number of vehicles dropping off and picking up. We continue to work closely with Thomas Alleyne Academy to ensure our design does not have an adverse effect on congestion at school drop off/pick up times and that staff and pupils are safe.	
		The aim of the funding is to promote and encourage more walking and cycling through the introduction of new and better facilities. This in turn should help	

	Nature of	
Theme	comments	Hertfordshire County Council response
	received	·
		minimise the impact on congestion, improving air
		quality and creating a safer and more pleasant town centre.
Design comment/ suggestion	Close gyratory on the eastern side	These suggestions are outside the scope of the proposal.
Design	Keep mini	The proposal includes the removal of the mini
comment/	roundabout at	roundabout at Walkern Road to provide the space for
suggestion	Walkern Road to	the two-way cycleway along High Street. Traffic
	help cars exiting	modelling is underway to fully understand the impacts
		this change will have on egress for vehicles at
		Walkern Road and will help inform the developing
		design for the southern extension.
Safety	Dangerous having cycleway next to traffic	The cycleway will be segregated from traffic by a raised kerb and where possible, there will also be verge where there is space available. With the reduction of the traffic lanes around the gyratory we expect that vehicle speeds with be reduced, further ensuring the safety of cyclists.
		Multiple road safety audits (RSAs) will be completed throughout the design process and following the scheme construction which assess the safety of the scheme for all highway users.
Parking removal	Strongly against removing any more parking on High Street	The current proposal would see the existing parking arrangements along High Street redesigned and formalised to provide approximately 11 spaces for vehicles. No dedicated disabled spaces will be impacted by the design changes.
		We are undergoing further investigations with the Borough Council to review the parking arrangements within Old Town to see if there are any opportunities to minimise the loss of spaces.

### 13.6. Central St Albans

Table 36 Responses to the most frequently occurring codes (St Albans - general)

	Nature of	
Theme	comments	Hertfordshire County Council response
	received	
Design	Need to stop	Parking is not permitted on cycle lanes. Where
comment /	parking on cycle	possible and there is space to do so, the proposed
suggestion	lanes	cycle lanes will be protected from traffic by light
		segregation e.g. flexible wands or raised kerbs, which
		would prevent parking by vehicles. Where physical
		segregation is not possible, we will look to introduce
		double yellow lines to prevent parking.
Design	Lighting for safety	The proposed routes follow the existing road network
comment /		and therefore should be well-lit by the street lighting.
suggestion		This will be reviewed as part of the final design and we will consider any opportunities to improve cycling
		safety during darkness.
Maintenance	Road markings	Road markings will be refreshed as part of the
	are not clear	scheme.
		Once complete, the new cycle route would fall into the
		ongoing maintenance schedule in place from HCC of
		all cycle infrastructure.
Maintenance	Existing cycle	Road markings will be refreshed as part of the
	lanes are poor	scheme.
	quality	
		Once complete, the new cycle route would fall into the
		ongoing maintenance schedule in place from HCC of all cycle infrastructure.
Congestion	Traffic is already	By encouraging more walking and cycling, particularly
Congodian	bad, and this will	for shorter journeys, we can support the Sustainable
	make it worse	Hertfordshire Strategy objectives to encourage
		walking and cycling over car travel resulting in
		reduced congestion, improved air quality and create
		safer, more pleasant places in which to live, work and
		do business.
		Once the proposals are in place, we will continue
0	Diagonardo	monitor the impact of scheme.
Connectivity	Disconnected	The improvements included in the central St Albans
	improvements	scheme bridge an existing gap from the London Road

Theme	Nature of comments received	Hertfordshire County Council response
Connectivity	Should link to schools / station	facility into the city centre, and the northern part of the city. Options to connect the Marlborough Road scheme into a more expansive St Albans cycle network are being considered as part of the Local Cycling & Walking Infrastructure Plan being actively explored.  The improvements included in the central St Albans scheme bridge an existing gap from the London Road facility into the city centre, and the northern part of the city. Options to connect the Marlborough Road scheme into a more expansive St Albans cycle network are being considered as part of the Local Cycling & Walking Infrastructure Plan being actively explored.

#### **Upper Marlborough Road / Marlborough Road**

Table 37 Responses to the most frequently occurring codes (Upper Marl. and Marl. Roads)

Roads)	Nature of comments	Hardford Jalling County of Co.
Theme	received	Hertfordshire County Council response
Safety	The contraflow lane is dangerous	The aim of the scheme is to connect existing cycle routes and improve cyclist provision in the area, which includes the introduction of a dedicated southbound cycle lane on Marlborough Road, between New Kent Road and London Road. New signage will be installed around along Marlborough Road to warn all users of the change in layout and raise awareness of the contraflow cycle lane.  Multiple road safety audits (RSAs) will be completed throughout the design process and following the scheme construction which assess the safety of the scheme for all highway users.
Design comment / suggestion	Need physical segregation for southbound cycle lane	Light segregation is being considered for the proposed southbound cycle lane on Marlborough Road, between New Kent Road and London Road. Access to/from properties will be maintained.
Design comment / suggestion	Remove parking by Churchill House	Upper Marlborough Road will be one-way only, northbound, and therefore there is no requirement to remove the parking by the court house.
Design comment / suggestion	Should have cycle lane running between Bricket Road and London Road	The connection between Bricket Road and London Road via Victoria Street is being actively explored as part of the emerging Local Cycling & Walking Infrastructure Plan, and there are future ambitions to improve sustainable travel modes and accessibility within the area.
Design comment / suggestion	Reduction in speed limit	Speed limit reductions are being considered as part of these proposals. Work to reduce speeds to 20mph in much of the surrounding roads to the scheme are additionally underway using the 20mph fund made available during the most recent budget.

Theme	Nature of comments	Hertfordshire County Council response
Oppose parking removal	Impact on residents	In order to provide the space required to make Marlborough Road two-ways for traffic between Victoria Street and New Kent Road, the existing double yellow lines on the eastern side of the road will be extended to the junction with New Kent Road. This will result in the loss of one parking space.  Safety audits show that a southbound cycle lane which operates against the flow of traffic would not be safe which is why the parking changes are required to allow suitable width.
Oppose	Impact on disabled drivers	The availability of parking following implementation is a recognised concern that we are aware of and are investigating available options in discussions with local stakeholders and partner authorities.
Oppose parking removal	Impact on disabled drivers	In order to provide the space required to make Marlborough Road two-ways for traffic between Victoria Street and New Kent Road, the existing double yellow lines on the eastern side of the road will be extended to the junction with New Kent Road. This will result in the loss of one parking space.
		Safety audits show that a southbound cycle lane which operates against the flow of traffic would not be safe which is why the parking changes are required to allow suitable width.
		The availability of parking following implementation is a recognised concern that we are aware of and are investigating available options in discussions with local stakeholders and partner authorities.
Oppose	Would cause access	The aim of the scheme is to connect existing
change to	issues for local residents/businesses	cycle routes and improve cyclist provision in the
two-way traffic	residents/businesses	area, which includes the use of Marlborough Road southbound. Safety audits show that a

Theme	Nature of comments received	Hertfordshire County Council response
		southbound cycle lane which operates against the flow of traffic would not be safe which is why we are proposing making the road two-way between Victoria Street and New Kent Road.  The road is primarily used for local residential access or to the New Kent Road Car Park, we
		do not envisage a significant increase in the number of vehicles using the northern part of Marlborough Road.
Oppose change to two-way traffic	Increase traffic flow would be dangerous for residents	The aim of the scheme is to connect existing cycle routes and improve cyclist provision in the area, which includes the use of Marlborough Road southbound. Safety audits show that a southbound cycle lane which operates against the flow of traffic would not be safe which is why we are proposing making the road two-way between Victoria Street and New Kent Road.  The road is primarily used for local residential access or to the New Kent Road Car Park, we do not envisage a significant increase in the number of vehicles using the northern part of Marlborough Road.

# **London Road / Keyfield Terrace**

Table 38 Responses to the most frequently occurring codes (London Rd & Keyfield Terrace)

Terrace)		,
Theme	Nature of comments received	Hertfordshire County Council response
Design comment/suggestion	Need to prevent illegal parking around Keyfield Terrace	Double yellow lines are installed in the area and will be refreshed as part of the scheme to highlight the parking restrictions.
		We are working closely with the businesses on London Road / Keyfield Terrace to coordinate deliveries and minimise the impact of large vehicles and deliveries on cycle and pedestrian access around the junction.
Design comment/suggestion	Should remove the shared space	Existing shared use pavements around the junction will be converted to footway, for pedestrian use only. Cyclists need to use the road and will have dedicated space at the junction to make a two-stage right turn. The cutthrough from London Road to Keyfield Terrace will remain shared use, but new signage will be installed to raise awareness that both cyclists and pedestrians will be using the route.
Congestion	New crossing on London Road will impact traffic flow	Three new signal-controlled pedestrian crossings will be installed at the junction and these traffic lights are required to ensure safe crossing over London Road. The signals will be controlled and only activated when pushed by waiting pedestrians, limiting the impact on traffic along London Road. Once implemented, we monitor the impact of the crossings on traffic flow.
Congestion	Crossings will create air pollution with start/stop and idling at the signals	Three new signal-controlled pedestrian crossings will be installed at the junction and these traffic lights are required to ensure safe crossing over London Road. The signals will be controlled and only activated when pushed by waiting pedestrians, limiting the impact on traffic along London Road. Once implemented, we

Theme	Nature of comments received	Hertfordshire County Council response
		monitor the impact of the crossings on traffic flow.

#### **Old London Road**

Table 39 Responses to the most frequently occurring codes (Old London Rd)

	Nature of	
Theme	comments	Hertfordshire County Council response
	received	
Safety	Shared space at crossing is dangerous for pedestrians	There will be a new toucan crossing installed over Watson Walk and the small section of footway around the crossing point will be converted to shared use. Toucan crossings are for pedestrians and cyclists to cross, and the shared space is required to facilitate access to/from the crossing for both types of users.
		The new crossing will be designed in accordance with current standards to provide adequate safe space for both pedestrians and cyclists.
Impact of trial	Residents will be cut off, preventing access to their homes	The proposal to close access between Old London Road and Sopwell Lane to vehicular traffic is part of the wider objectives of the ATF programme to make it safer and easier for cyclists and pedestrians to move around the Old London Road area. Traffic count data and monitoring suggests the route is being used as a rat-run. We want to reduce the number of unnecessary vehicles using the route, creating a 'quiet route' for cyclists and pedestrians.
		Access between Old London Road and Sopwell Road will remain in place for pedestrians and cyclists, and the emergency services would be the only vehicles able to bypass the closure. The trial will not impact access to/from properties nor the availability of on-street parking. Multiple road safety audits (RSAs) will be completed throughout the design process and following the scheme construction which assess the safety of the scheme for all highway users.
		The closure is expected to be trialled for three weeks to understand the impact it would have on the surrounding road

	Nature of	
Theme	eme comments Hertfordshire County Council response	
	received	, , , , , , , , , , , , , , , , , , , ,
		network and for residents accessing their homes. Traffic and cycle count data and traffic speeds will be monitored on surrounding roads to help inform the decision as to whether the proposal will be taken forward permanently.
		We will coordinate the timing with other works in the area to ensure that the trial is carried out to reflect normal traffic conditions as much as possible.
Impact of trial	Parking permit zones will be split	The proposal to close access between Old London Road and Sopwell Lane to vehicular traffic is part of the wider objectives of the ATF programme to make it safer and easier for cyclists and pedestrians to move around the Old London Road area. Traffic count data and monitoring suggests the route is being used as a rat-run. We want to reduce the number of unnecessary vehicles using the route, creating a 'quiet route' for cyclists and pedestrians.
		Access between Old London Road and Sopwell Road will remain in place for pedestrians and cyclists, and the emergency services would be the only vehicles able to bypass the closure. The trial will not impact access to/from properties nor the availability of on-street parking. Multiple road safety audits (RSAs) will be completed throughout the design process and following the scheme construction which assess the safety of the scheme for all highway users.
		The closure is expected to be trialled for three weeks to understand the impact it would have on the surrounding road network and for residents accessing their homes. Traffic and cycle count data and traffic speeds will be monitored on surrounding roads to help inform the decision as to whether the proposal will be taken forward permanently.
		We will coordinate the timing with other works in the area to ensure that the trial is carried out to reflect normal traffic conditions as much as possible.
Impact of trial	Increase traffic on other roads	The proposal to close access between Old London Road and Sopwell Lane to vehicular traffic is part of the wider objectives of the ATF programme to make it safer and easier

Theme	Nature of comments received	Hertfordshire County Council response
	received	for cyclists and pedestrians to move around the Old London Road area. Traffic count data and monitoring suggests the route is being used as a rat-run. We want to reduce the number of unnecessary vehicles using the route, creating a 'quiet route' for cyclists and pedestrians.
		Access between Old London Road and Sopwell Road will remain in place for pedestrians and cyclists, and the emergency services would be the only vehicles able to bypass the closure. The trial will not impact access to/from properties nor the availability of on-street parking. Multiple road safety audits (RSAs) will be completed throughout the design process and following the scheme construction which assess the safety of the scheme for all highway users.
		The closure is expected to be trialled for three weeks to understand the impact it would have on the surrounding road network and for residents accessing their homes. Traffic and cycle count data and traffic speeds will be monitored on surrounding roads to help inform the decision as to whether the proposal will be taken forward permanently.
		We will coordinate the timing with other works in the area to ensure that the trial is carried out to reflect normal traffic conditions as much as possible.

# **Approach Road**

Table 40 Responses to the most frequently occurring codes (Approach Rd)

Theme	Nature of	Hertfordshire County Council response	
THEITIE	comments received	nertiorusime County Countii response	
Design	Should be more	With the proximity of the existing crossing on London	
comment /	pedestrian crossings	Road and the expected impact on traffic flows,	
suggestion	on Old London Road	another crossing near the junction with Approach	
	by Approach Road	Road would not be suitable.	
Design	Remove double	Double yellow lines are installed for safety reasons	
comment /	yellow lines on	and to ensure that drivers and cyclists have adequate	
suggestion	corner of Approach	visibility at the junction.	
	Road		
Oppose	Parking is already	In order to provide a safe solution at the Approach	
parking	difficult, and removal	Road / London Road junction, two parking spaces	
removal	of spaces will make	need to be removed. This will allow greater visibility	
	it worse	for pedestrians, cyclists, and drivers where the roads	
		meet, and provide a safe connection between the	
		three roads and the Alban Way.	
Changes not	Pedestrians and	The scheme aims to connect local cycle routes, and	
needed	cyclists would not	this is a safe route to follow, rather the busy London	
	use this route	Road. Other options have been examined but traffic	
		monitoring and safety audits suggest that the Old	
		London Road/Approach Road route is safer than	
		other routes in the vicinity.	

# 13.7. Stratford Way junction, Watford

Table 41 Responses to the most frequently occurring codes (Stratford Way)

Theme	Nature of comments	Hertfordshire County Council
THEIHE	received	response
Congestion	Reduction to one lane on Stratford Way will cause congestion	Taking into consideration the consultation responses, this scheme will no longer be taken forward.
Congestion	The proposed measures will only make congestion worse	Taking into consideration the consultation responses, this scheme will no longer be taken forward.
Congestion	Removal of bus layby will impact traffic flow as buses will block road at stops	Taking into consideration the consultation responses, this scheme will no longer be taken forward.
Safety	The design is not safe	Taking into consideration the consultation responses, this scheme will no longer be taken forward.
Safety	Scheme could increase chances of accidents at the junction	Taking into consideration the consultation responses, this scheme will no longer be taken forward.
Design comments/suggestions	Implement no-left turn for traffic on Stratford Way onto Hempstead Road	Taking into consideration the consultation responses, this scheme will no longer be taken forward.
Design comments/suggestions	Need right turn provision for cyclists heading into Stratford Way rather than using the crossing	Taking into consideration the consultation responses, this scheme will no longer be taken forward.
Design comments/suggestions	Introduction of lower speed limits	Taking into consideration the consultation responses, this scheme will no longer be taken forward.

# 13.8. Wiggenhall Road, Watford

Table 42 Responses to the most frequently occurring codes (Wiggenhall Rd)

Theme	Nature of comments	Hertfordshire County Council response
THEITIE	received	Hertiorusilire County Council response
Oppose shared use	Shared space as	In accordance with the Local Transport
	dangerous for	Note (LTN 1/20), the government standard
	pedestrians	on shared paths for both pedestrians and
		cyclists states they are deemed an
		acceptable solution where demand is less
		than 300 pedestrians per hour. The
		proposed shared facility would connect into existing shared paths on either side of
		Wiggenhall Road. There is insufficient space available to provide a segregated
		facility.
Oppose shared use	Shared use path	In accordance with the Local Transport
Oppose shared use	should be segregated	Note (LTN 1/20), the government standard
	Should be segregated	on shared paths for both pedestrians and
		cyclists states they are deemed an
		acceptable solution where demand is less
		than 300 pedestrians per hour. The
		proposed shared facility would connect into
		existing shared paths on either side of
		Wiggenhall Road. There is insufficient
		space available to provide a segregated
		facility.
Design	Toucan crossing	Toucan crossings are designed as a shared
comment/suggestion	should be	space for both pedestrians and cyclists to
	widened/segregated	use. The existing crossing point is 3.2m-
		wide which deemed a suitable width for the
		anticipated level of demand.
Design	Remove unnecessary	The proposals will see a reduction in
comment/suggestion	signage and barriers	obstructions on the footway, addressing the
		barriers at the entrance to Riverside Park.
		The layout of the section between the
		toucan crossing and cycle way by Oxhey
		Activity Park will also be redesigned to
		ensure safe movement of cyclists and
		pedestrians.

Theme	Nature of comments received	Hertfordshire County Council response
Impact on traffic flow	Narrowing the road	The widening of the pavement and
	would cause	conversion to shared use would not make
	congestion	Wiggenhall Road any narrower than the
		current temporary arrangement. In addition,
		we will be adding double yellows lines
		along both sides of the road to prevent on-
		street and illegal footway parking, helping to
		keep the road clear.
Impact on traffic flow	Parking restricts traffic	The proposal includes the introduction of
	flowing along route	double yellow lines along Wiggenhall Road,
		which would prevent footway parking and
		help improve traffic flow along the road. The
		parking restrictions were subject to a further
		consultation with the publication of a Traffic
		Regulation Order (TRO). No objections
		were received, and the restrictions will be
		included within the scheme.

# 13.9. Bridge Road, Welwyn Garden City

Table 43 Responses to the most frequently occurring codes (Bridge Rd)

Theme	Nature of comments received	Hertfordshire County Council response
Congestion /traffic flow	received Limiting traffic to one lane causes congestion	The ATF programme provides investment in dedicated cycling and walking facilities across the county, offering more active travel choices for communities.  By encouraging more walking and cycling, particularly for shorter journeys, we can support the Sustainable Hertfordshire Strategy objectives to encourage walking and cycling over car travel resulting in reduced congestion, improved air quality and create safer, more pleasant places in
		which to live, work and do business.  The proposal will remove the temporary cycle lane in the eastbound direction travelling out of town. The creation of a permanent two-way cycle lane will mean that the single lane access towards the town centre will remain. The temporary cycle lane has been in place since Summer 2020 and no significant congestion has been experienced.
		To further understand the impact of the scheme, the removal of a traffic lane on the town centre roundabout was trialled for two weeks in January and February 2022. The results are currently being assessed.  Once the permanent scheme is in place, we will continue to monitor the impact of the
		new cycle lanes on traffic flow.
Congestion /traffic flow	Idling vehicles stuck in traffic will cause air pollution	The ATF programme provides investment in dedicated cycling and walking facilities across the county, offering more active travel choices for communities.

Theme	Nature of comments received	Hertfordshire County Council response
		By encouraging more walking and cycling, particularly for shorter journeys, we can support the Sustainable Hertfordshire Strategy objectives to encourage walking and cycling over car travel resulting in reduced congestion, improved air quality and create safer, more pleasant places in which to live, work and do business.
		The proposal will remove the temporary cycle lane in the eastbound direction travelling out of town. The creation of a permanent two-way cycle lane will mean that the single lane access towards the town centre will remain. The temporary cycle lane has been in place since Summer 2020 and no significant congestion has been experienced.
		To further understand the impact of the scheme, the removal of a traffic lane on the town centre roundabout was trialled for two weeks in January and February 2022. The results are currently being assessed.
		Once the permanent scheme is in place, we will continue to monitor the impact of the new cycle lanes on traffic flow.
Onward connection	The route is too short to encourage cycling	At its eastbound end, the scheme will link into the existing cycle facility along Broadwater Road and Bessemer Road with onward connections to Route 12 of the National Cycle Network.  The scheme will also link into the improvements completed in December 2021 through Stonehills providing cycle access into the heart of the town centre.

Theme	Nature of comments received	Hertfordshire County Council response
Onward connection	Does not connect	At its eastbound end, the scheme will link into the existing cycle facility along Broadwater Road and Bessemer Road with onward connections to Route 12 of the National Cycle Network.  The scheme will also link into the improvements completed in December 2021 through Stonehills providing cycle access into the heart of the town centre.
Onward connection	Connections at the Broadwater Road junction should be improved	The Broadwater Road junction is outside the scope of this scheme; however, the proposal does include a shared provision between the new cycle lanes which would connect to the existing facility along Broadwater Road / Bessemer Road.  The centre island across Bridge Road on the existing shared use cycle path was widened to benefit cyclists when the temporary cycle lanes were installed.  We would hope to improve the cycling provision around to the junction subject to further funding, so these comments have been passed onto the relevant team in the council to help inform future developments.
Design comment/ suggestion	Crossing at Waitrose should be wider and easier for cyclists to use	There is limited width available at the western end of Bridge Road, and with the current traffic volumes, it provides limited additional space to widen the staggered crossing.  The staggered crossing at the western end of Bridge Road is a puffin crossing for pedestrians only, and we are not planning on making any changes to it. The crossing needs to remain staggered for the safety of the pedestrians using it, and there is very little width to improve it.

Theme	Nature of comments received	Hertfordshire County Council response
		Having a two-way cycle lane on the southern side of the road allows us to provide a better connection to the town centre than the current arrangement.
Design comment/ suggestion	Pavement should be shared use	In line with government guidance on cycle lanes (LTN 1/20) and the council's Local Transport Plan (LTP4), we aim to provide separate facilities for pedestrians and cyclists where possible and the space allows. Evidence from across the UK indicates that people will only consider taking up cycling if they have a safe, protected space away from vehicles. By introducing more facilities and improving the ones already in place, cycling becomes a safer and easier option for travel.  Shared use paths would not be suitable on Bridge Road, due to the speed of vehicles and the number of cyclists using the route.
Design comment/ suggestion	Good to have some parking for cyclists	Cycle parking has been included in the recent improvement works in Stonehills. We will provide additional parking facilities as part of this scheme when it is constructed.
Design comment/ suggestion	Should be one-way cycle lanes on both sides of the road	A two-way cycle lane on the southern side of Bridge Road allows us to provide a better connection into the town centre than the current arrangement.
Safety of the design	There is conflict with pedestrians and cyclists at Osborn Way	Taking into consideration the consultation responses, the design has been revised to provide a toucan crossing for pedestrians and cyclists over Osborn Way. Cyclists will use the signal-controlled crossing point at the same time as pedestrians, providing access between the cycle lane and Stonehills. This provides a more standard arrangement than the one proposed during the consultation.

Theme	Nature of comments received	Hertfordshire County Council response
		Cyclists and pedestrians will now enter a shared use space on the northern footway of Osborn Way.
Safety of the design	How do cyclists access the roundabout	This scheme is the first stage of longer-term aspirations to provide a high-quality sustainable transport route along Bridge Road, and subject to funding, further improvements are planned at the roundabout for cyclists to improve these movements.  Cyclists who wish to use the roundabout will need to use the general traffic lane to access the roundabout.  Multiple road safety audits (RSAs) will be completed throughout the design process and following the scheme construction which assess the safety of the scheme for all highway users.

# 13.10. Digswell Park Road, Welwyn Garden City

Table 44 Responses to the most frequently occurring codes (Digswell Park Rd)

	Nature of comments	L. (C. L. C.
Theme	received	Hertfordshire County Council response
Design comment /	Additional bollards	Further bollards cannot be introduced on
suggestion	are needed	Digswell Park Road near the western end,
		as access is required at all times to the
		fields either the side of the road. We will
		introduce more signage at Bessemer Road /
		Hertford Road junctions to warn vehicles
		there is no through route. We expect with
		time, those travelling around the area will
		become more familiar with the closure
		helping to minimise the occurrence of
		vehicles incorrectly using the route.
Design comment /	More signage	We will introduce more signage at
suggestion	preventing car access	Bessemer Road / Hertford Road junctions to
		warn vehicles there is no through route and
		indicate that only pedestrians and cyclists
		have access. The existing signs will be
		rationalised and relocated to warn drivers
		further in advance of the junction. We
		expect with time, those travelling around the
		area will become more familiar with the
		closure helping to minimise the occurrence
		of vehicles incorrectly using the route.
Design comment /	Improve pavements	We will make improvements to the
suggestion	on Hertford Road	pavement by the new crossing point.
		However, further changes are outside the
		scope of the project.
Design comment /	Crossing provision at	Taking into consideration the consultation
suggestion	Hertford Road should	responses, the proposal for the crossing at
	be for cyclists as well	Hertford Road has been redesigned and
		reconsulted upon in December 2021.
		The footways will be widened and converted
		to shared use on either side of the crossing
		point to facilitate access. As the paths will
		be shared use, a widened zebra crossing
		will be installed for pedestrians and cyclists

Theme	Nature of comments received	Hertfordshire County Council response
		to use, just south of the Hertford Road / Digswell Park Road junction.
Introduction of toucan crossing	Current crossing is sufficient	Vehicles can reach speeds above 30mph on Bessemer Road, and with the increase in the number of pedestrians and cyclists on Digswell Park Road, the proposed crossing point on Bessemer Road will provide a safer crossing point.
		We are proposing a signalised crossing for both pedestrians and cyclists on the desire line from those entering/exiting Digswell Park Road to prevent them from crossing at an unsafe location. We will work with the signalling team to ensure the signals at the two crossing points are synced to prevent any adverse impact on traffic flow.
		The new signal crossing should help cars turn out of Knightsfield by slowing traffic down and offering time and opportunity to exit the junction. Once in place, we will monitor the impact of the new crossing on traffic flow.
Introduction of toucan crossing	Crossing is close to another crossing	Vehicles can reach speeds above 30mph on Bessemer Road, and with the increase in the number of pedestrians and cyclists on Digswell Park Road, the proposed crossing point on Bessemer Road will provide a safer crossing point.
		We are proposing a signalised crossing for both pedestrians and cyclists on the desire line from those entering/exiting Digswell Park Road to prevent them from crossing at an unsafe location. We will work with the signalling team to ensure the signals at the two crossing points are synced to prevent any adverse impact on traffic flow.

Theme	Nature of comments received	Hertfordshire County Council response
		The new signal crossing should help cars turn out of Knightsfield by slowing traffic down and offering time and opportunity to exit the junction. Once in place, we will monitor the impact of the new crossing on traffic flow.
Introduction of toucan crossing	Crossing would make turning out of Knightsfield junction worse	Vehicles can reach speeds above 30mph on Bessemer Road, and with the increase in the number of pedestrians and cyclists on Digswell Park Road, the proposed crossing point on Bessemer Road will provide a safer crossing point.
		We are proposing a signalised crossing for both pedestrians and cyclists on the desire line from those entering/exiting Digswell Park Road to prevent them from crossing at an unsafe location. We will work with the signalling team to ensure the signals at the two crossing points are synced to prevent any adverse impact on traffic flow.
		The new signal crossing should help cars turn out of Knightsfield by slowing traffic down and offering time and opportunity to exit the junction. Once in place, we will monitor the impact of the new crossing on traffic flow.
Congestion	Closure of road will cause more traffic on surrounding roads	The closure has been in place as part of the Emergency Active Travel Fund programme, implemented in response to the pandemic since September 2020. Monitoring has shown there has been minimal impact on congestion on surrounding roads as a result of the closure.
		We do not envisage the new toucan crossing to impact traffic flow, but it will be assessed to ensure delays are not severe.

Theme	Nature of comments received	Hertfordshire County Council response
Congestion	New signal-controlled crossing on Bessemer Road would worsen traffic flow	The closure has been in place as part of the Emergency Active Travel Fund programme, implemented in response to the pandemic since September 2020. Monitoring has shown there has been minimal impact on congestion on surrounding roads as a result of the closure.
		We do not envisage the new toucan crossing to impact traffic flow, but it will be assessed to ensure delays are not severe.
Traffic calming	Disagree with new speed bumps on Hertford Road	Speed reducing features are required to help manage adherence to the 30mph speed limit. Surveys show that speed humps are an affective traffic control measure to help reduce speeds.
		The speed humps will encourage lower speeds, make the route safer for both pedestrians and cyclists, and those using the crossing point. Humps will be designed in accordance with guidance and standards in the final design.
Traffic calming	Why is the speed limit being reduced	Through-access for vehicles along Digswell Park Road will be prevented by the permanent installation of bollards, however access must be maintained from Bessemer Road for residents using the fields and properties. The road is currently national speed limit and we are proposing a reduction to 20mph so that any vehicles using Digswell Park Road for access are travelling at lower speeds, ensuring safety for pedestrian and cyclist use.
Traffic calming	Improvements are needed by roundabout with Station Road	These suggestions are outside the scope of the proposal; however, they have been noted and passed onto the relevant team in the council to help inform future developments.

#### 14 SUMMARY AND NEXT STEPS

## 14.1. Feedback summary

- 14.1.1. During the consultation period more than 1,000 responses were received across the eight proposals. This was fewer than the initial engagement exercise, but the level of interest has remained high.
- 14.1.2. Analysis of the responses shows that most of the proposals were supported by participants. Stratford Way was the only scheme out of the eight that did not receive over 50% agreement. Digswell Park Road (88%) and Wiggenhall Road (76%) were the two schemes most strongly agreed with.
- 14.1.3. The results did demonstrate an element of polarisation, especially when participants were asked about the key features of the designs. Across all schemes there was often an even, or close to even split on attitudes, indicating a number of strong views either way. This is also noted from the overall opinions on the proposals, where agreement levels across the schemes sat around 50-60%.
- 14.1.4. From the free text responses received, certain issues were opposed across all of the proposals, including themes related to the loss of/changes to parking provision, changes to road access, and any perceived negative impact on traffic flow. However, it is noted that the 'general support' code description was included in the top six themes for every proposal, indicating that although particular elements of design features may not be agreed with, attitudes are seemingly supportive towards investing in cycling and walking infrastructure across Hertfordshire.

# 14.2. Next steps

- 14.2.1. All comments received during the consultation will be considered to help inform decision making on the next steps for each of the proposals. A summary of results will be put into a paper presented to the Highways & Environment Cabinet Panel to agree next steps for the proposals.
- 14.2.2. Once a decision has been made, further statutory processes may be necessary such as the publication of Traffic Management Orders. These will be published on the council's website.
- 14.2.3. Subject to outcome of consultation and final decisions on how the schemes will progress, works are intended to begin in Spring 2022.

# **15 APPENDICES**

## Appendix 1 – Approach to engagement and public consultation

# HERTFORDSHIRE COUNTY COUNCIL: ACTIVE TRAVEL FUNDING TRANCHE 2 APPROACH TO ENGAGEMENT AND PUBLIC CONSULTATION

#### **DECEMBER 2020**

#### PURPOSE OF THIS DOCUMENT

This document sets out Hertfordshire County Council's plans to give stakeholders and the local community the opportunity to shape the development of Active Travel Fund Tranche 2 projects.

#### ABOUT THE ACTIVE TRAVEL FUND

In May 2020, the Secretary of State for Transport announced a £250 million Emergency Active Travel Fund (EATF) to support the introduction of traffic calming measures, wider pavements and more cycle lanes to facilitate social distancing within town and city centres in response to the Covid-19 pandemic. The two key aims of the funding were to:

- enable more people to walk and cycle where possible
- support safe social distancing in areas where people congregate, e.g. town centres,
   high streets, transport hubs or bus stops.

At Hertfordshire County Council, we received EATF Tranche 1 funding from the Department of Transport (DfT) in July 2020, which has enabled us to temporarily reallocate road space to walking and cycling. As well as supporting social distancing requirements in high footfall areas such as high streets and town centres, the works also included the implementation of new protected temporary cycle lanes, additional cycle parking at key locations and improved maintenance across the cycle network. We set up an online survey to gauge opinion on these measures and to help inform future investment decisions.

The Government subsequently announced a second round of funding and invited applications from local authorities, for projects that would give people more opportunities to choose walking and cycling for their day-to-day journeys. The types of measures the funding is designed to support include low-traffic neighbourhoods, where residential side streets are closed to through traffic to stop rat-running, segregated cycle lanes and pedestrian improvements.

Having reviewed a long list of more than 230 proposals where these types of improvements would be beneficial, including previously identified projects as well as suggestions made by elected representatives, the public and cycling groups, we submitted an application to government for schemes in the following locations:

- North Road, Stevenage
- Wiggenhall Road, Watford
- Cassiobury Estate, Watford
- Hempstead Road/Stratford Road Junction, Watford
- Marlborough Road, St Albans
- London Road, Buntingford
- Buncefield Lane Roundabout, Hemel Hempstead

We were successful in securing a total of £6.4m through the Active Travel Fund (ATF) Tranche 2 to take these proposals forward.

We are in the process of identifying additional projects that meet the funding criteria which we would like to seek comment upon, on the basis that they could act as substitute projects should any of the original schemes not progress, and to provide a pipeline of possible schemes if there are opportunities in future to bid for additional funding.

By encouraging more walking and cycling across the County, we can not only support the long-term aims of our <u>Local Transport Plan 4</u> but also deliver wider benefits for everyone living and working in Hertfordshire. More active travel, particularly for shorter journeys, will lead to health and wellbeing improvements for example, while also helping to tackle air quality issues. At the same time, these proposals are designed to support the local economy and help provide for future population growth by increasing local transport capacity.

#### **ENGAGEMENT AND CONSULTATION OBJECTIVES**

We will use the ATF Tranche 2 funding to deliver cycling and walking schemes which have been shaped and are supported by local communities. We will therefore focus on delivering the following engagement and consultation outcomes:

#### Raising awareness and understanding local views

Explain the rationale behind the proposals, and their benefits, to raise awareness of the improvements and encourage participation in the engagement process from a representative cross-section of communities near each of the proposals.

#### Informing designs

Initial early engagement, involving both local communities and groups who can help represent the views of wider networks, outlined in the pre-engagement section on page 3, and formal public consultation to inform detailed design work and our decision-making on the best long term-solutions for these projects, outlined on page 4.

#### **OUR APPROACH**

We plan to adopt a two-phase approach to engagement and consultation regarding the proposed ATF schemes, to ensure that local views can help influence design decisions at the earliest possible stage and communities remain engaged through the development and delivery stages.

The two phases, which are scheduled to avoid Christmas and the pre-election period ahead of the 2021 local election, are as follows:

# Early 2021: four-week period of initial early engagement to understand broad issues and views

High-level information will be presented on the principles of the schemes, and the views and suggestions that are put forward by stakeholders during this time will be used to inform more detailed proposals that will be presented in Summer 2021.

 Summer 2021: four-week formal consultation following further consideration of initial engagement responses and project development

Our formal consultation will enable better-informed decisions about the schemes that progress. We will ensure that the process is conducted in line with consultation best practice.

#### Specifically, we will:

- ensure that all consultation responses are conscientiously considered before we decide on appropriate next steps for each of the proposals
- provide sufficient information about the proposals to enable informed consideration and response
- allow adequate time for consideration and response.

More information about the two phases is included below.

#### INCLUSIVE CONSULTATION

We are keen to understand the views of all sections of the communities who may benefit from, or be affected by, our proposals. As well as planning to employ an interactive online engagement platform to capture responses, we will also seek to encourage under-represented and seldom heard groups to participate in our consultation activities.

An Equality Impact Assessment will be produced for the programme and will help inform consultation planning. We will use a variety of methods to raise awareness and encourage responses (see below for more information on communication channels), while all online information will be available in hard copy on request. These hard copy materials can also be requested in large print and other alternative formats.

#### PRE-ENGAGEMENT PLANNING

Prior to the early engagement, we will identify the key stakeholders that we will engage with through a stakeholder mapping exercise.

This will build on the insights we gathered during the delivery of the Tranche 1 funding measures, as well as existing stakeholder lists developed from previous active travel schemes.

The categories of stakeholders that will be identified include, but are not limited to:

- Local elected representatives responsible for the areas within which the proposed schemes are located or may affect, including MPs, county, district, town and parish councillors
- Residents and community groups, including active travel and accessibility groups
- Local businesses and the wider business community
- Transport operators and professional road user groups (eg Bus Operators and Royal Mail)
- Healthcare and education sectors
- Environmental bodies
- Emergency services

#### **EARLY 2021: INITIAL ENGAGEMENT**

As outlined above, our initial engagement phase will provide the opportunity to raise awareness of the proposals, as well as giving an early opportunity to provide feedback on the proposals in principle. This reduces risk to successful scheme delivery, allowing issues to be identified earlier and mitigated where appropriate prior to formal consultation.

We will use a range of channels to engage with local stakeholders and direct them online for more information:

- A postcard will be produced and distributed to local community and business stakeholders in the locality of the projects, encouraging them to visit the scheme webpage to find out more and to provide feedback. Opportunities for utilising an interactive online mapping tool are also being explored. The postcard will also include a telephone number for those without online access.
- Posters will be located in relevant local community facilities (e.g. libraries), subject to Covid-19 restrictions.
- A series of messages promoting the consultation and material available online will be posted via our social media platforms, including Twitter and Facebook.
- We will look to engage with local media.
- Potential to use Variable Message Signs (VMS) to target those who travel through the area.

The information will be made available online for a four-week period and will set out the types of improvement being considered and a broadly defined scope of the scheme. Opportunity for initial feedback to help influence the designs will be given via an online feedback form, seeking views on the principles that underpin the proposed scheme and attitudes towards potential changes to travel behaviour.

We will also undertake more targeted engagement with elected representatives and other key intermediaries during this initial period, to seek feedback and encourage these groups to help promote participation among the networks and communities that they represent.

#### **SUMMER 2021: FORMAL CONSULTATION**

Using the feedback collected from our EATF Tranche 1 survey (for those schemes initially introduced as temporary measures) and the early engagement in early 2021, we will prepare more detailed design proposals for each location ahead of the formal consultation period. This will take place in Summer 2021.

Tranche 2 Proposals: Consultation Report

Similarly to the initial engagement, the consultation will be promoted via a range of methods, including online and offline channels. The information will also be available via alternative formats, on request, to ensure that the process is inclusive and accessible to all. We will also plan to host consultation exhibitions, where visitors will be able to ask questions to the project team. These sessions will be either physical events or virtual sessions, or a combination, depending on government guidance at the time.

#### **GATHERING FEEDBACK**

Online surveys will represent the primary means of collecting responses during both stages of engagement. Questions would be used to gauge opinions and offer an opportunity to comment on aspects of the design. We are also exploring opportunities to use an interactive map to gather location-specific comments and feedback.

Letters will also be accepted during the consultation period for anyone who is unable to submit their responses online. Requests for further information or alternative formats can also be made via email or telephone.

#### **ANALYSIS AND REPORTING**

The feedback received will be carefully considered to help inform our decision making about the next stages of scheme development, including more detailed design work that may be needed. We will seek to keep participants informed about the outcomes from the consultation process via an electronic update.

#### **NEXT STEPS**

Hertfordshire County Council will consider the responses to the consultation in Summer 2021, amend the proposals if necessary and decide on next steps. Any subsequent processes that may be required, such as statutory consultation on Traffic Regulation Orders (TROs), will be confirmed at this point.

Where schemes proceed, there will be ongoing evaluation and monitoring to measure their effectiveness against key objectives, local opinion, continual engagement, and learning.

# **Appendix 2 - Example of ArcGIS StoryMap**

#### **BUNTINGFORD PROPOSALS**

# **Buntingford Proposals**

This online tool provides information on our proposed cycling and walking improvements in Buntingford as part of the Active Travel Fund.



# About the consultation

We are proposing one scheme in Buntingford:

 London Road: new shared use facility, and new and improved crossing points for people walking and cycling

#### **London Road**

We are proposing the provision of a shared use path for walking and cycling in both directions along the eastern side of Station Road/London Road, with new crossing points installed, new and improved bus stops, and reduction to existing speed limits.

Use our interactive map below to view the proposals. Indicative Cycle Network



# (1)

#### New shared use path

The existing pavement would be widened and converted to a shared use path for walking and cycling on the eastern side of the road with raised table priority crossings over side roads between Baldock Road and the A10 roundabout.

3 Hare Street Road roundabout

The mini roundabout would remain with the existing zebra crossing upgraded and a new widened zebra crossing installed over Hare Street Road.

4 Additional parking spaces

Ten additional on-street parking spaces would be provided on the eastern side of Station Road, opposite Downhall Ley.

5 Landscape planting

Some existing vegetation and trees would be removed to provide space for the shared use path, but these would be replaced by more than double the amount, supplemented by further wildflower and shrub planting along the route.

6 New crossing points

Five new zebra crossings to be installed over Station Road/London Road to better connect the neighbourhoods on either side of the main road

7 Speed limit reduction

The 30mph speed limit would be extended along Station Road and London Road in both directions.

8 Speed limit reduction

The speed limit would also be reduced to 20mph on High Street between Baldock Road and Vicarage Road in both directions

9 Aspenden Road junction realignment

Junction would be realigned with the existing central island removed, road width narrowed and dropped kerbs installed for safer crossing

10 New bus stops

New bus stops would be installed on both sides of the road near the A10 roundabout, along with a new footway on the northbound side, and a zebra

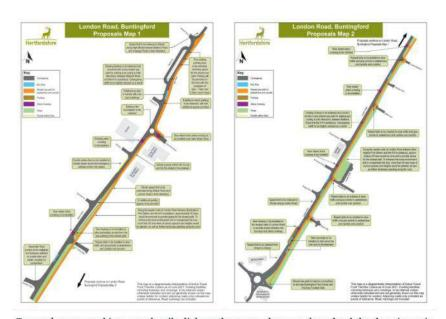
You can see how the improvements would look at the junction of London Road and Windmill Hill by moving the slider arrow right and left on the image below.

If the image below is not visible, please click on the expander arrow on the right to view.



# Maps and drawings

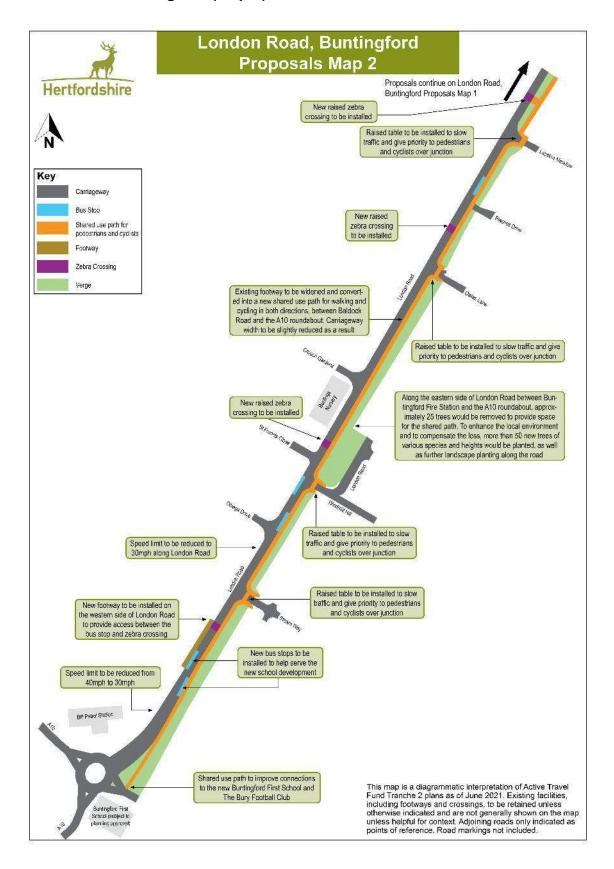
You can view and download the maps of the proposal, as well as the technical drawing here:



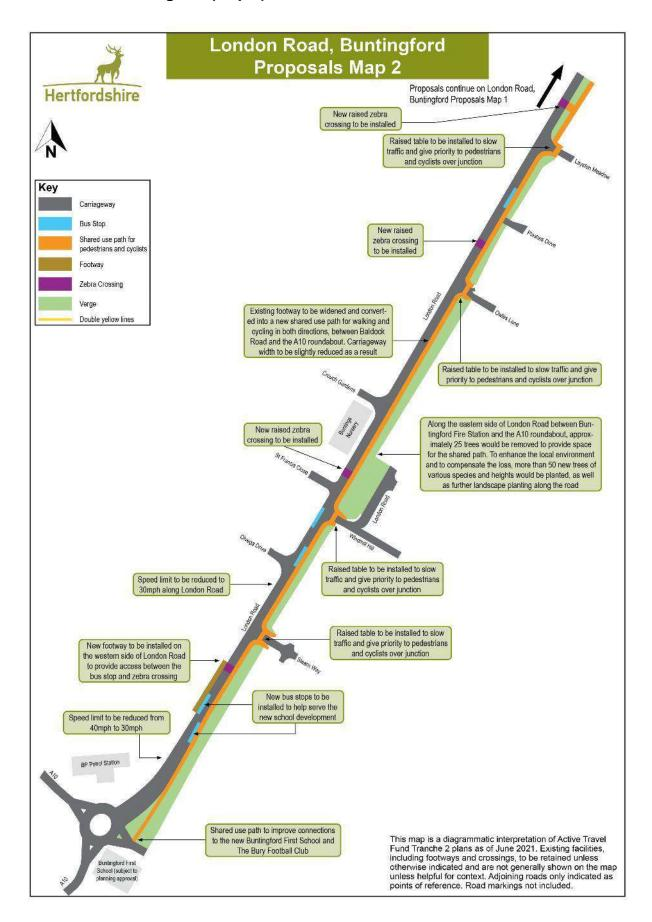
To see the proposal in more detail, click on the maps above or download the drawings via links below

# Appendix 3 - Public facing mapping

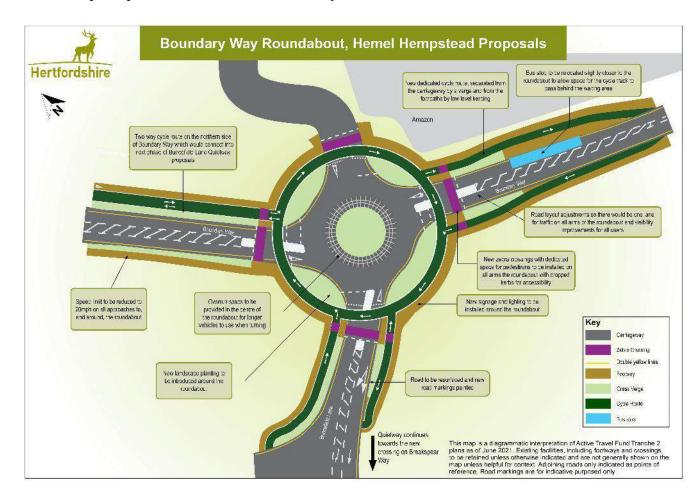
#### **London Road, Buntingford (Map 1)**



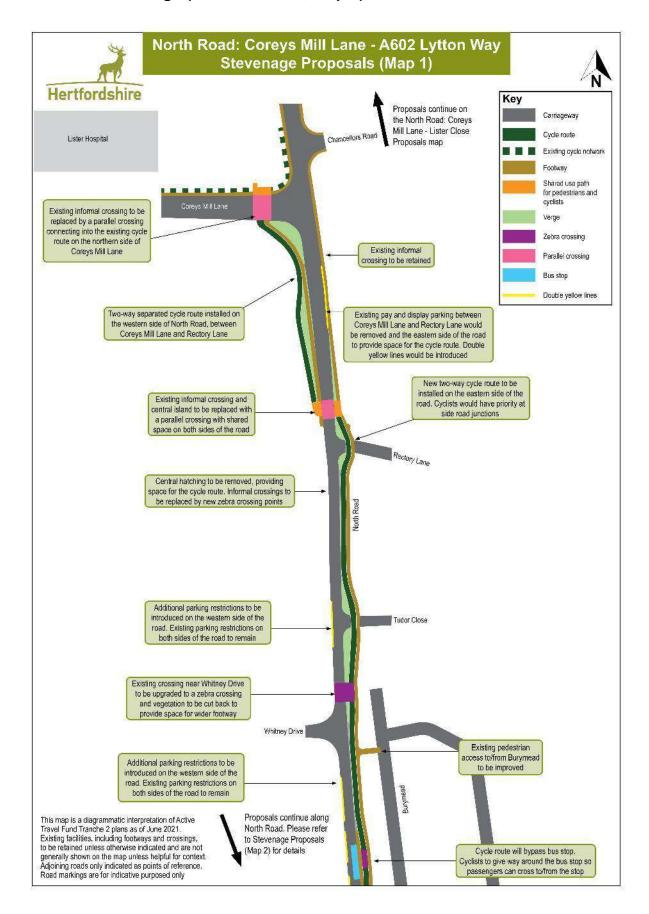
#### **London Road, Buntingford (Map 2)**



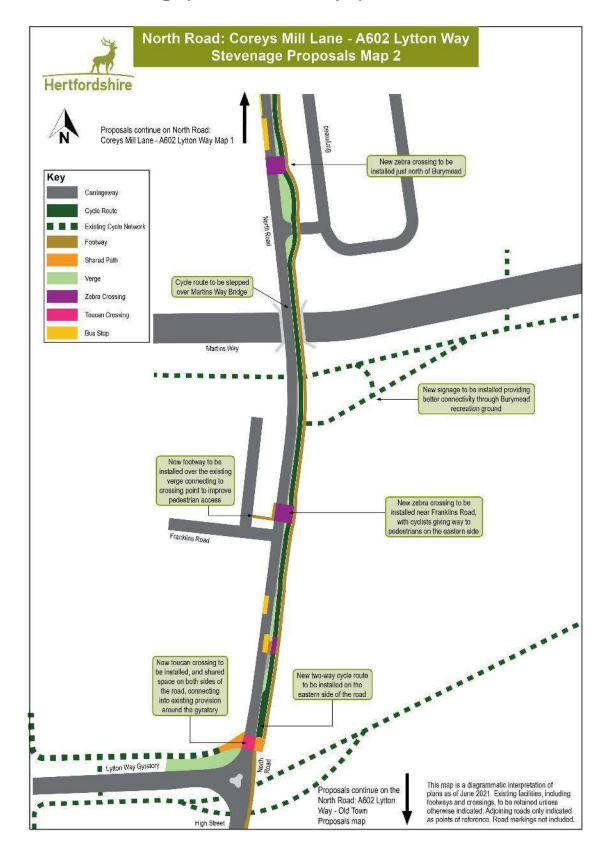
#### **Boundary Way Roundabout, Hemel Hempstead**



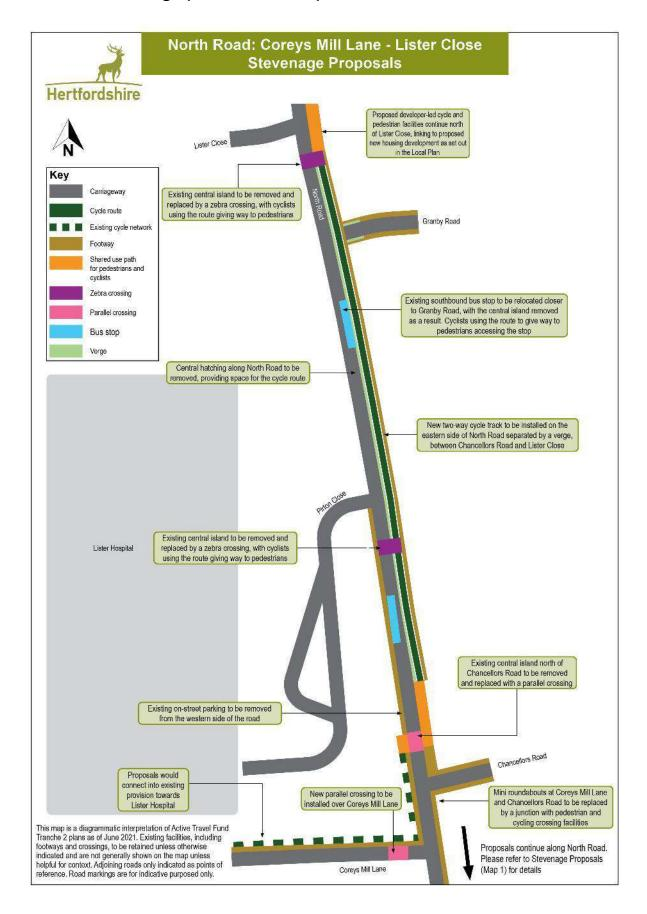
#### North Road, Stevenage (central section, map 1)



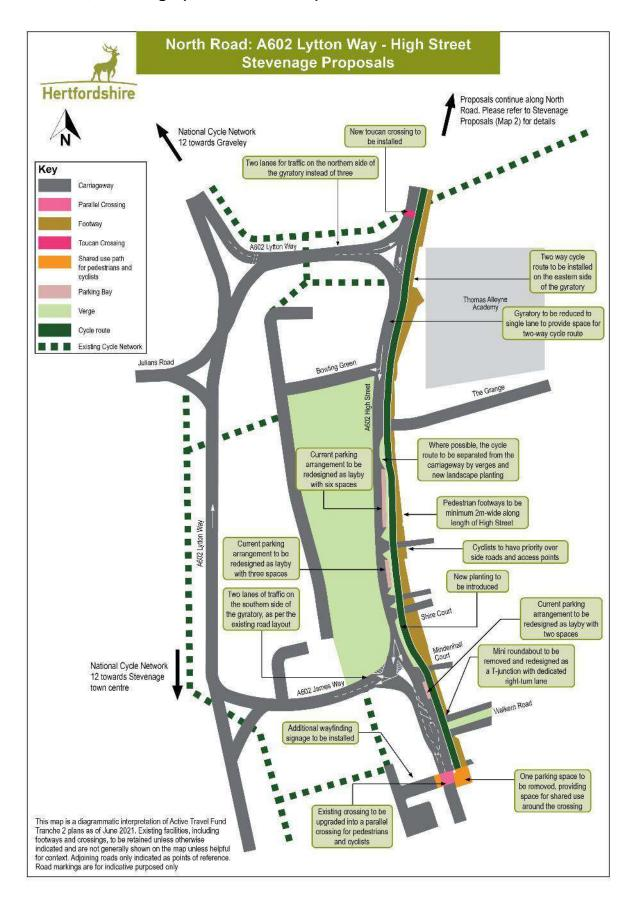
#### North Road, Stevenage (central section, map 2)



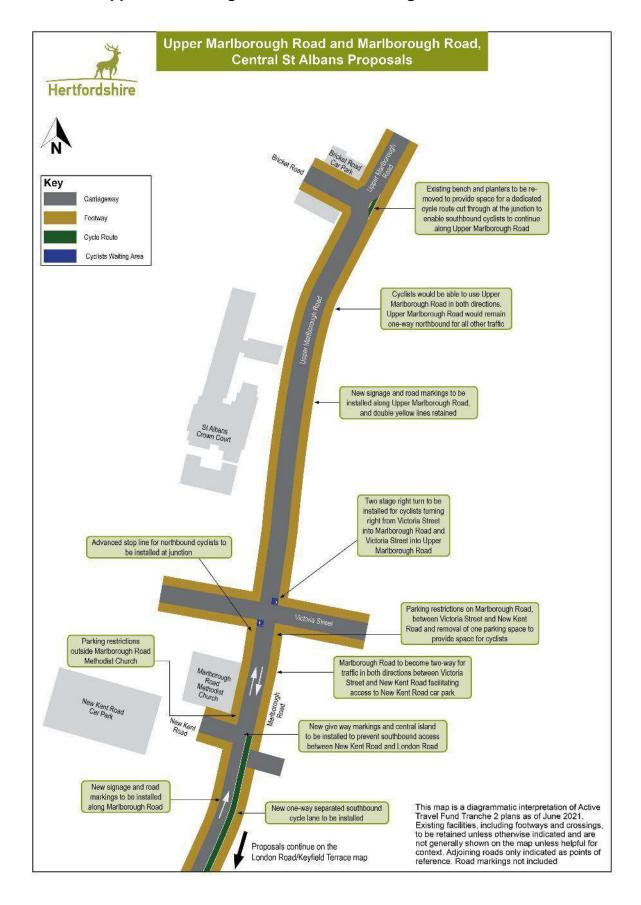
#### North Road, Stevenage (northern section)



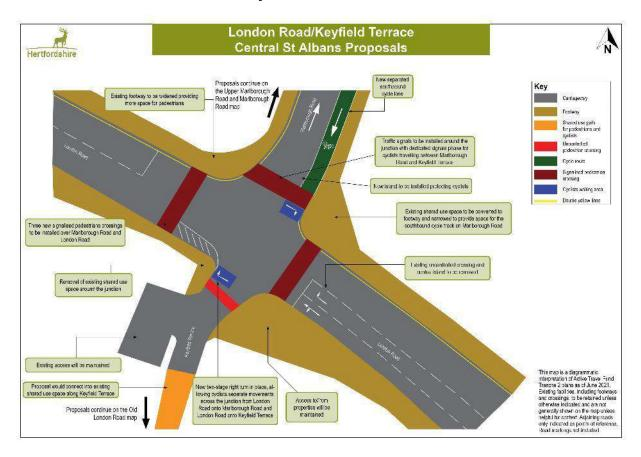
#### North Road, Stevenage (southern section)



## St Albans - Upper Marlborough Road and Marlborough Road



## St Albans - London Road / Keyfield Terrace



## St Albans - Old London Road



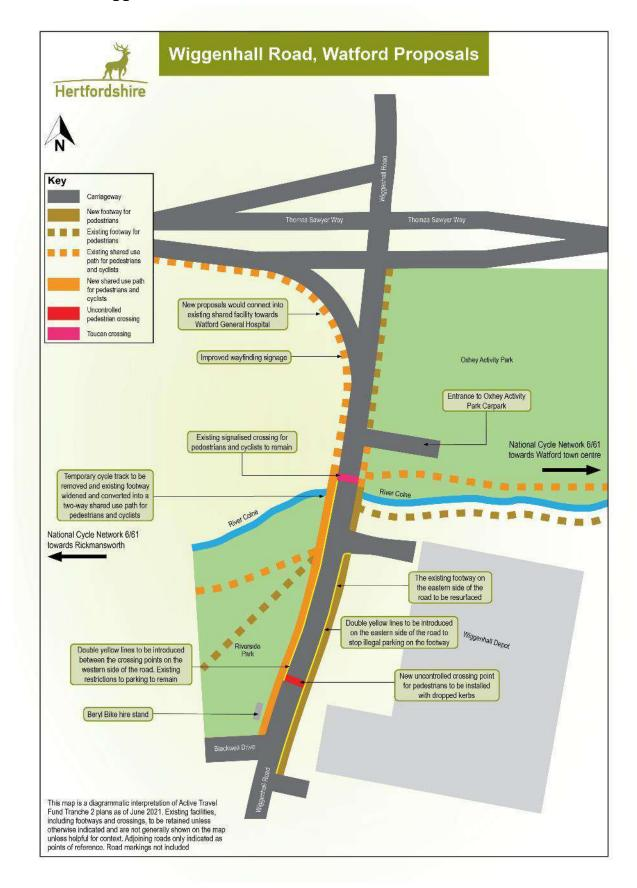
# St Albans - Approach Road



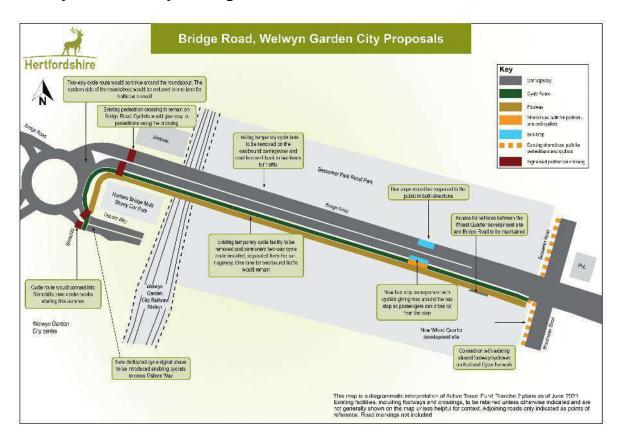
# Watford - Stratford Way junction



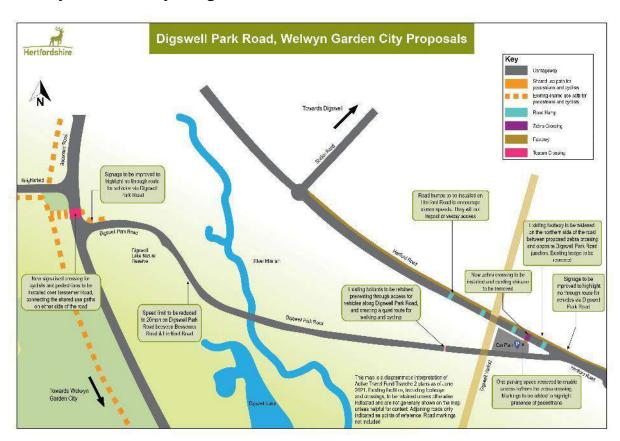
# Watford - Wiggenhall Road



# Welwyn Garden City - Bridge Road



# Welwyn Garden City - Digswell Park Road



# Appendix 4 – Example letter to MPs

To: Daisy Cooper MP (St Albans)



Highways Service
Hertfordshire County Council
County Hall
Pegs Lane
Hertford, Herts SG13 8DF
www.hertfordshire.gov.uk

Email: ATFConsultation@hertfordshire.gov.uk

**Ref:** Active Travel Fund

**Date:** 1 July 2021

Daisy Cooper MP By email

Dear Daisy Cooper,

## **Hertfordshire County Council – Active Travel Fund Consultation**

I am writing to inform you that the County Council is today starting public consultation on proposed cycling and walking improvements schemes across Hertfordshire. The consultation is open until **30 July 2021**. These schemes form part of the County Council's Active Travel Fund programme which secured £6.4mn from the government in November 2020.

As you might remember, earlier this year we ran a four-week engagement exercise in order to gather initial feedback and understand public opinion on our draft proposals. These comments have helped inform the more detailed design proposals upon which we are now consulting. Eight schemes in six towns (Buntingford, Hemel Hempstead, St Albans, Stevenage, Watford & Welwyn Garden City) are part of the consultation process with the scheme(s) within your constituency listed below. More information is available at

<u>www.hertfordshire.gov.uk/activetravelfund</u> . A report on the feedback received during the initial engagement phase is also available from the same webpage.

• **Central St Albans** - We are proposing a new dedicated route for cyclists, with changes to traffic flows, better crossing points and junction redesigns to improve both north-south and east-west access through Central St Albans for both pedestrians and cyclists.

We will be using a variety of methods to encourage participation in the consultation including postcard delivery, use of social media channels and local press. We are encouraging people to share their views on the proposals via a short online survey accessible at the aforementioned website address.

We would be grateful for any support you could offer in promoting the consultation locally as well as providing any feedback you may have.

If you require any further information about the proposals or would like to discuss the consultation in greater detail, then please do not hesitate to get in touch.

Yours sincerely,

Mark Kemp

Director of Environment and Infrastructure,

Hertfordshire County Council

on behalf of ATF Consultation

# Appendix 5 - Stakeholder email

From: <a href="mailto:</a> <a

Sent: 01 July 2021 15:43

Subject: Active Travel Fund Consultation now live - Share your views

Good Afternoon,

I am writing to let you know that the public consultation on our Active Travel Fund schemes is now open. We are asking for you to share your views on the cycling and walking improvements proposed in eight locations across six towns in the county.

Hertfordshire was awarded £6.4million in November 2020 from the Department for Transport as part of the Active Travel Fund which supports local authorities to create safer, easier to use spaces for those who walk and cycle.

To understand public opinion on our initial ideas, we held a four-week engagement exercise in Spring 2021 and we have used these comments to help inform our design work.

We are now ready to share our more detailed proposals across six towns in the county and find out your views on the following eight schemes:

London Road, Buntingford
Boundary Way Roundabout, Hemel Hempstead
Central St Albans
North Road, Stevenage
Stratford Way junction, Watford
Wiggenhall Road, Watford
Bridge Road, Welwyn Garden City
Digswell Park Road, Welwyn Garden City

We are keen to ensure as much participation as possible through this consultation exercise, so we ask if you can help us raise awareness by sharing this information with your contacts and networks so we can obtain as many responses as possible.

The consultation is open, and you can share your views until Friday 30 July 2021.

For information on the proposals, including maps of the changes and the feedback survey, please visit: www.hertfordshire.gov.uk/activetravelfund

Printed copies of the proposals are available on request, please email this address or telephone 0300 123 4047.

Regards,



Active Travel Fund Team

County Hall, Pegs Lane, Hertford, SG13 8DE, Postal Point: CHN115 T: 0300 123 4047

E: ATFConsultation@hertfordshire.gov.uk



# Appendix 6 - List of schools

Areas	School		
Welwyn Garden City	Knightsfield, School for the Deaf		
Welwyn Garden City	Monks Walk, Secondary		
Welwyn Garden City	Homerswood Primary		
Welwyn Garden City	Harwood Hill Junior		
Welwyn Garden City	St Johns C of E		
Welwyn Garden City	Ridgeway Academy, Secondary		
Welwyn Garden City	Holywell Primary		
Welwyn Garden City	Our Lady Catholic Primary		
Watford	Watford Grammar Girls, Secondary		
Watford	Bromet Primary		
Watford	Central Primary		
Watford	Lanchester Community Free School		
St Albans	Loreto College		
St Albans	St Peters School		
St Albans	Verulam School		
St Albans	Maple Primary School		
St Albans	Bernards Heath Infants School		
St Albans	Oakwood Primary		
St Albans	Beaumount School		
Stevenage	Thomas Alleyne Academy		
Stevenage	John Henry Newman School		
Stevenage	Barclay School		
Stevenage	Almond Hill Junior		
Buntingford	Freeman College		
Buntingford	Layston C o E First School		
Buntingford	Edwinstree CoE Middle School		
Buntingford	Millfield First School		
Hertford	Sele School		
Hertford	St Josephs Catholic School		
Hertford	Mill Mead Primary school		

Areas	School
Hertford	Hollybush Primary
Hertford	Hertford Saint Andrew

# **Appendix 7 - Buntingford Town Council Presentation**

# London Road ATF Project Presentation to Buntingford Town Council

23 July 2021

www.hertfordshire.gov.uk



# Hertfordshire County Council Active Travel Fund

Help us improve walking and cycling in Buntingford



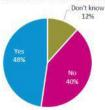
www.hertfordshire.gov.uk



# Initial Engagement - 16 Feb to 16 Mar 2021

Town	Number of completed surveys	Number of surveys completed on behalf of an organisation*	Number of comments left on StoryMap	Total number of visits to StoryMap	Number of unique visits to StoryMap
Buntingford	283	8	150	1,000	834

Do you support the cycling and walking improvement measures outlined in the scheme for London Road?



- 135 of 283 respondents (48%) supported the cycling improvement measures.
- 115 respondents (40%) did not support the proposals, while 33 respondents (12%) answered 'Don't know'

www.hertfordshire.gov.uk

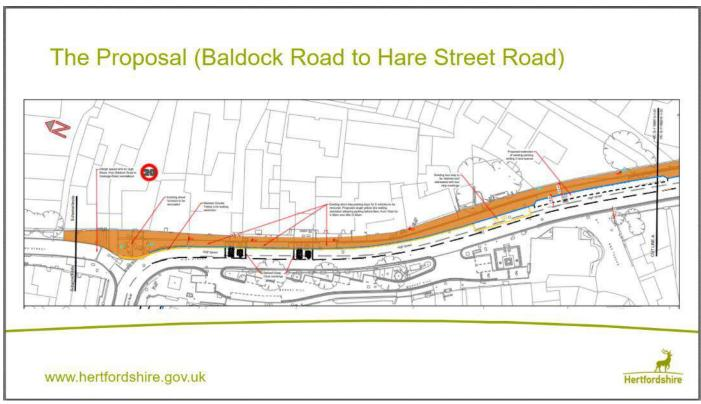


# Active Travel Fund Consultation - 1st to 30th July 2021



www.hertfordshire.gov.uk





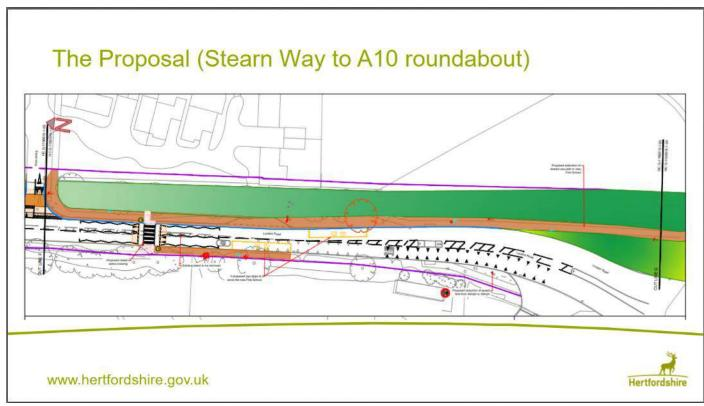


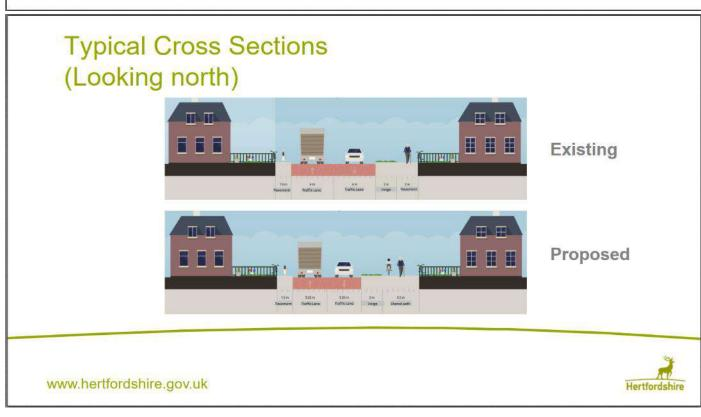




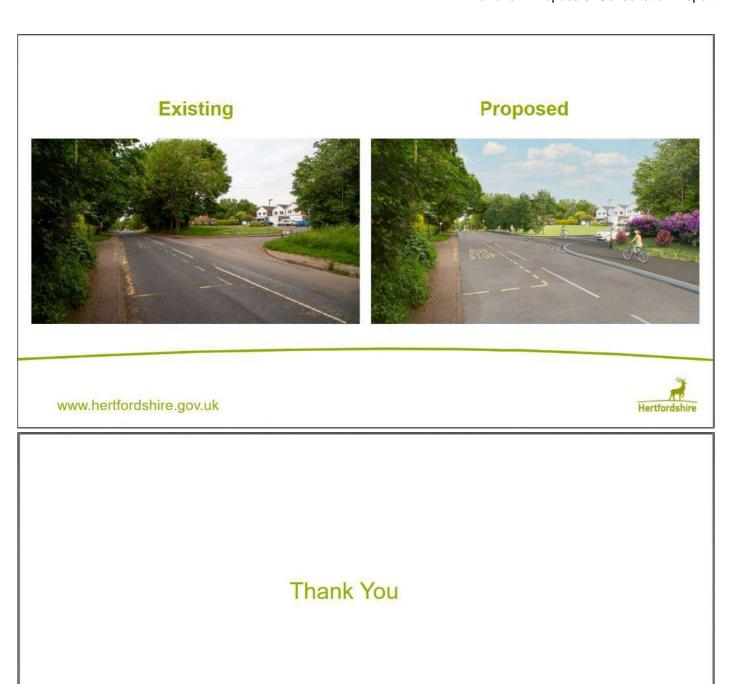








www.hertfordshire.gov.uk



Hertfordshire

# Appendix 8 - Postcards and distribution areas

# London Road, Buntingford

# Share your views

Hertfordshire County Council has secured Government funding to improve cycling and walking across the county.

Earlier this year, we invited comments on our initial ideas for Buntingford. These comments have helped design development and we are now keen to understand your thoughts on more specific proposals.

Please take the opportunity to share your views and help shape the improvements in your area.











Scan me to find out more or head to:

#### hertfordshire.gov.uk/activetravelfund

The Occupier

<<A>>> <<B>>

<<C>>

<<D>>>

<<E>>

<<F>>> <<G>>>

<<H>>>



# Share your views

We are consulting on proposed cycling and walking improvements in your local area:

London Road - new shared use facility, and new and improved crossing points for people walking and cycling along Station Road/London Road, with lower speed limits

Find out more about these and other proposals across the county, and have your say, at:

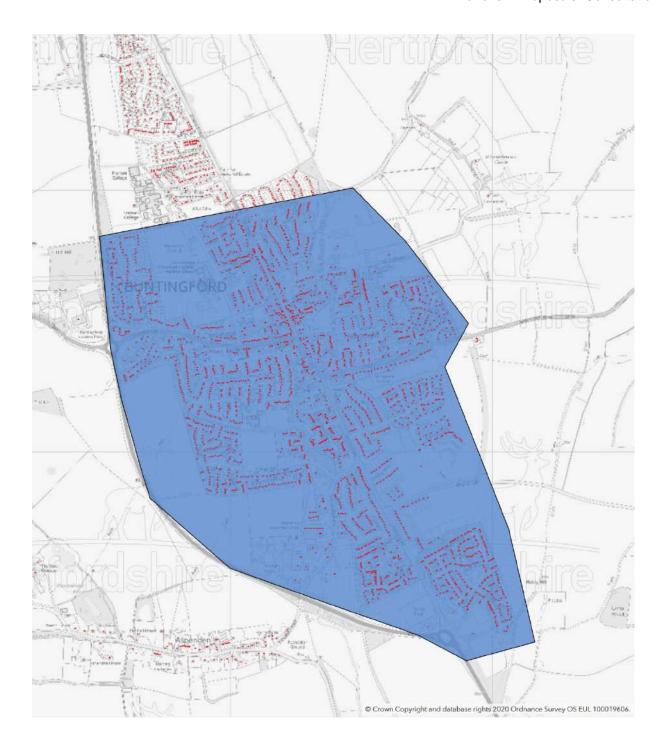
#### hertfordshire.gov.uk/activetravelfund

Your feedback will be vital in helping to decide how schemes are developed further.

The consultation is open until 30 July 2021

For information in alternative formats, please contact us: Fmail:





## **Boundary Way Roundabout, Hemel Hempstead**

# Share your views

Hertfordshire County Council has secured Government funding to improve cycling and walking across the county.

Earlier this year, we invited comments on our initial ideas for Hemel Hempstead. These comments have helped design development and we are now keen to understand your thoughts on more specific proposals.

Please take the opportunity to share your views and help shape the improvements in your area.











Scan me to find out more or head to:

#### hertfordshire.gov.uk/activetravelfund

The Occupier

<<A>>>

<<B>>

<<C>>>

<<D>> <<E>>

<<F>>>

<<G>>>

<<H>>>



# Share your views

We are consulting on proposed cycling and walking improvements in your local area:

**Boundary Way Roundabout** – improvements to provide a pedestrian and cyclist friendly roundabout, as part of the Buncefield Lane Quietway project

Find out more about these and other proposals across the county, and have your say, at:

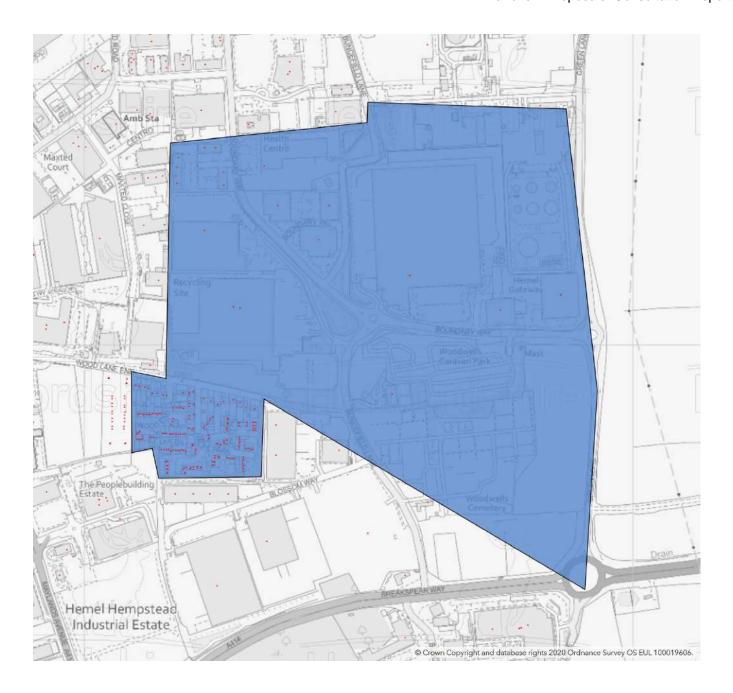
#### hertfordshire.gov.uk/activetravelfund

Your feedback will be vital in helping to decide how schemes are developed further.

The consultation is open until 30 July 2021

For information in alternative formats, please contact us: Email:





#### Central St Albans

# Share your views

Hertfordshire County Council has secured Government funding to improve cycling and walking across the county.

Earlier this year, we invited comments on our initial ideas for St Albans. These comments have helped design development and we are now keen to understand your thoughts on more specific proposals.

Please take the opportunity to share your views and help shape the improvements in your area.











Scan me to find out more or head to:

#### hertfordshire.gov.uk/activetravelfund

The Occupier

<<A>>> <<B>>

<<C>>> <<D>>>

<<E>>>

<<F>>>

<<G>>>

<<H>>>



# Share your views

We are consulting on proposed cycling and walking improvements in your local area:

Upper Marlborough Road and Marlborough Road: dedicated space for cyclists and changes to traffic flows to improve southbound access

London Road - Keyfield Terrace: junction redesign with dedicated space for cyclists to cross and new crossings for pedestrians

Old London Road: new crossings and improved cycling infrastructure for east-west access

Approach Road: dedicated space for cyclists linking to local routes

Find out more about these and other proposals across the county, and have your say, at:

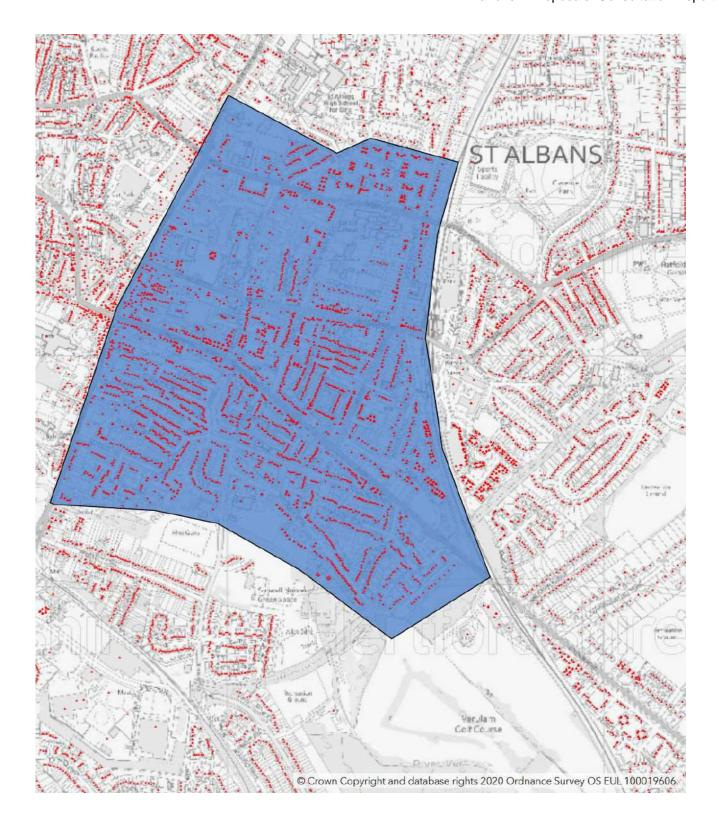
#### hertfordshire.gov.uk/activetravelfund

Your feedback will be vital in helping to decide how schemes are developed further.

The consultation is open until 30 July 2021

For information in alternative formats, please contact us: Email:





## North Road, Stevenage

# Share your views

Hertfordshire County Council has secured Government funding to improve cycling and walking across the county.

Earlier this year, we invited comments on our initial ideas for **Stevenage**. These comments have helped design development and we are now keen to understand your thoughts on more specific proposals.

Please take the opportunity to share your views and help shape the improvements in your area.



Return Address Highways 1st Floor Opp Room 251 Hertfordshire County Council County Hall Pegs Lane Hertford SGI3 8DN







Scan me to find out more or head to:

#### hertfordshire.gov.uk/activetravelfund

The Occupier

- <<A>>>
- <<B>>
- <<C>>
- <<E>>>
- <<F>>>
- <<G>>>
- <<H>>>



# Share your views

We are consulting on proposed cycling and walking improvements in your local area:

North Road – new two-way separated cycle route on the eastern side of the road with separate footway and crossing improvements between Lister Hospital and A602 Lytton Way

Find out more about these and other proposals across the county, and have your say, at:

#### hertfordshire.gov.uk/activetravelfund

Your feedback will be vital in helping to decide how schemes are developed further.

The consultation is open until 30 July 2021

For information in alternative formats, please contact us:

Email





## Stratford Way Junction, Watford

# Share your views

Hertfordshire County Council has secured Government funding to improve cycling and walking across the county.

Earlier this year, we invited comments on our initial ideas for Watford. These comments have helped design development and we are now keen to understand your thoughts on more specific proposals.

Please take the opportunity to share your views and help shape the improvements in your area.











Scan me to find out more or head to:

# hertfordshire.gov.uk/activetravelfund

The Occupier

<<A>>>

<<B>>>

<<C>>>

<<D>> <<E>>>

<<E>>>

<<G>>>

<<H>>>



# Share your views

We are consulting on proposed cycling and walking improvements in your local area:

Wiggenhall Road: removing the temporary cycle lane to provide a permanent two-way shared use facility for those that cycle and walk

**Stratford Way Junction:** New crossing facilities for those that cycle and walk improving access over Hempstead Road

Find out more about these and other proposals across the county, and have your say, at:

#### hertfordshire.gov.uk/activetravelfund

Your feedback will be vital in helping to decide how schemes are developed further.

The consultation is open until 30 July 2021

For information in alternative formats, please contact us: Email:





#### Wiggenhall Road, Watford

# Share your views

Hertfordshire County Council has secured Government funding to improve cycling and walking across the county.

Earlier this year, we invited comments on our initial ideas for Watford. These comments have helped design development and we are now keen to understand your thoughts on more specific proposals.

Please take the opportunity to share your views and help shape the improvements in your area.











Scan me to find out more or head to:

# hertfordshire.gov.uk/activetravelfund

The Occupier

<<A>>>

<<B>>

<<C>>>

<<D>> <<E>>>

<<F>>>

<<G>>>

<<H>>>



# Share your views

We are consulting on proposed cycling and walking improvements in your local area:

Wiggenhall Road: removing the temporary cycle lane to provide a permanent two-way shared use facility for those that cycle and walk

**Stratford Way Junction:** New crossing facilities for those that cycle and walk improving access over Hempstead Road

Find out more about these and other proposals across the county, and have your say, at:

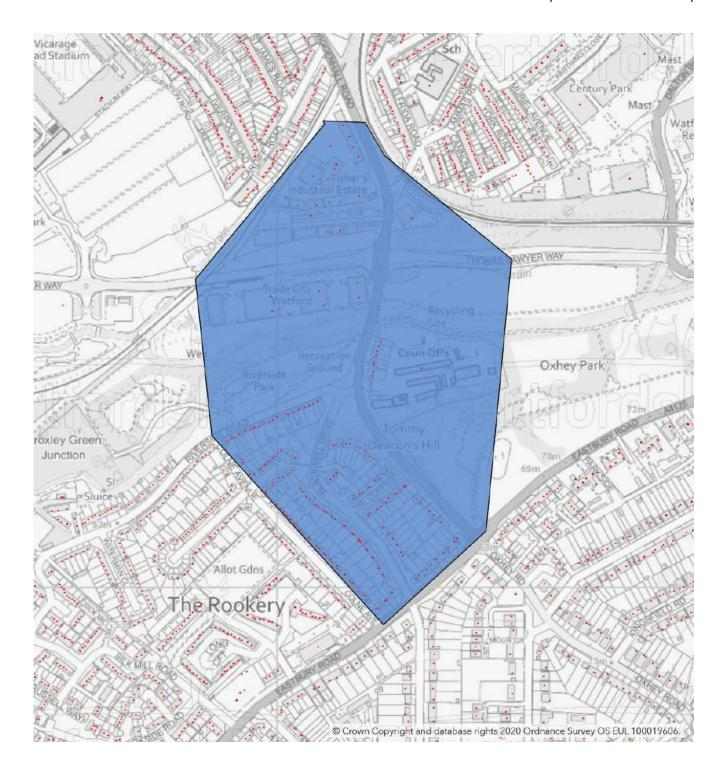
#### hertfordshire.gov.uk/activetravelfund

Your feedback will be vital in helping to decide how schemes are developed further.

The consultation is open until 30 July 2021

For information in alternative formats, please contact us: Email:





## Bridge Road, Welwyn Garden City

# Share your views

Hertfordshire County Council has secured Government funding to improve cycling and walking across the county.

Earlier this year, we invited comments on our initial ideas for Welwyn Garden City.

These comments have helped design development and we are now keen to understand your thoughts on more specific proposals.

Please take the opportunity to share your views and help shape the improvements in your area.











Scan me to find out more or head to:

### hertfordshire.gov.uk/activetravelfund

The Occupier

<<A>>>

<<B>>

<<C>>

<<E>>>

<<F>>>

<<G>>>

<<H>>>



# Share your views

We are consulting on proposed cycling and walking improvements in your local area:

**Bridge Road:** Creating a new two-way cycle route, providing safe road space for cycle users and connecting them to the town centre and existing cycle networks

Digswell Park Road: Retention of road closure point to create a quietway along the road, with upgraded and new crossing points, a reduced speed limit and improved signing and wayfinding

Find out more about these and other proposals across the county, and have your say, at:

#### hertfordshire.gov.uk/activetravelfund

Your feedback will be vital in helping to decide how schemes are developed further.

The consultation is open until 30 July 2021

For information in alternative formats, please contact us:

Email:





## Digswell Park Road, Welwyn Garden City

# Share your views

Hertfordshire County Council has secured Government funding to improve cycling and walking across the county.

Earlier this year, we invited comments on our initial ideas for Welwyn Garden City.

These comments have helped design development and we are now keen to understand your thoughts on more specific proposals.

Please take the opportunity to share your views and help shape the improvements in your area.











Scan me to find out more or head to:

#### hertfordshire.gov.uk/activetravelfund

The Occupier

<<A>>>

<<B>>

<<C>>

<<E>>>

<<F>>>

<<G>>>

<<H>>>



# Share your views

We are consulting on proposed cycling and walking improvements in your local area:

**Bridge Road:** Creating a new two-way cycle route, providing safe road space for cycle users and connecting them to the town centre and existing cycle networks

Digswell Park Road: Retention of road closure point to create a quietway along the road, with upgraded and new crossing points, a reduced speed limit and improved signing and wayfinding

Find out more about these and other proposals across the county, and have your say, at:

#### hertfordshire.gov.uk/activetravelfund

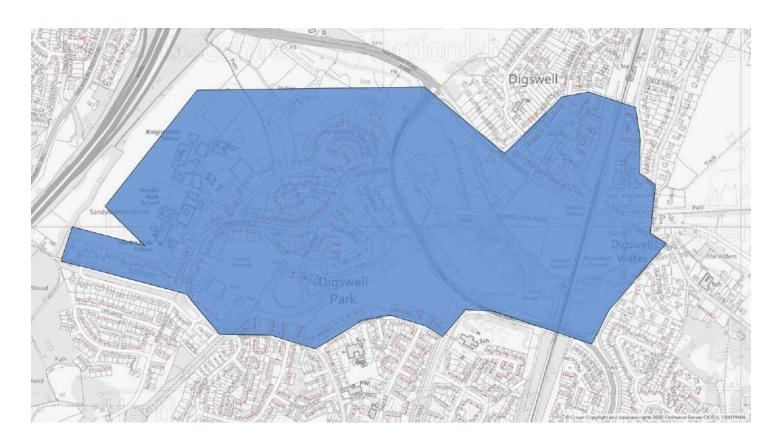
Your feedback will be vital in helping to decide how schemes are developed further.

The consultation is open until 30 July 2021

For information in alternative formats, please contact us:

Email





# Appendix 9 - Example social media posts

## London Road, Buntingford



**#Buntingford** Share your views on our proposals to create safer, easier to use spaces for those that walk and cycle.

Send us your feedback at bit.ly/2SDCoqi by 30 July. #GetActiveHerts



11:30 AM · Jul 5, 2021 · Hootsuite Inc.

## **Boundary Way roundabout, Hemel Hempstead**



#HemelHempstead Share your views on our proposals to create safer, easier to use spaces for those that walk and cycle. Send us your feedback at bit.ly/2SDCoqi by 30 July. #CyleWalkHerts



7:40 PM · Jul 2, 2021 · Hootsuite Inc.

## North Road, Stevenage



**#Stevenage** We want to make journeys easier and safer for our residents who cycle and walk, and make the town better places to live and work. See our proposals and share your views at bit.ly/2SDCoqi.

#ShareYourViews




2:01 PM · Jul 2, 2021 · Hootsuite Inc.

#### **Central St Albans**



#StAlbans Share your views on our proposals to create safer, easier to use spaces for those that walk and cycle. Send us your feedback at bit.ly/2SDCoqi by 30 July. #GetActiveHerts



11:01 AM · Jul 2, 2021 · Hootsuite Inc.

#### **Watford**



#Watford We want to make journeys easier and safer for our residents who cycle and walk, and make the town better places to live and work. See our proposals and share your views at bit.ly/2SDCoqi.

#### #ShareYourViews



10:30 AM · Jul 4, 2021 · Hootsuite Inc.

#### **Welwyn Garden City**



# Appendix 10 - Banner designs



### Would you like to see cycling and walking improvements on Bridge Road?



Share your views until 30 July www.hertfordshire.gov.uk/activetravelfund





Would you like to see cycling and walking improvements on Digswell Park Road?



Share your views until 30 July www.hertfordshire.gov.uk/activetravelfund





Would you like to see cycling and walking improvements on Wiggenhall Road?



Share your views until 30 July www.hertfordshire.gov.uk/activetravelfund





Would you like to see cycling and walking improvements on North Road?



Share your views until 30 July www.hertfordshire.gov.uk/activetravelfund





Would you like to see cycling and walking improvements on Boundary Way roundabout?



Share your views until 30 July www.hertfordshire.gov.uk/activetravelfund





Would you like to see cycling and walking improvements on London Road?



Share your views until 30 July www.hertfordshire.gov.uk/activetravelfund



# Appendix 11 - Press release

8/24/2021

Hertfordshire County Council | Give your views on final proposals for cycling and walking improvements across Hertfordshire

# Give your views on final proposals for cycling and walking improvements across Hertfordshire

Published: 01/07/2021 15:22:58

A final consultation, giving our residents the opportunity to share their views on several proposals to improve facilities for pedestrians and cyclists in Hertfordshire, is now open.

In November last year, Hertfordshire County Council was awarded £6.4million through the Government's Active Travel Fund, which supports local authorities to create safer, user-friendly spaces for those that cycle and walk.

The County Council identified sites, across six towns and cities, and devised proposals for each which comprise a combination of new facilities, as well as the upgrading of some temporary measures to permanent installations.

Our residents had their say on the initial proposals earlier this year. This feedback has been used to shape how the schemes have been developed ahead of this public consultation on eight projects, with the County Council wanting to create more and enhanced facilities for people that choose to use a bike or walk on their day-to-day journeys.

The proposals are part of the County Council's commitment to improving the health and wellbeing of our communities, making our towns cleaner, less congested and better places to live, work and visit.

Phil Bibby, Executive Member for Highways and Transport at Hertfordshire County Council, said:

https://www.hertfordshire.gov.uk/about-the-council/news/news-archive/give-your-views-on-final-proposals-for-cycling-and-walking-improvements-...

8/24/2021

Hertfordshire County Council | Give your views on final proposals for cycling and walking improvements across Hertfordshire

"We are committed to creating a much-improved environment for pedestrians and cyclists across Hertfordshire, so encouraging healthier travel and reducing pollution are clearly fundamental to this.

"These proposed schemes will encourage and empower many more people to travel in an active and environmentally-friendly way, which in turn will deliver significant long-term benefits to the health and wellbeing of our residents and reduce our impact on the environment.

"We would like as many of our residents as possible to give their views through the consultation, so we can make sure that the schemes are delivered with our communities in mind."

Simon Horleston is head teacher at St John's C of E Primary School in Digswell, which is very close to one of the proposed schemes, with most of Digswell Park Road being pedestrianised.

Mr Horleston said: "The changes to Digswell Park Road have made a huge difference to the journeys many of our children, parents and carers make to and from school each day. From making it safer, reducing pollution and improving health to protecting our wildlife – the benefits are countless."

#### The locations of the proposed improvements are:

- London Road, Buntingford a newshared cycle and pedestrian route, new crossing points, improvements to junctions, speed limit changes and better access to the high street and schools.
- Buncefield Lane Roundabout, Hemel Hempstead creation of a cycle and pedestrian-friendly 'Dutch-style' roundabout.
- North Road, Stevenage a dedicated two-way cycle track and crossing improvements, linking Stevenage Old Town to Lister Hospital and northwards to proposed new housing developments.
- Central St Albans a number of cycling and walking improvements, including dedicated space for cyclists, new crossing points and changes to access.
- \* Wiggenhall Road, Watford upgrading the temporary cycle lane to provide a permanent shared

https://www.hertfordshire.gov.uk/about-the-council/news/news-archive/give-your-views-on-final-proposals-for-cycling-and-walking-improvements-...

2/3

8/24/2021 Hertfordshire County Council | Give your views on final proposals for cycling and walking improvements across Hertfordshire cycle and walking facility.

- Stratford Way junction, Watford upgrades at the Stratford Way/Hempstead Road junction to provide easier and safer journeys on foot and bike across the junction.
- Hunters Bridge (Bridge Road), Welwyn Garden

City – removal of temporary cycle lanes replaced by a two-way cycle track on the southern side of the road connecting to the town centre, proposed new housing developments and the existing cycle network on Bessemer Road.

 Digswell Park Road, Welwyn Garden City – retention of road closure and improvement of quiet route for those that walk and cycle. Including speed limit reduction and crossing improvements at Bessemer Road and Hertford Road.

The consultation is open from today (1 July) to 30 July. For more information, including on how you can provide your views, please go to <a href="https://example.com/hertfordshire.gov.uk/activetravelfund">hertfordshire.gov.uk/activetravelfund</a>.

Get the latest news from us sent straight to your inbox. Subscribe to our Update Me newsletter.

# Rate this page

https://www.hertfordshire.gov.uk/about-the-council/news/news-archive/give-your-views-on-final-proposals-for-cycling-and-walking-improvements-...

## Appendix 12 – Copy of online questionnaire



# Hertfordshire County Council Active Travel Fund: consultation questionnaire

#### Share your views

Hertfordshire County Council has been awarded £6.4 million by the Department for Transport as part of the government's Active Travel Fund. This grant will help us to create safer, easier to use spaces for pedestrians and cyclists.

As a result, we are proposing walking and cycling improvements at eight different locations across the county. Please ensure you have reviewed the information about the proposals before completing the questionnaire. The information is available on our website: <a href="https://www.hertfordshire.gov.uk/activetravelfund">www.hertfordshire.gov.uk/activetravelfund</a>

The consultation is open from 1 July - 30 July 2021. You can share your views in the following ways:

- Complete the questionnaire online via: <a href="https://surveys.hertfordshire.gov.uk/s/ATFPHASE2">https://surveys.hertfordshire.gov.uk/s/ATFPHASE2</a>
- Complete this form and return by email to <u>ATFconsultation@hertfordshire.gov.uk</u>
- Complete this form and return by post to: Hertfordshire County Council, County Hall, Pegs Lane, Hertford, SG13 8DQ.

#### Privacy notice

We take data protection seriously. Please be assured that your information will be used appropriately in line with data protection legislation, will be stored securely and will not be processed unless the requirements for fair and lawful processing can be met.

Information that you provide through this questionnaire will be used to inform the decision-making process for the proposals taken forward as part of Hertfordshire's Active Travel Fund. Responses will be shared with our suppliers responsible for the consultation analysis and reporting. Your information will never be sold for direct marketing purposes. Please also note that your responses may also be accessible to Smart Survey, the website which hosts this survey. The Smart Survey privacy policy is published on its website.

Our staff are trained to handle your information correctly and protect your confidentiality and privacy. Our full privacy notice is available from the website.

#### Further information

If you have any questions about the consultation, you can contact us by email at ATFconsultation@hertfordshire.gov.uk or call us on 0300 123 4047.

Hertfordshire
Hertfordshire

	Hertfordshire
Res	ponses
respon	llowing questions will help us to understand the range of people and organisations who have submitted ses to the consultation. The information you provide will not be used for any purpose other than sing responses.
	you providing your own response or responding on behalf of an organisation/group? Please tick the boxes below.
	Providing my own response
	Responding on behalf of a business/charity/community organisation/statutory body (please respond to Question 2)
2. If yo	ou are responding on behalf of an organisation or group, please provide the following details:
Organi	sation name:
Do you	have authority to answer on behalf of the organisation: Yes No
Your re	ole:
Our	Proposals
Please	tick the box(es) of the proposals you would like to comment on:
	London Road, Buntingford
	Boundary Way Roundabout, Hemel Hempstead
	Central St Albans
	North Road, Stevenage
	Stratford Way junction, Watford
	Wiggenhall Road, Watford
	Bridge Road, Welwyn Garden City
	Digswell Park Road, Welwyn Garden City



#### London Road, Buntingford

We are proposing the reallocation of road space to provide a shared use path for walking and cycling along the eastern side of Station Road/London Road, with new crossing points installed, new and improved bus stops, and reduction to existing speed limits.

 To what extent do you agree or disagree with the proposed walking and cycling improvements for London Road? Please tick one box.

Strongly agree	Tend to agree	Neither agree nor disagree	Tend to disagree	Strongly disagree	Don't know
			_	0	

	Strongly agree	Tend to agree	Neither agree nor disagree	Tend to disagree	Strongly disagree	Don't know
Speed limit on High Street, between Vicarage Road and Baldock Road reduced to 20mph					П	
New two-way shared use path for cycling and walking						0
Removal of five parking spaces and introduction of parking restrictions on High Street during peak hours			0			0
Priority for cyclists and pedestrians over side roads			0			
Creation of two additional parking spaces at High Street, opposite Chapel End						
New pedestrian and cycling crossing facilities						0
New bus stops						0
30mph speed limit on Station Road/London Road in both directions between Baldock Road and A10 roundabout	0					
Introduction of 10 new parking spaces at Downhall Ley						

			Hertfords	
3.	Do you have any additional comments about the proposal? is optional.	Please describe the	ese below. This	question



#### Boundary Way Roundabout, Hemel Hempstead

We are proposing changes to the road layout to provide a pedestrian and cycle friendly 'Dutch style' roundabout. This would mean a reduction in the number of lanes on each arm, with dedicated space for cyclists and pedestrians around the junction with priority over vehicles across all arms. It would also include widened footways with pedestrian crossings on all arms. The roundabout would form a key junction of the Buncefield Lane Quietway project, which is a proposed north-south corridor for pedestrians and cyclists along Buncefield Lane, extending from Green Lane in the south to the Nickey Line in the north.

1.	To what extent do you agree or disagree with the proposed walking and cycling improvements for
	Boundary Way Roundabout? Please tick one box.

Strongly agree	Tend to agree	Neither agree nor disagree	Tend to disagree	Strongly disagree	Don't know

2.	To what extent do you agree with the following key features of the proposal, which are integral to the
	overall design? Please tick one box per feature. This question is optional.

	Strongly agree	Tend to agree	Neither agree nor disagree	Tend to disagree	Strongly disagree	Don't
New pedestrian crossings and wider footways around the roundabout						
New circular, protected cycle track around the roundabout		۵				
Reduction of lanes to one lane for traffic in each direction on all approaches						
Reduction in speed limit to 20mph		٥				
New signage and lighting installed						

3.	Do you have any additional comments about the proposal?	Please describe these below.	This question
	is optional.		

0L			



#### Central St Albans

We are proposing a new dedicated route for cyclists, with changes to traffic flows, better crossing points and junction redesigns to improve both north-south and east-west access through Central St Albans for both pedestrians and cyclists.

1.	To what extent do you agree or disagree with the proposed walking and cycling improvements for
	Central St Albans? Please tick one box.

Strongly agree	Tend to agree	Neither agree nor disagree	Tend to disagree	Strongly disagree	Don't know
	_				

We are also interested in understanding your views on each of the four sections of the proposal. To what extent do you agree or disagree with each section of the improvements for St Albans? Please tick one box.

	Strongly agree	Tend to agree	Neither agree nor disagree	Tend to disagree	Strongly disagree	Don't know
Upper Marlborough Road & Marlborough Road			0		D	
London Road/Keyfield Terrace			0			
Old London Road						
Approach Road						

	Strongly agree	Tend to agree	Neither agree nor disagree	Tend to disagree	Strongly disagree	Don't know
Upper Marlborough Road & Marl	borough Ro	ad				
New southbound cycle access to Upper Marlborough Road						
Two-way traffic on Marlborough Road between Victoria Street and New Kent Road						
Southbound cycle route on Marlborough Road						
Parking restrictions on Marlborough Road						
London Road/Keyfield Terrace	<u> </u>		14	15.75	Н.	

	Strongly agree	Tend to agree	Neither agree nor disagree	Tend to disagree	Strongly disagree	Don't know
Upgrade to signal controlled junction with new pedestrian crossing facilities						0
Dedicated space for cyclists through the junction						
Old London Road						C
Road closure trial for three weeks at the Old London Road/Keyfield Terrace junction, changing Old London Road to one-way traffic westbound only		0		п	0	0
New two-way dedicated cycle route along Old London Road						
Removal of mini-roundabout and upgrade to raised table junction with new crossing point pedestrians and cyclists over Watson Walk		0	_		( <b>-</b>	0
Approach Road						
New raised table junction with uncontrolled pedestrian crossing points						
Cycle route cut-through between Approach Road and Old London Road						
Removal of two parking spaces from Approach Road to improve visibility and safety at the junction						
<ol> <li>Do you have any additional c is optional.</li> </ol>	omments ab	out the pr	roposal? Ple	ase describe	these below.	This quest



#### North Road, Stevenage

We are proposing a reallocation of road space to provide more than 800m of separated two-way cycle lane running along the east side of North Road between Coreys Mill Lane and the A602 Lytton Way gyratory. The existing footway would be retained, with new crossing facilities installed and better signage to local routes.

 To what extent do you agree or disagree with the proposed walking and cycling improvements for North Road, between Coreys Mill Lane and A602 Lytton Way gyratory? Please tick one box.

Strongly agree	Tend to agree	Neither agree nor disagree	Tend to disagree	Strongly disagree	Don't know

We are also looking at improvements further north and south, subject to funding and the outcome of this consultation:

In the Local Plan, new housing developments are being proposed in the north of Stevenage. We are proposing extending the new cycling and walking provision to link with these.

We are also proposing the extension of the cycling and walking provision to the south between the A602 Lytton Way gyratory and the High Street, to provide a link to Stevenage Old Town.

To what extent do you agree or disagree with the proposed extensions to walking and cycling improvements along North Road? Please tick one box.

	Strongly agree	Tend to agree	Neither agree nor disagree	Tend to disagree	Strongly disagree	Don't know
Between Coreys Mill Lane and Lister Close (the new housing development)	О		0	0		
Between North Road, A602 Lytton Way and the High Street			0		0	

	Strongly agree	Tend to agree	Neither agree nor disagree	Tend to disagree	Strongly disagree	Don't know
North Road (all proposals)						
Improvements to pedestrian access, including new crossing points and upgraded footways				П		
New, separated two-way cycle lane with priority over side road junctions						

	Strongly agree	Tend to	Neither agree nor disagree	Tend to disagree	Strongly disagree	Don't know
North Road central section (Con	eys Mill Lane	agree - A602 L	Company Solitors			
Additional parking restrictions introduced including removal of bays near Coreys Mill Lane and extended double yellow lines		0	_			
North Road northern extension	Coreys Mill l	Lane – ne	w developme	ent (Lister Cl	ose))	
Removal of mini roundabouts at Coreys Mill Lane and Chancellors Road, upgraded to signal controlled junctions with pedestrian and cycle crossings	0	0				0
Relocation of southbound bus stop closer to Granby Road						
North Road southern extension	(A602 Lytton	Way - H	igh Street)			
Reduction in number of traffic lanes around A602 Lytton Way gyratory						
Current parking arrangement between The Grange and Walkern Road to change, with a reduction to 11 spaces		0	<sup>6</sup>			
Removal of mini roundabout at Walkern Road, upgraded to priority junction with dedicated turning lanes						
Part of the Control o		out the pi	roposais? Pl	ease describe	e inese below	. INIS
Do you have any additional c question is optional.	omments abo					



#### Stratford Way Junction, Watford

We are proposing new crossing facilities at the Hempstead Road / Stratford Way / Stratford Road junction, providing dedicated space for those cycling and walking through this junction

 To what extent do you agree or disagree with the proposed walking and cycling improvements for Stratford Way junction? Please tick one box.

Strongly agree	Tend to agree	Neither agree nor disagree	Tend to disagree	Strongly disagree	Don't know

To what extent do you agree with the following key features of the proposal, which are integral to the overall design? Please tick one box per feature. This question is optional.

	Strongly agree	Tend to agree	Neither agree nor disagree	Tend to disagree	Strongly disagree	Don't know
New and upgraded dedicated pedestrian and cycle crossings over Hempstead Road						
Reduction to one lane for eastbound traffic on Stratford Way on approach to the junction		0	0			
Removal of bus layby and relocation of stop further south on the carriageway		0				

3.	Do you have any additional comments about the proposal?	Please describe these below.	This question
	is optional.		

1	

10



#### Wiggenhall Road, Watford

We are proposing the removal of the existing temporary cycle lane and the creation of a new shared use path between the toucan crossing and Blackwell Drive, along the western side of Wiggenhall Road. It would also include the resurfacing of the pavement on the eastern side of the road and the implementation of double yellow lines to prevent parking and ease traffic flow.

 To what extent do you agree or disagree with the proposed walking and cycling improvements for Wiggenhall Road? Please tick one box.

Strongly agree	Tend to agree	Neither agree nor disagree	Tend to disagree	Strongly disagree	Don't know
0					

	Strongly agree	Tend to agree	Neither agree nor disagree	Tend to disagree	Strongly disagree	Don't know
Removal of the temporary cycle lane						
Widening of existing footway and conversion to two-way shared use path for pedestrians and cyclists on the western side of the road		0				Ō
Introduction of double yellow lines to restrict footway parking on the eastern side			0			
New crossing points for pedestrian outside No. 108 Wiggenhall Road						

3.	Do you have any	additional	comments	about the proposal	? Please	describe these	below.	This question	on
	is optional.								



#### Bridge Road, Welwyn Garden City

We are proposing installation of a new, two-way cycle route, removing the temporary facility. This would connect into the existing shared provision on the corner of Broadwater Road. The cycle route would also connect into the Stonehills town centre improvements starting in July 2021. It would also include a segregated crossing for pedestrians and cyclists over Osborn Way and improvements to the existing bus stops.

 To what extent do you agree or disagree with the proposed walking and cycling improvements for Bridge Road? Please tick one box.

Strongly agree	Tend to agree	Neither agree nor disagree	Tend to disagree	Strongly disagree	Don't know

To what extent do you agree with the following key features of the proposal, which are integral to the overall design? Please tick one box per feature. This question is optional.

	Strongly agree	Tend to agree	Neither agree nor disagree	Tend to disagree	Strongly disagree	Don't know
Replacement of the temporary cycle lanes on Bridge Road with a new permanent two-way cycle route on the south side of the road between Broadwater Road and Osborn Way		0	0			0
One lane for westbound traffic to remain						
Dedicated phase for cyclists crossing Osborn Way						

Do you have any additional comments about the proposal? Please describe these below. This question is optional.

1	
1	
1	
1	
1	
1	
1	
1	
1	
1	
Į	



#### Digswell Park Road, Welwyn Garden City

We are proposing the retention of the bollards on Digswell Park Road and the reduction of speed limit to create a quiet route for pedestrians and cyclists between Digswell and Welwyn Garden City. It would also include improved signage and wayfinding, as well as a new signalised crossing on Bessemer Road and a new zebra crossing on Hertford Road.

 To what extent do you agree or disagree with the proposed walking and cycling improvements for Digswell Park Road? Please tick one box.

Strongly agree	Tend to agree	Neither agree nor disagree	Tend to disagree	Strongly disagree	Don't know
	_	0		0	0

	Strongly agree	Tend to agree	Neither agree nor disagree	Tend to disagree	Strongly disagree	Don't know
New signalised crossing for pedestrians and cyclists across Bessemer Road			0			
Retention of bollards to prevent through traffic from using Digswell Park Road		0	О			
Reduction to 20mph speed limit on Digswell Park Road						
Road humps on Hertford Road		0				
New zebra crossing for pedestrians on Hertford Road						

3.	Do you have any additional comments about the proposal?	Please describe these below.	This question
	is optional.		

	I	
- 1		

	Hertfordshire
About The follo analyse t response	wing questions will help us to understand the range of people who have submitted responses and the data we receive. The information you provide will not be used for any purpose other than assessin
1. Ple	ase indicate your age bracket:
	Jnder 18
	8-24
	25-34
	35-44
	15-54
_ :	55-64
	95-74
	75+
Firs	ase provide the first 5 letters/numbers of your postcode (please do not reveal your whole postcode to 5 digits of your postcode:
Firs	t 5 digits of your postcode:  v did you find out about the consultation? (Please tick one method)
Firs	v did you find out about the consultation? (Please tick one method)  Postcard delivered to my home/business
Firs	v did you find out about the consultation? (Please tick one method)  Postcard delivered to my home/business  An email from Hertfordshire County Council
Firs	v did you find out about the consultation? (Please tick one method)  Postcard delivered to my home/business  An email from Hertfordshire County Council  Social media
Firs	t 5 digits of your postcode:  v did you find out about the consultation? (Please tick one method)  Postcard delivered to my home/business  An email from Hertfordshire County Council  Social media  Friend or relative (word of mouth)
Firs	v did you find out about the consultation? (Please tick one method)  Postcard delivered to my home/business  An email from Hertfordshire County Council  Social media  Friend or relative (word of mouth)  Saw a banner
Firs  3. How  [ [ [ [	v did you find out about the consultation? (Please tick one method)  Postcard delivered to my home/business  An email from Hertfordshire County Council  Social media  Friend or relative (word of mouth)  Saw a banner  From my Parish / Town / Borough / District Council
Firs  3. How  [ [ [ [	v did you find out about the consultation? (Please tick one method)  Postcard delivered to my home/business  An email from Hertfordshire County Council  Social media  Friend or relative (word of mouth)  Saw a banner  From my Parish / Town / Borough / District Council  Hertfordshire.gov.uk website
Firs  3. How  [ [ [ [ [ [ [ [ [ [ [ [ [ [ [ [ [ [	v did you find out about the consultation? (Please tick one method)  Postcard delivered to my home/business  An email from Hertfordshire County Council  Social media  Friend or relative (word of mouth)  Saw a banner  From my Parish / Town / Borough / District Council  Hertfordshire.gov.uk website  From a local business
Firs  3. How  [ [ [ [ [ [ [ [ [ [ [ [ [ [ [ [ [ [	v did you find out about the consultation? (Please tick one method)  Postcard delivered to my home/business  An email from Hertfordshire County Council  Social media  Friend or relative (word of mouth)  Saw a banner  From my Parish / Town / Borough / District Council  Hertfordshire.gov.uk website  From a local business  From a local community group
Firs  3. Hov  [ [ [ [ [ [ [ [ [ [ [ [ [ [ [ [ [ [	v did you find out about the consultation? (Please tick one method)  Postcard delivered to my home/business  An email from Hertfordshire County Council  Social media  Friend or relative (word of mouth)  Saw a banner  From my Parish / Town / Borough / District Council  Hertfordshire.gov.uk website  From a local business  From a local community group  Other (please specify):
Firs  3. Hov  [ [ [ [ [ [ [ [ [ [ [ [ [ [ [ [ [ [	v did you find out about the consultation? (Please tick one method)  Postcard delivered to my home/business  An email from Hertfordshire County Council  Social media  Friend or relative (word of mouth)  Saw a banner  From my Parish / Town / Borough / District Council  Hertfordshire.gov.uk website  From a local business  From a local community group

# Appendix 13 – Copy of code frames

# London Road, Buntingford

Theme	Code	Description
Support	SUPP-001	General support
Support	SUPP-002	Partial support - cycling improvements needed elsewhere
Support	SUPP-003	Partial support - only support part of the proposal
Support	SUPP-004	partial support - only support if the scheme is continuous
Oppose	OPP-001	General Opposition
Oppose	OPP-002	Oppose - waste of money
Oppose	OPP-003	Oppose - cycle lane not needed/ won't be used
Oppose	OPP-004	Oppose - road improvements should be prioritised
Oppose	OPP-005	Oppose - only pedestrian/cycling improvements needed
Oppose	OPP-006	Oppose - not enough space for the scheme proposal
Oppose	OPP-007	oppose - don't support shared space for cyclist/pedestrians
Existing	EXIS-001	Existing situation is dangerous for pedestrians/cyclists
situation		
Existing	EXIS-002	Existing facilities poor/ not maintained
situation		
Existing	EXIS-003	Existing road speeding / speed monitoring /unsafe driving
situation		
Existing	EXIS-004	Existing issues with unsafe cycling
situation		
Existing	EXIS-005	Existing issues with traffic flow / congestion
situation		
Existing	EXIS-006	Existing crossings are poor
situation		
Existing	EXIS-007	Existing issues with junctions
situation		
Existing	EXIS-008	Existing public transport is poor
situation		
Environment	ENV-001	Oppose removal of vegetation
Environment	ENV-002	Support addition of vegetation

Theme	Code	Description
Environment	ENV-003	Impact on air pollution
Environment	ENV-005	Impact of wildlife biodiversity
Safety	SAF-001	Scheme will improve safety
Safety	SAF-002	Scheme will decrease safety
Safety	SAF-003	Shared spaces between cycles and pedestrians are dangerous
Further	FUR-001	Further proposal - extend route further
proposal		
Further	FUR-002	Further proposal - one way on High Street
proposal		
Further	FUR-003	Further proposal- additional cycling improvements
proposal		
Further	FUR-004	Further proposal- additional LM improvements
proposal		
Further	FUR-005	Further proposal - restrictions to HGVs
proposal		
Further	FUR-006	Further proposal - additional pedestrianised facilities
proposal		
Further	FUR-007	Further proposal - additional safety improvements
proposal		
Traffic	TRAF-001	Oppose new crossings
Traffic	TRAF-002	Support new crossings
Traffic	TRAF-003	Scheme would increase congestion traffic flow
Traffic	TRAF-004	Scheme would improve traffic flow
Traffic	TRAF-005	Support speed limit reduction
Traffic	TRAF-006	Oppose speed limit reduction
Traffic	TRAF-007	Extension of speed limit
Traffic	TRAF-008	Need to monitor speed limits
Public	PUB-001	Support improvements to bus services
transport		
Public	PUB-002	Suggested improvement to bus services
transport		

Theme	Code	Description
Public	PUB-003	Oppose improvement to bus services
transport		
Parking	PAR-001	Support parking space reduction
Parking	PAR-002	Oppose parking space reduction
Parking	PAR-003	Support parking restriction
Parking	PAR-004	Oppose parking restriction
Parking	PAR-005	Oppose new/increase parking spaces
Parking	PAR-006	Support new/increase parking spaces
Accessibility	ACC-001	Positive impact on disabled people
Accessibility	ACC-002	Negative impact on disabled people
Human impact	HUM-001	Need to encourage a change in behaviour
Human impact	HUM-002	Impact on local businesses
Human impact	HUM-003	Impact on houses
Other	OTH-001	Suggestion of other improvement outside of scope
Other	OTH-002	comments unrelated to scheme
Other	OTH-003	No comments
Other	OTH-004	Issues with consultation/materials
Other	OTH-005	Further information required

# **Boundary Way roundabout, Hemel Hempstead**

Theme	Code	Description
Support	SUPP-001	General support
Support	SUPP-002	Partial support - improvements needed elsewhere
Support	SUPP-003	Partial support - only support part of the proposal
Support	SUPP-004	partial support - only support if the scheme is continuous
Oppose	OPP-001	General Opposition
Oppose	OPP-002	Oppose - waste of money
Oppose	OPP-003	Oppose - cycle lane not needed/ won't be used
Oppose	OPP-004	Oppose - road improvements should be prioritised
Oppose	OPP-005	Oppose - not enough space for the scheme proposal
Oppose	OPP-006	oppose - don't support shared space for cyclist/pedestrians
Existing	EXIS-001	Existing situation is dangerous for pedestrians/cyclists
situation		
Existing	EXIS-002	Existing facilities poor/ not maintained
situation		
Existing	EXIS-003	Existing issues with road users speeding /unsafe driving/parking
situation		
Existing	EXIS-004	Existing issues with unsafe cycling
situation		
Existing	EXIS-005	Existing issues with traffic flow / congestion
situation		
Existing	EXIS-006	Existing crossings are poor
situation		
Existing	EXIS-007	Existing issues with junctions
situation		
Existing	EXIS-008	Existing public transport is poor
situation		
Environment	ENV-001	Oppose removal of vegetation
Environment	ENV-002	Support addition of vegetation
Environment	ENV-003	Impact on air pollution
Environment	ENV-004	Negative Impact of wildlife/biodiversity/environment

Theme	Code	Description
Environment	ENV-005	Negative impact visual impact/ impact on character of the
		village
Safety	SAF-001	Scheme will improve safety
Safety	SAF-002	Scheme will decrease safety
Safety	SAF-003	Shared spaces between cycles and pedestrians are dangerous
Further	FUR-001	Further proposal- additional cycling improvements
proposal		
Further	FUR-002	Further proposal - restrictions to HGVs
proposal		
Further	FUR-003	Further proposal - additional/improved pedestrianised facilities
proposal		
Further	FUR-004	Further Proposal - additional traffic calming measures
proposal		
Further	FUR-005	Further proposal - increased maintenance
proposal		
Further	FUR-006	Further proposal - additional safety improvements
proposal		
Traffic	TRAF-001	Oppose new crossings
Traffic	TRAF-002	Support new crossings
Traffic	TRAF-003	Scheme would increase congestion/ worsen traffic flow
Traffic	TRAF-004	Scheme would relieve congestion / improve traffic flow
Traffic	TRAF-005	Support lane reduction
Traffic	TRAF-006	Oppose lane reduction
Traffic	TRAF-007	Support giving cyclist priority
Traffic	TRAF-008	Oppose to giving cyclist priority
Public	PUB-001	Support improvements to bus services
transport		
Public	PUB-002	Suggested improvement to bus services
transport		
Public	PUB-003	Oppose improvement to bus services
transport		
Speed limit	SPEE-001	Support speed limit reduction

Theme	Code	Description
Speed limit	SPEE-002	Oppose speed limit reduction
Speed limit	SPEE-003	Extension of speed limit
Speed limit	SPEE-004	Need to monitor speed limits
Accessibility	ACC-001	Positive impact on disabled people
Accessibility	ACC-002	Negative impact on disabled people
Human	HUM-001	Need to encourage a change in behaviour
impact		
Human	HUM-002	Impact on local businesses
impact		
Human	HUM-003	Impact on houses
impact		
Other	OTH-001	Issues with consultation/materials
Other	OTH-002	Suggestion of other improvement outside of scope
Other	OTH-003	comments unrelated to scheme
Other	OTH-004	No comments

# North Road, Stevenage

Theme	Code	Description
Support	SUPP-001	General support
Support	SUPP-002	Partial support - improvements needed elsewhere
Support	SUPP-003	Partial support - only support part of the proposal
Support	SUPP-004	partial support - only support if the scheme is continuous
Oppose	OPP-001	General Opposition
Oppose	OPP-002	Oppose - waste of money
Oppose	OPP-003	Oppose - cycle lane not needed/ won't be used
Oppose	OPP-004	Oppose - road improvements should be prioritised
Oppose	OPP-005	Oppose - not enough space for the scheme proposal
Oppose	OPP-006	oppose - don't support shared space for cyclist/pedestrians
Existing	EXIS-001	Existing situation is dangerous for pedestrians/cyclists
situation		
Existing	EXIS-002	Existing facilities poor/ not maintained
situation		
Existing	EXIS-003	Existing issues with road users speeding /unsafe
situation		driving/parking
Existing	EXIS-004	Existing issues with unsafe cycling
situation		
Existing	EXIS-005	Existing issues with traffic flow / congestion
situation		
Existing	EXIS-006	Existing crossings are poor
situation		
Existing	EXIS-007	Existing issues with junctions
situation		
Existing	EXIS-008	Existing public transport is poor
situation		
Environment	ENV-001	Oppose removal of vegetation
Environment	ENV-002	Support addition of vegetation
Environment	ENV-003	Impact on air pollution
Environment	ENV-004	Negative Impact of wildlife/biodiversity/environment

Theme	Code	Description
Environment	ENV-005	Negative impact visual impact/ impact on character of the
		village
Safety	SAF-001	Scheme will improve safety
Safety	SAF-002	Scheme will decrease safety
Safety	SAF-003	Shared spaces between cycles and pedestrians are
		dangerous
Further	FUR-001	Further proposal- additional cycling improvements
proposal		
Further	FUR-002	Further proposal - road improvements
proposal		
Further	FUR-003	Further proposal - additional/improved pedestrianised
proposal		facilities
Further	FUR-004	Further Proposal - additional traffic calming measures
proposal		
Further	FUR-005	Further proposal - increased maintenance
proposal		
Further	FUR-006	Further proposal - additional safety improvements
proposal		
Traffic	TRAF-001	Oppose new crossings
Traffic	TRAF-002	Support new crossings
Traffic	TRAF-003	Scheme would increase congestion/ worsen traffic flow
Traffic	TRAF-004	Scheme would relieve congestion / improve traffic flow
Traffic	TRAF-005	Support lane reduction
Traffic	TRAF-006	Oppose lane reduction
Traffic	TRAF-007	Support giving cyclist priority
Traffic	TRAF-008	Oppose to giving cyclist priority
Traffic	TRAF-009	Support junction changes
Traffic	TRAF-010	Oppose junction changes
Traffic	TRAF-011	Support increase signage
Traffic	TRAF-012	Oppose increase signage
Public	PUB-001	Support improvements to bus services
transport		

Theme	Code	Description
Public	PUB-002	Suggested improvement to bus services
transport		
Public	PUB-003	Oppose improvement to bus services
transport		
Parking	PAR-001	Support parking restrictions
Parking	PAR-002	Oppose parking restrictions
Parking	PAR-003	Support parking reduction
Parking	PAR-004	Oppose parking restrictions
Accessibility	ACC-001	Positive impact on disabled people
Accessibility	ACC-002	Negative impact on disabled people
Human	HUM-001	Need to encourage a change in behaviour
impact		
Human	HUM-002	Impact on local businesses
impact		
Human	HUM-003	Impact on houses/people/schools
impact		
Other	OTH-001	Issues with consultation/materials
Other	OTH-002	Suggestion of other improvement outside of scope
Other	OTH-003	comments unrelated to scheme
Other	OTH-004	No comments
Other	OTH-005	Further information required

# **Central St Albans**

Theme	Code	Description
Support	SUPP-001	General support
Support	SUPP-002	Partial support - improvements needed elsewhere
Support	SUPP-003	Partial support - only support part of the proposal
Support	SUPP-004	partial support - only support if the scheme is continuous
Oppose	OPP-001	General Opposition
Oppose	OPP-002	Oppose - waste of money
Oppose	OPP-003	Oppose - cycle lane not needed/ won't be used
Oppose	OPP-004	Oppose - road improvements should be prioritised
Oppose	OPP-005	Oppose - not enough space for the scheme proposal
Oppose	OPP-006	oppose - don't support shared space for cyclist/pedestrians
Existing	EXIS-001	Existing situation is dangerous for pedestrians/cyclists
situation		
Existing	EXIS-002	Existing facilities poor/ not maintained
situation		
Existing	EXIS-003	Existing issues with road users speeding /unsafe
situation		driving/parking
Existing	EXIS-004	Existing issues with unsafe cycling
situation		
Existing	EXIS-005	Existing issues with traffic flow / congestion
situation		
Existing	EXIS-006	Existing crossings are poor
situation		
Existing	EXIS-007	Existing issues with junctions
situation		
Existing	EXIS-008	Existing public transport is poor
situation		
Environment	ENV-001	Oppose removal of vegetation
Environment	ENV-002	Support addition of vegetation
Environment	ENV-003	Impact on air pollution
Environment	ENV-004	Negative Impact of wildlife/biodiversity/environment

Theme	Code	Description
Environment	ENV-005	Negative impact visual impact/ impact on character of the
		village
Safety	SAF-001	Scheme will improve safety
Safety	SAF-002	Scheme will decrease safety
Safety	SAF-003	Shared spaces between cycles and pedestrians are
		dangerous
Further	FUR-000	Further proposal- extend the route further
proposal		
Further	FUR-001	Further proposal- additional cycling improvements
proposal		
Further	FUR-002	Further proposal - restrictions to HGVs
proposal		
Further	FUR-003	Further proposal - additional/improved pedestrianised
proposal		facilities
Further	FUR-004	Further Proposal - additional traffic calming measures
proposal		
Further	FUR-006	Further proposal - additional safety improvements
proposal		
Traffic	TRAF-001	Oppose changes in road access/use
Traffic	TRAF-002	support changes in road access/use
Traffic	TRAF-003	Scheme would increase congestion/ worsen traffic flow
Traffic	TRAF-004	Scheme would relieve congestion / improve traffic flow
Traffic	TRAF-005	Support new cycle lane/ route
Traffic	TRAF-006	Oppose new cycle lane/route
Traffic	TRAF-007	Support improvement in junction
Traffic	TRAF-008	Oppose junction changes
Traffic	TRAF-009	Oppose new crossings
Traffic	TRAF-010	Support new crossings
Traffic	TRAF-011	Oppose parking reduction
Traffic	TRAF-012	Support parking reduction
Traffic	TRAF-013	Oppose parking restriction
Traffic	TRAF-014	Support parking restrictions

Theme	Code	Description
Traffic	TRAF-015	Support speed limit reduction
Traffic	TRAF-016	Oppose speed limit reduction
Accessibility	ACC-001	Positive impact on disabled people
Accessibility	ACC-002	Negative impact on disabled people
Human	HUM-001	Need to encourage a change in behaviour
impact		
Human	HUM-002	Impact on local businesses
impact		
Human	HUM-003	Impact on houses
impact		
Other	OTH-001	Issues with consultation/materials
Other	OTH-002	Suggestion of other improvement outside of scope
Other	OTH-003	comments unrelated to scheme
Other	OTH-004	No comments
Other	OTH-005	Further information needed

# Stratford Way junction, Watford

Theme	Code	Description
Support	SUPP-001	General support
Support	SUPP-002	Partial support - improvements needed elsewhere
Support	SUPP-003	Partial support - only support part of the proposal
Oppose	OPP-001	General Opposition
Oppose	OPP-002	Oppose - waste of money
Oppose	OPP-003	Oppose - changes not needed/ won't be used
Oppose	OPP-004	Oppose - road improvements should be prioritised
Existing	EXIS-001	Existing situation is dangerous for pedestrians/cyclists
situation		
Existing	EXIS-002	Existing facilities poor/ not maintained
situation		
Existing	EXIS-003	Existing issues with road users speeding /unsafe
situation		driving/parking
Existing	EXIS-004	Existing issues with unsafe cycling
situation		
Existing	EXIS-005	Existing issues with traffic flow / congestion
situation		
Existing	EXIS-006	Existing crossings are poor
situation		
Existing	EXIS-007	Existing issues with junctions
situation		
Existing	EXIS-008	Existing issues with traffic light / crossing timings
situation		
Environment	ENV-001	Impact on air pollution
Environment	ENV-002	Negative Impact of wildlife/biodiversity/environment
Safety	SAF-001	Scheme will improve safety
Safety	SAF-002	Scheme will decrease safety
Safety	SAF-003	Shared space for peds/cyclists are dangerous
Further	FUR-001	Further proposal- extend the route/scheme further
proposal		

Theme	Code	Description
Further	FUR-002	Further proposal- additional cycling improvements
proposal		
Further	FUR-003	Further proposal - additional junction improvements
proposal		
Further	FUR-004	Further proposal - additional/improved pedestrianised
proposal		facilities
Further	FUR-005	Further Proposal - additional traffic calming measures
proposal		
Further	FUR-006	Further proposal - additional safety improvements
proposal		
Further	FUR-007	Further proposal - separation of peds/cyclists on SU path
proposal		
Traffic	TRAF-001	Scheme would increase congestion/ worsen traffic flow
Traffic	TRAF-002	Scheme would relieve congestion / improve traffic flow
Traffic	TRAF-003	Support new cycle crossings
Traffic	TRAF-004	Oppose new cycle crossings
Traffic	TRAF-005	Support lane reduction
Traffic	TRAF-006	Oppose lane reduction
Traffic	TRAF-007	Oppose parking restriction
Traffic	TRAF-008	Support parking restrictions
Traffic	TRAF-009	Support the shared path / signage improvements
Traffic	TRAF-010	Oppose the shared path / signage improvements
Public	PUB-001	Support bus layby removal/stop relocation
transport		
Public	PUB-002	Oppose bus layby removal/stop relocation
transport		
Public	PUB-003	Suggested public transport improvements
transport		
Accessibility	ACC-001	Positive impact on disabled people
Accessibility	ACC-002	Negative impact on disabled people
Human	HUM-001	Need to encourage a change in behaviour
impact		

Theme	Code	Description
Human	HUM-002	Impact on local businesses
impact		
Human	HUM-003	Impact on houses, local neighbourhoods etc.
impact		
Other	OTH-001	Issues with consultation/materials
Other	OTH-002	Suggestion of other improvement outside of scope
Other	OTH-003	comments unrelated to scheme
Other	OTH-004	No comments
Other	OTH-005	Further information needed

# Wiggenhall Road, Watford

Theme	Code	Description
Support	SUPP-001	General support
Support	SUPP-002	Partial support - cycling improvements needed elsewhere
Support	SUPP-003	Partial support - only support part of the proposal
Support	SUPP-004	partial support - only support if the scheme is continuous
Oppose	OPP-001	General Opposition
Oppose	OPP-002	Oppose - waste of money
Oppose	OPP-003	Oppose - cycle lane not needed/ won't be used
Oppose	OPP-004	Oppose - road improvements should be prioritised
Oppose	OPP-005	Oppose - only pedestrian/cycling improvements needed
Oppose	OPP-006	Oppose - not enough space for the scheme proposal
Oppose	OPP-007	oppose - don't support shared space for cyclist/pedestrians
Existing	EXIS-001	Existing situation is dangerous for pedestrians/cyclists
situation		
Existing	EXIS-002	Existing facilities poor/ not maintained
situation		
Existing	EXIS-003	Existing road speeding / speed monitoring /unsafe driving
situation		
Existing	EXIS-004	Existing issues with unsafe cycling
situation		
Existing	EXIS-005	Existing issues with traffic flow / congestion
situation		
Existing	EXIS-006	Existing crossings are poor
situation		
Existing	EXIS-007	Existing issues with junctions
situation		
Existing	EXIS-008	Existing public transport is poor
situation		
Environment	ENV-001	Impact on air pollution
Environment	ENV-002	Impact of wildlife biodiversity
Safety	SAF-001	Scheme will improve safety
Safety	SAF-002	Scheme will decrease safety

Theme	Code	Description
Safety	SAF-003	Shared spaces between cycles and pedestrians are
		dangerous
Safety	SAF-004	Remove barriers / street furniture blocking cycle
		routes/desire lines
Further	FUR-001	Further proposal - extend route further
proposal		
Further	FUR-002	Further proposal- additional cycling improvements
proposal		
Further	FUR-003	Further proposal- additional LM improvements
proposal		
Further	FUR-004	Further proposal - additional pedestrianised facilities
proposal		
Further	FUR-005	Further proposal - additional road safety improvements
proposal		
Further	FUR-006	Further proposal - separate cyclists and pedestrians
proposal		
Further	FUR-007	Further proposal - Widen / separate cyclists and peds on
proposal		existing crossing
Traffic	TRAF-001	Scheme would increase congestion traffic flow
Traffic	TRAF-002	Scheme would improve traffic flow
Traffic	TRAF-003	Need to monitor speed limits
Traffic	TRAF-004	Changes needed to traffic light sequencing
Traffic	TRAF-005	Oppose uncontrolled crossing
Traffic	TRAF-006	Support uncontrolled crossing
Traffic	TRAF-007	Emergency vehicle access
Public	PUB-001	Suggested improvement to bus services
transport		
Public	PUB-002	Support e-scooter usage on route
transport		
Parking	PAR-001	Support parking restriction
Parking	PAR-002	Oppose parking restriction
Accessibility	ACC-001	Positive impact on disabled people

Theme	Code	Description
Accessibility	ACC-002	Negative impact on disabled people
Human	HUM-001	Need to encourage a change in behaviour
Impact		
Human	HUM-002	Impact on local businesses
Impact		
Human	HUM-003	Impact on houses
Impact		
Other	OTH-001	Suggestion of other improvement outside of scope
Other	OTH-002	comments unrelated to scheme
Other	OTH-003	No comments
Other	OTH-004	Issues with consultation/materials
Other	OTH-005	Further information required

# Bridge Road, Welwyn Garden City

Theme	Code	Description
Support	SUPP-001	General support
Support	SUPP-002	Partial support - cycling improvements needed elsewhere
Support	SUPP-003	Partial support - only support part of the proposal
Oppose	OPP-001	General Opposition
Oppose	OPP-002	Oppose - waste of money
Oppose	OPP-003	Oppose - cycle lane not needed/ won't be used
Oppose	OPP-004	Oppose - road improvements should be prioritised
Oppose	OPP-005	Oppose - scheme will cause congestion
Existing	EXIS-001	Existing situation is dangerous for pedestrians/cyclists
situation		
Existing	EXIS-002	Existing facilities poor/ not maintained
situation		
Existing	EXIS-003	Existing road speeding / speed monitoring /unsafe driving
situation		
Existing	EXIS-004	Existing issues with unsafe cycling
situation		
Existing	EXIS-005	Existing issues with traffic flow / congestion
situation		
Existing	EXIS-006	Existing crossings are poor
situation		
Existing	EXIS-007	Existing issues with junctions
situation		
Environment	ENV-001	Impact on air pollution
Environment	ENV-002	Impact of wildlife biodiversity
Safety	SAF-001	Scheme will improve safety
Safety	SAF-002	Scheme will decrease safety
Safety	SAF-003	Scheme is dangerous for eastbound cyclists
Safety	SAF-004	Scheme is dangerous for westbound cyclists
Safety	SAF-005	Scheme is dangerous for those joining/leaving the route
Further	FUR-001	Further proposal - extend route further / better connections
proposal		

Further	FUR-002	Further proposal- additional cycling improvements
proposal		
Further	FUR-003	Further proposal- additional last-mile improvements
proposal		
Further	FUR-004	Further proposal - additional pedestrianised facilities
proposal		
Further	FUR-005	Further proposal - additional safety improvements
proposal		
Further	FUR-006	Further proposal - shared space for peds/cyclists
proposal		
Further	FUR-007	Further proposal - two-way cycle lane on northern side of road
proposal		
Further	FUR-008	Further proposal - one-way cycle lanes on both sides of the
proposal		road
Further	FUR-009	Further proposal - cycle lane should be wider
proposal		
Further	FUR-010	Further proposal - speed limit reduction
proposal		
Traffic	TRAF-001	Scheme would increase congestion/traffic flow
Traffic	TRAF-002	Scheme would improve traffic flow
Traffic	TRAF-003	Scheme would help adherence to the speed limit
Traffic	TRAF-004	Speeds should be monitored
Traffic	TRAF-005	Oppose the reduction traffic lanes (westbound/rdbt)
Traffic	TRAF-006	Oppose the increase in traffic lanes (eastbound)
Traffic	TRAF-007	Lack of space for HGVs turning
Cycling	CYC-001	Support removal of temporary lanes (eastbound)
infrastructure		
Cycling	CYC-002	Oppose removal of temporary lanes (eastbound)
infrastructure		
Cycling	CYC-003	Support making cycle lane permanent (westbound)
infrastructure		
Cycling	CYC-004	Oppose making cycle lane permanent (westbound)
infrastructure		

Cycling	CYC-005	Support two-way cycle lane
infrastructure		
Cycling	CYC-006	Oppose two-way cycle lane
infrastructure		
Cycling	CYC-007	Support the dedicated cycle crossing over Osborn Way
infrastructure		
Cycling	CYC-008	Oppose the dedicated cycle crossing over Osborn Way
infrastructure		
Cycling	CYC-009	Support cycle priority over junctions
infrastructure		
Public	PUB-001	Suggested improvement to bus services
transport		
Public	PUB-002	Support opening of bus stops
transport		
Public	PUB-003	Oppose reopening of bus stops
transport		
Public	PUB-002	Support e-scooter usage on route
transport		
Accessibility	ACC-001	Positive impact on disabled people
Accessibility	ACC-002	Negative impact on disabled people
Human	HUM-001	Need to encourage a change in behaviour
impact		
Human	HUM-002	Impact on local businesses
impact		
Human	HUM-003	Consideration of population growth in area
impact		
Other	OTH-001	Suggestion of other improvement outside of scope
Other	OTH-002	comments unrelated to scheme
Other	OTH-003	No comments
Other	OTH-004	Issues with consultation/materials
Other	OTH-005	Further information required
L	l	I

# Digswell Park Road, Welwyn Garden City

Theme	Code	Description	
Support	SUPP-001	General support	
Support	SUPP-002	Partial support - improvements needed elsewhere	
Support	SUPP-003	Partial support - only support part of the proposal	
Support	SUPP-004	partial support - only support if the scheme is continuous	
Oppose	OPP-001	General Opposition	
Oppose	OPP-002	Oppose - waste of money	
Oppose	OPP-003	Oppose - not needed/ won't be used	
Oppose	OPP-004	Oppose - road improvements should be prioritised	
Oppose	OPP-005	Oppose - not enough space for the scheme proposal	
Oppose	OPP-006	oppose - don't support shared space for cyclist/pedestrians	
Existing	EXIS-001	Existing situation is dangerous for pedestrians/cyclists	
situation			
Existing	EXIS-002	Existing facilities poor/ not maintained	
situation			
Existing	EXIS-003	Existing issues with road users speeding /unsafe	
situation		driving/parking	
Existing	EXIS-004	Existing issues with unsafe cycling	
situation			
Existing	EXIS-005	Existing issues with traffic flow / congestion	
situation			
Existing	EXIS-006	Existing crossings are poor	
situation			
Existing	EXIS-007	Existing issues with junctions	
situation			
Environment	ENV-001	Impact on air pollution	
Environment	ENV-002	Positive impact of wildlife/biodiversity/environment	
Environment	ENV-003	Negative impact visual impact/ impact on character of the	
		village	
Environment	ENV-004	Increased potential for fly-tipping / littering	
Safety	SAF-001	Scheme will improve safety	
Safety	SAF-002	Scheme will decrease safety	

Further proposal Further proposal - additional cycling improvements  Further proposal Further proposal - additional/improved pedestrianised facilities proposal  Further proposal - additional safety improvements  Further proposal - additional safety improvements  Further proposal - additional bollards / signage required  Further proposal - additional traffic calming measures  Further proposal - additional traffic calming measures  Further FUR-006 Further proposal - additional crossing point needed
Further FUR-002 Further proposal - additional/improved pedestrianised facilities proposal  Further FUR-003 Further proposal - additional safety improvements  proposal  Further FUR-004 Further proposal - additional bollards / signage required proposal  Further FUR-005 Further proposal - additional traffic calming measures  proposal
Further proposal Further proposal - additional/improved pedestrianised facilities proposal  Further proposal - additional safety improvements  Further proposal - additional safety improvements  Further proposal - additional bollards / signage required proposal  Further proposal - additional traffic calming measures  Further proposal - additional traffic calming measures
Further FUR-003 Further proposal - additional safety improvements proposal  Further FUR-004 Further proposal - additional bollards / signage required proposal  Further FUR-005 Further proposal - additional traffic calming measures proposal
Further proposal - additional safety improvements  Further proposal - additional safety improvements  Further proposal - additional bollards / signage required  proposal  Further proposal - additional traffic calming measures  proposal
proposal  Further FUR-004 Further proposal - additional bollards / signage required proposal  Further FUR-005 Further proposal - additional traffic calming measures proposal
Further FUR-004 Further proposal - additional bollards / signage required proposal  Further FUR-005 Further proposal - additional traffic calming measures proposal
proposal  Further FUR-005 Further proposal - additional traffic calming measures proposal
Further FUR-005 Further proposal - additional traffic calming measures proposal
proposal
Further FUR-006 Further proposal - additional crossing point needed
proposal
Traffic TRAF-001 Oppose changes in road access
Traffic TRAF-002 support changes in road access
Traffic TRAF-003 Scheme would increase congestion/ worsen traffic flow
Traffic TRAF-004 Scheme would relieve congestion / improve traffic flow
Traffic TRAF-005 Oppose new crossings
Traffic TRAF-006 Support new crossings
Traffic TRAF-007 Allow use by e-scooters
Speed limit SPE-001 Support speed limit reduction
Speed limit SPE-002 Oppose speed limit reduction
Speed limit SPE-003 Support new speed humps
Speed limit SPE-004 Oppose new speed humps
Speed limit SPE-005 Speeds must agree with Speed Management Strategy
Speed limit SPE-006 Speeding must be monitored
Accessibility ACC-001 Positive impact on disabled people
Accessibility ACC-002 Negative impact on disabled people
Human HUM-001 Need to encourage a change in behaviour
impact
Human HUM-002 Impact on local businesses
impact

Human	HUM-003	Impact on houses
impact		
Other	OTH-001	Issues with consultation/materials
Other	OTH-002	Suggestion of other improvement outside of scope
Other	OTH-003	comments unrelated to scheme
Other	OTH-004	No comments
Other	OTH-005	Further information required

# Appendix 14 – Full frequency coding table

# London Road, Buntingford

Code	Code Description	No. of coded	% of
		comments	coded
			comments
SUPP-001	Oppose removal of vegetation	45	6%
	Existing road speeding / speed monitoring		
SUPP-002	/unsafe driving	33	5%
SUPP-003	General support	29	4%
SUPP-004	Support speed limit reduction	29	4%
OPP-001	Oppose - waste of money	28	4%
OPP-002	Oppose new crossings	24	3%
	Existing situation is dangerous for		
OPP-003	pedestrians/cyclists	23	3%
OPP-004	Scheme will decrease safety	23	3%
OPP-005	Oppose - cycle lane not needed/ won't be used	20	3%
OPP-006	Existing issues with unsafe cycling	19	3%
OPP-007	Existing issues with junctions	19	3%
EXIS-001	Need to monitor speed limits	19	3%
EXIS-002	Oppose new/increase parking spaces	19	3%
	oppose - don't support shared space for		
EXIS-003	cyclist/pedestrians	18	3%
	Shared spaces between cycles and		
EXIS-004	pedestrians are dangerous	17	2%
EXIS-005	Scheme would increase congestion traffic flow	17	2%
	Oppose - not enough space for the scheme		
EXIS-006	proposal	16	2%
EXIS-007	Existing facilities poor/ not maintained	16	2%
XIS-008	Existing issues with traffic flow / congestion	16	2%
	Further proposal - additional pedestrianised		
ENV-001	facilities	16	2%
ENV-002	Further proposal- additional LM improvements	15	2%

Code	Code Description	No. of coded	% of
		comments	coded
			comments
ENV-003	Oppose parking space reduction	15	2%
	Partial support - cycling improvements needed		
ENV-004	elsewhere	14	2%
ENV-005	Support parking restriction	13	2%
	Further proposal - additional safety		
SAF-001	improvements	12	2%
SAF-002	Support new crossings	12	2%
SAF-003	Extension of speed limit	12	2%
	Suggestion of other improvement outside of		
FUR-001	scope	10	1%
	Oppose - road improvements should be		
FUR-002	prioritised	9	1%
	Further proposal-additional cycling		
FUR-003	improvements	9	1%
FUR-004	Oppose improvement to bus services	9	1%
FUR-005	Negative impact on disabled people	9	1%
FUR-006	Further proposal - one way on High Street	8	1%
FUR-007	Oppose speed limit reduction	8	1%
TRAF-001	Impact on air pollution	7	1%
	Negative Impact of		
TRAF-002	wildlife/biodiversity/environment	7	1%
	Negative impact visual impact/ impact on		
TRAF-003	character of the village	7	1%
TRAF-004	Further proposal - extend route further	7	1%
TRAF-005	Issues with consultation/materials	7	1%
	Partial support - only support part of the		
TRAF-006	proposal	6	1%
TRAF-007	General Opposition	6	1%
TRAF-008	Existing crossings are poor	6	1%
TRAF-009	Further proposal - restrictions to HGVs	6	1%

Code	Code Description	No. of coded	% of
		comments	coded
			comments
PUB-001	Oppose parking restriction	5	1%
PUB-002	Need to encourage a change in behaviour	5	1%
PUB-003	Impact on houses	5	1%
PAR-001	Support parking space reduction	4	1%
PAR-002	Impact on local businesses	4	1%
	partial support - only support if the scheme is		
PAR-003	continuous	3	0%
PAR-004	Existing public transport is poor	3	0%
PAR-005	Support addition of vegetation	3	0%
PAR-006	Scheme will improve safety	3	0%
ACC-001	Suggested improvement to bus services	3	0%
ACC-002	comments unrelated to scheme	3	0%
HUM-001	Further information required	3	0%
	Oppose - only pedestrian/cycling		
HUM-002	improvements needed	2	0%
HUM-003	Oppose to giving cyclist priority	2	0%
OTH-001	Support improvements to bus services	2	0%
OTH-002	Support new/increase parking spaces	2	0%
OTH-003	Positive impact on disabled people	1	0%
OTH-004	Scheme would improve traffic flow	0	0%
OTH-005	No comments	0	0%
Blank cell	Total	713	100%

# **Boundary Way roundabout, Hemel Hempstead**

Code	Code description	No of	% of
		coded	coded
		comments	comments
SUPP-001	General support	18	12%
	Partial support - improvements needed		
SUPP-002	elsewhere	13	9%
	Scheme would increase congestion/ worsen		
TRAF-003	traffic flow	12	8%
	Suggestion of other improvements outside of		
OTH-002	scope	8	5%
OTH-005	Further information required	8	5%
	Further proposal- additional cycling		
FUR-001	improvements	7	5%
OPP-003	Oppose - cycle lane not needed/ won't be used	6	4%
SAF-002	Scheme will decrease safety	6	4%
OPP-002	Oppose - waste of money	5	3%
	Further proposal - additional safety		
FUR-006	improvements	5	3%
	Oppose - road improvements should be		
OPP-004	prioritised	4	3%
	Existing situation is dangerous for		
EXIS-001	pedestrians/cyclists	4	3%
SAF-001	Scheme will improve safety	4	3%
	Existing issues with road users speeding		
EXIS-003	/unsafe driving/parking	3	2%
	Further proposal - LM improvements e.g.		
FUR-007	scooters, car pool, charging points	3	2%
OTH-001	Issues with consultation/materials	3	2%
OPP-001	General Opposition	2	1%
EXIS-002	Existing facilities poor/ not maintained	2	1%
EXIS-004	Existing issues with unsafe cycling	2	1%
EXIS-005	Existing issues with traffic flow / congestion	2	1%

Code	Code description	No of	% of
		coded	coded
		comments	comments
ENV-003	Impact on air pollution	2	1%
	Further proposal - additional/improved		
FUR-003	pedestrianised facilities	2	1%
TRAF-001	Oppose new crossings	2	1%
TRAF-006	Oppose lane reduction	2	1%
PUB-002	Suggested improvement to bus services	2	1%
SPEE-002	Oppose speed limit reduction	2	1%
HUM-001	Need to encourage a change in behaviour	2	1%
HUM-002	Impact on local businesses	2	1%
	Partial support - only support part of the		
SUPP-003	proposal	1	1%
	Oppose - not enough space for the scheme		
OPP-005	proposal	1	1%
EXIS-007	Existing issues with junctions	1	1%
	Shared spaces between cycles and		
SAF-003	pedestrians are dangerous	1	1%
FUR-002	Further proposal - restrictions to HGVs	1	1%
	Further Proposal - additional traffic calming		
FUR-004	measures	1	1%
TRAF-005	Support lane reduction	1	1%
TRAF-007	Support giving cyclist priority	1	1%
TRAF-008	Oppose to giving cyclist priority	1	1%
SPEE-001	Support speed limit reduction	1	1%
SPEE-004	Need to monitor speed limits	1	1%
ACC-002	Negative impact on disabled people	1	1%
OTH-003	comments unrelated to scheme	1	1%
OTH-004	No comments	1	1%
	partial support - only support if the scheme is		
SUPP-004	continuous	0	0%

Code	Code description	No of	% of
		coded	coded
		comments	comments
	oppose - don't support shared space for		
OPP-006	cyclist/pedestrians	0	0%
EXIS-006	Existing crossings are poor	0	0%
EXIS-008	Existing public transport is poor	0	0%
ENV-001	Oppose removal of vegetation	0	0%
ENV-002	Support addition of vegetation	0	0%
	Negative Impact of		
ENV-004	wildlife/biodiversity/environment	0	0%
	Negative impact visual impact/ impact on		
ENV-005	character of the village	0	0%
FUR-005	Further proposal - increased maintenance	0	0%
TRAF-002	Support new crossings	0	0%
	Scheme would relieve congestion / improve		
TRAF-004	traffic flow	0	0%
PUB-001	Support improvements to bus services	0	0%
PUB-003	Oppose improvement to bus services	0	0%
SPEE-003	Extension of speed limit	0	0%
ACC-001	Positive impact on disabled people	0	0%
HUM-003	Impact on houses	0	0%
Blank cell	Total	147	100%

# North Road, Stevenage

Code	Code description	No. of coded comments	% of coded comments
TRAF-003	Scheme would increase congestion/ worsen traffic flow	34	7%
OPP-003	Oppose - cycle lane not needed/ won't be used	29	6%
HUM-003	Impact on houses/people/schools	29	6%
PAR-004	Oppose parking restrictions	28	5%
SUPP-001	General support	26	5%
TRAF-006	Oppose lane reduction	24	5%
SAF-002	Scheme will decrease safety	23	5%
EXIS-003	Existing issues with road users speeding /unsafe driving/parking	21	4%
OPP-002	Oppose - waste of money	19	4%
FUR-001	Further proposal- additional cycling improvements	18	4%
TRAF-001	Oppose new crossings	15	3%
EXIS-002	Existing facilities poor/ not maintained	14	3%
ENV-003	Impact on air pollution	13	3%
TRAF-008	Oppose to giving cyclist priority	12	2%
HUM-002	Impact on local businesses	12	2%
SUPP-004	partial support - only support if the scheme is continuous	11	2%
OPP-005	Oppose - not enough space for the scheme proposal	11	2%
EXIS-005	Existing issues with traffic flow / congestion	11	2%
TRAF-010	Oppose junction changes	11	2%
OTH-002	Suggestion of other improvement outside of scope	11	2%
OPP-001	General Opposition	10	2%
EXIS-004	Existing issues with unsafe cycling	10	2%
FUR-005	Further proposal - increased maintenance	9	2%

Code	Code description	No. of coded comments	% of coded comments
SUPP-002	Partial support - improvements needed elsewhere	8	2%
EXIS-001	Existing situation is dangerous for pedestrians/cyclists	8	2%
OTH-005	Further information required	8	2%
FUR-003	Further proposal - additional/improved pedestrianised facilities	6	1%
ACC-002	Negative impact on disabled people	6	1%
SUPP-003	Partial support - only support part of the proposal	5	1%
OPP-006	oppose - don't support shared space for cyclist/pedestrians	5	1%
ENV-001	Oppose removal of vegetation	5	1%
FUR-002	Further proposal - road improvements	5	1%
FUR-006	Further proposal - additional safety improvements	5	1%
PUB-002	Suggested improvement to bus services	5	1%
OTH-001	Issues with consultation/materials	5	1%
OTH-003	comments unrelated to scheme	5	1%
TRAF-005	Support lane reduction	4	1%
TRAF-009	Support junction changes	4	1%
ENV-002	Support addition of vegetation	3	1%
FUR-004	Further Proposal - additional traffic calming measures	3	1%
TRAF-002	Support new crossings	3	1%
ENV-004	Negative Impact of wildlife/biodiversity/environment	2	0%
ENV-005	Negative impact visual impact/ impact on character of the village	2	0%
SAF-001	Scheme will improve safety	2	0%

Code	Code description	No. of	% of
		coded	coded
		comments	comments
PUB-001	Support improvements to bus services	2	0%
OPP-004	Oppose - road improvements should be	1	0%
	prioritised		
EXIS-008	Existing public transport is poor	1	0%
SAF-003	Shared spaces between cycles and	1	0%
	pedestrians are dangerous		
TRAF-004	Scheme would relieve congestion / improve	1	0%
	traffic flow		
PAR-002	Oppose parking restrictions	1	0%
PAR-003	Support parking reduction	1	0%
HUM-001	Need to encourage a change in behaviour	1	0%
OTH-004	No comments	1	0%
EXIS-006	Existing crossings are poor	0	0%
EXIS-007	Existing issues with junctions	0	0%
TRAF-007	Support giving cyclist priority	0	0%
TRAF-011	Support increase signage	0	0%
TRAF-012	Oppose increase signage	0	0%
PUB-003	Oppose improvement to bus services	0	0%
PAR-001	Support parking restrictions	0	0%
ACC-001	Positive impact on disabled people	0	0%
Blank cell	Total	510	100%

#### **Central St Albans**

Code	Code description	No. of	% of
		coded	coded
		comments	comments
TRAF-001	Oppose changes in road access/use	56	11%
TRAF-003	Scheme would increase congestion/ worsen	44	9%
	traffic flow		
SUPP-001	General support	40	8%
HUM-003	Impact on houses	34	7%
ENV-003	Impact on air pollution	20	4%
TRAF-011	Oppose parking reduction	20	4%
OPP-001	General Opposition	18	4%
SUPP-003	Partial support - only support part of the	15	3%
	proposal		
EXIS-003	Existing issues with road users speeding	15	3%
	/unsafe driving/parking		
SAF-002	Scheme will decrease safety	14	3%
FUR-001	Further proposal- extend the route further	13	3%
SUPP-002	Partial support - improvements needed	10	2%
	elsewhere		
EXIS-005	Existing issues with traffic flow / congestion	9	2%
FUR-004	Further proposal - additional/improved	9	2%
	pedestrianised facilities		
TRAF-010	Support new crossings	9	2%
OTH-001	Issues with consultation/materials	9	2%
EXIS-002	Existing facilities poor/ not maintained	8	2%
SAF-001	Scheme will improve safety	8	2%
FUR-003	Further proposal - restrictions to HGVs	8	2%
HUM-002	Impact on local businesses	8	2%
OPP-002	Oppose - waste of money	7	1%
EXIS-007	Existing issues with junctions	7	1%
SAF-003	Shared spaces between cycles and	7	1%
	pedestrians are dangerous		

Code	Code description	No. of	% of
		coded	coded
		comments	comments
FUR-002	Further proposal- additional cycling	7	1%
	improvements		
FUR-006	Further proposal - additional safety	7	1%
	improvements		
TRAF-015	Support speed limit reduction	7	1%
OTH-002	Suggestion of other improvement outside of	7	1%
	scope		
OPP-003	Oppose - cycle lane not needed/ won't be used	6	1%
EXIS-001	Existing situation is dangerous for	6	1%
	pedestrians/cyclists		
EXIS-004	Existing issues with unsafe cycling	6	1%
TRAF-002	support changes in road access/use	6	1%
TRAF-007	Support improvement in junction	6	1%
TRAF-008	Oppose junction changes	5	1%
SUPP-004	partial support - only support if the scheme is	4	1%
	continuous		
FUR-005	Further Proposal - additional traffic calming	4	1%
	measures		
OTH-005	Further information needed	4	1%
OPP-004	Oppose - road improvements should be	3	1%
	prioritised		
EXIS-006	Existing crossings are poor	3	1%
TRAF-005	Support new cycle lane/ route	3	1%
TRAF-006	Oppose new cycle lane/route	3	1%
TRAF-009	Oppose new crossings	3	1%
TRAF-014	Support parking restrictions	3	1%
ACC-002	Negative impact on disabled people	3	1%
HUM-001	Need to encourage a change in behaviour	3	1%
OPP-005	Oppose - not enough space for the scheme	2	0%
	proposal		

Code	Code description	No. of	% of
		coded	coded
		comments	comments
OPP-006	oppose - don't support shared space for	2	0%
	cyclist/pedestrians		
EXIS-008	Existing public transport is poor	2	0%
ACC-003	Access for emergency vehicles must be	2	0%
	maintained		
OTH-004	No comments	2	0%
ENV-004	Negative Impact of	1	0%
	wildlife/biodiversity/environment		
TRAF-012	Support parking reduction	1	0%
TRAF-013	Oppose parking restriction	1	0%
OTH-003	comments unrelated to scheme	1	0%
ENV-001	Oppose removal of vegetation	0	0%
ENV-002	Support addition of vegetation	0	0%
ENV-005	Negative impact visual impact/ impact on	0	0%
	character of the village		
TRAF-004	Scheme would relieve congestion / improve	0	0%
	traffic flow		
TRAF-016	Oppose speed limit reduction	0	0%
ACC-001	Positive impact on disabled people	0	0%
Blank cell	Total	501	100%

# Stratford Way junction, Watford

Code	Code description	No. of	% of
		coded	coded
		comments	comments
TRAF-001	Scheme would increase congestion/ worsen	42	12%
	traffic flow		
EXIS-005	Existing issues with traffic flow / congestion	37	11%
PUB-002	Oppose bus layby removal/stop relocation	20	6%
TRAF-006	Oppose lane reduction	19	6%
OPP-003	Oppose - changes not needed/ won't be used	16	5%
SUPP-001	General support	14	4%
OPP-002	Oppose - waste of money	12	4%
SAF-002	Scheme will decrease safety	12	4%
ENV-001	Impact on air pollution	11	3%
EXIS-004	Existing issues with unsafe cycling	10	3%
FUR-003	Further proposal - additional junction	10	3%
	improvements		
FUR-006	Further proposal - additional safety	10	3%
	improvements		
OPP-001	General Opposition	9	3%
EXIS-008	Existing issues with traffic light / crossing	9	3%
	timings		
SAF-003	Shared space for peds/cyclists is dangerous	9	3%
FUR-002	Further proposal- additional cycling	9	3%
	improvements		
FUR-004	Further proposal - additional/improved	8	2%
	pedestrianised facilities		
FUR-005	Further Proposal - additional traffic calming	7	2%
	measures		
OTH-005	Further information needed	7	2%
EXIS-003	Existing issues with road users speeding	6	2%
	/unsafe driving/parking		

		coded	coded
		comments	comments
	situation is dangerous for	5	1%
pedestri	ans/cyclists		
FUR-001 Further	proposal- extend the route/scheme	5	1%
further			
TRAF-004 Oppose	new cycle crossings	5	1%
SUPP-003 Partial s	upport - only support part of the	4	1%
proposa	l		
SAF-001 Scheme	will improve safety	4	1%
TRAF-003 Support	new cycle crossings	4	1%
TRAF-009 Support	the shared path / signage	4	1%
improve	ments		
OTH-002 Suggest	ion of other improvement outside of	4	1%
scope			
FUR-007 Further	proposal - separation of peds/cyclists	3	1%
on SU p	ath		
TRAF-010 Oppose	the shared path / signage	3	1%
improve	ments		
OTH-003 commer	ts unrelated to scheme	3	1%
SUPP-002 Partial s	upport - improvements needed	2	1%
elsewhe	re		
OPP-004 Oppose	- road improvements should be	2	1%
prioritise	d		
HUM-002 Impact of	n local businesses	2	1%
HUM-003 Impact of	n houses, local neighbourhoods etc.	2	1%
OTH-001 Issues w	rith consultation/materials	2	1%
EXIS-002 Existing	facilities poor/ not maintained	1	0%
EXIS-007 Existing	issues with junctions	1	0%
ENV-002 Negative	e Impact of	1	0%
wildlife/b	iodiversity/environment		

Code	Code description	No. of	% of
		coded	coded
		comments	comments
TRAF-002	Scheme would relieve congestion / improve	1	0%
	traffic flow		
HUM-001	Need to encourage a change in behaviour	1	0%
OTH-004	No comments	1	0%
EXIS-006	Existing crossings are poor	0	0%
TRAF-005	Support lane reduction	0	0%
TRAF-007	Oppose parking restriction	0	0%
TRAF-008	Support parking restrictions	0	0%
PUB-001	Support bus layby removal/stop relocation	0	0%
PUB-003	Suggested public transport improvements	0	0%
ACC-001	Positive impact on disabled people	0	0%
ACC-002	Negative impact on disabled people	0	0%
Blank cell	Total	337	100%

# Wiggenhall Road, Watford

Code	Code description	No. of	% of
		coded	coded
		comments	comments
SUPP-001	General support	14	18%
SAF-004	Remove barriers / street furniture blocking	5	7%
	cycle routes/desire lines		
FUR-007	Further proposal - Widen / separate cyclists	5	7%
	and peds on existing crossing		
PAR-001	Support parking restriction	4	5%
OTH-001	Suggestion of other improvement outside of	4	5%
	scope		
OPP-007	oppose - don't support shared space for	3	4%
	cyclist/pedestrians		
EXIS-002	Existing facilities poor/ not maintained	3	4%
SAF-003	Shared spaces between cycles and	3	4%
	pedestrians are dangerous		
OTH-003	No comments	3	4%
OPP-002	Oppose - waste of money	2	3%
OPP-003	Oppose - cycle lane not needed/ won't be used	2	3%
EXIS-007	Existing issues with junctions	2	3%
SAF-001	Scheme will improve safety	2	3%
FUR-006	Further proposal - separate cyclists and	2	3%
	pedestrians		
TRAF-001	Scheme would increase congestion traffic flow	2	3%
TRAF-005	Oppose uncontrolled crossing	2	3%
TRAF-007	Emergency vehicle access	2	3%
OTH-002	comments unrelated to scheme	2	3%
OTH-005	Further information required	2	3%
SUPP-003	Partial support - only support part of the	1	1%
	proposal		
OPP-001	General Opposition	1	1%
i.		1	

Code	Code description	No. of	% of
		coded	coded
		comments	comments
OPP-004	Oppose - road improvements should be	1	1%
	prioritised		
EXIS-001	Existing situation is dangerous for	1	1%
	pedestrians/cyclists		
EXIS-004	Existing issues with unsafe cycling	1	1%
EXIS-005	Existing issues with traffic flow / congestion	1	1%
FUR-001	Further proposal - extend route further	1	1%
FUR-003	Further proposal- additional LM improvements	1	1%
FUR-005	Further proposal - additional road safety	1	1%
	improvements		
TRAF-004	Changes needed to traffic light sequencing	1	1%
PUB-002	Support e-scooter usage on route	1	1%
OTH-004	Issues with consultation/materials	1	1%
SUPP-002	Partial support - cycling improvements needed	0	0%
	elsewhere		
SUPP-004	partial support - only support if the scheme is	0	0%
	continuous		
OPP-005	Oppose - only pedestrian/cycling	0	0%
	improvements needed		
OPP-006	Oppose - not enough space for the scheme	0	0%
	proposal		
EXIS-003	Existing road speeding / speed monitoring	0	0%
	/unsafe driving		
EXIS-006	Existing crossings are poor	0	0%
EXIS-008	Existing public transport is poor	0	0%
ENV-001	Impact on air pollution	0	0%
ENV-002	Impact of wildlife biodiversity	0	0%
SAF-002	Scheme will decrease safety	0	0%
FUR-002	Further proposal- additional cycling	0	0%
	improvements		

Code	Code description	No. of	% of
		coded	coded
		comments	comments
FUR-004	Further proposal - additional pedestrianised	0	0%
	facilities		
TRAF-002	Scheme would improve traffic flow	0	0%
TRAF-003	Need to monitor speed limits	0	0%
TRAF-006	Support uncontrolled crossing	0	0%
PUB-001	Suggested improvement to bus services	0	0%
PAR-002	Oppose parking restriction	0	0%
ACC-001	Positive impact on disabled people	0	0%
ACC-002	Negative impact on disabled people	0	0%
HUM-001	Need to encourage a change in behaviour	0	0%
HUM-002	Impact on local businesses	0	0%
HUM-003	Impact on houses	0	0%
Blank cell	Total	76	100%

# Bridge Road, Welwyn Garden City

Code	Code description	No. of	% of
		coded	coded
		comments	comments
SUPP-001	General support	25	13%
SUPP-002	Further proposal - extend route further / better connections	16	8%
SUPP-003	Oppose - cycle lane not needed/ won't be used	15	8%
OPP-001	Existing issues with traffic flow / congestion	10	5%
OPP-002	Oppose - waste of money	9	5%
OPP-003	Further proposal- additional cycling improvements	9	5%
OPP-004	Oppose the reduction traffic lanes (westbound/rdbt)	9	5%
OPP-005	Further proposal - shared space for peds/cyclists	8	4%
EXIS-001	Scheme will improve safety	6	3%
EXIS-002	Scheme would increase congestion/traffic flow	6	3%
EXIS-003	Impact on air pollution	5	3%
EXIS-004	Scheme is dangerous for those joining/leaving the route	5	3%
EXIS-005	Further information required	5	3%
EXIS-006	Oppose - scheme will cause congestion	4	2%
EXIS-007	Scheme will decrease safety	4	2%
ENV-001	Further proposal - additional pedestrianised facilities	4	2%
ENV-002	Support two-way cycle lane	4	2%
SAF-001	General Opposition	3	2%
SAF-002	Existing road speeding / speed monitoring /unsafe driving	3	2%
SAF-003	Further proposal- additional last-mile improvements	3	2%

Code	Code description	No. of	% of
		coded	coded
		comments	comments
SAF-004	Support cycle priority over junctions	3	2%
SAF-005	Suggested improvement to bus services	3	2%
FUR-001	Consideration of population growth in area	3	2%
FUR-002	Existing situation is dangerous for	2	1%
	pedestrians/cyclists		
FUR-003	Further proposal - additional safety	2	1%
	improvements		
FUR-004	Scheme would improve traffic flow	2	1%
FUR-005	Support removal of temporary lanes	2	1%
	(eastbound)		
FUR-006	Support making cycle lane permanent	2	1%
	(westbound)		
FUR-007	comments unrelated to scheme	2	1%
FUR-008	Oppose - road improvements should be	1	1%
	prioritised		
FUR-009	Existing issues with unsafe cycling	1	1%
FUR-010	Scheme is dangerous for eastbound cyclists	1	1%
TRAF-001	Scheme is dangerous for westbound cyclists	1	1%
TRAF-002	Further proposal - two-way cycle lane on	1	1%
	northern side of road		
TRAF-003	Further proposal - one-way cycle lanes on both	1	1%
	sides of the road		
TRAF-004	Further proposal - cycle lane should be wider	1	1%
TRAF-005	Further proposal - speed limit reduction	1	1%
TRAF-006	Scheme would help adherence to the speed	1	1%
	limit		
TRAF-007	Speeds should be monitored	1	1%
CYC-001	Oppose the increase in traffic lanes	1	1%
	(eastbound)		
CYC-002	Lack of space for HGVs turning	1	1%

Code	Code description	No. of	% of
		coded	coded
		comments	comments
CYC-003	Oppose making cycle lane permanent	1	1%
	(westbound)		
CYC-004	Oppose two-way cycle lane	1	1%
CYC-005	Support the dedicated cycle crossing over	1	1%
	Osborn Way		
CYC-006	Support e-scooter usage on route	1	1%
CYC-007	Positive impact on disabled people	1	1%
CYC-008	Impact on local businesses	1	1%
CYC-009	Suggestion of other improvement outside of	1	1%
	scope		
PUB-001	No comments	1	1%
PUB-002	Partial support - cycling improvements needed	0	0%
	elsewhere		
PUB-003	Partial support - only support part of the	0	0%
	proposal		
PUB-004	Existing facilities poor/ not maintained	0	0%
ACC-001	Existing crossings are poor	0	0%
ACC-002	Existing issues with junctions	0	0%
HUM-001	Impact of wildlife biodiversity	0	0%
HUM-002	Oppose removal of temporary lanes	0	0%
	(eastbound)		
HUM-003	Oppose the dedicated cycle crossing over	0	0%
	Osborn Way		
OTH-001	Support opening of bus stops	0	0%
OTH-002	Oppose reopening of bus stops	0	0%
OTH-003	Negative impact on disabled people	0	0%
OTH-004	Need to encourage a change in behaviour	0	0%
OTH-005	Issues with consultation/materials	0	0%
Blank cell	Total	194	100%

# Digswell Park Road, Welwyn Garden City

Code	Code description	No. of	% of
		coded	coded
		comments	comments
SUPP-001	General support	31	20%
SUPP-002	Further proposal - additional bollards / signage required	12	8%
SUPP-003	Further proposal - additional crossing point needed	12	8%
SUPP-004	Scheme will improve safety	10	6%
OPP-001	Support new crossings	8	5%
OPP-002	Support speed limit reduction	7	5%
OPP-003	Further proposal - additional traffic calming measures	6	4%
OPP-004	Oppose new speed humps	6	4%
OPP-005	Further information required	6	4%
EXIS-001	Support new speed humps	5	3%
OPP-006	Existing issues with traffic flow / congestion	5	3%
EXIS-002	Existing issues with road users speeding /unsafe driving/parking	4	3%
EXIS-003	Oppose new crossings	4	3%
EXIS-004	General Opposition	3	2%
EXIS-005	Further proposal - additional safety improvements	3	2%
EXIS-006	support changes in road access	3	2%
ENV-001	Existing situation is dangerous for pedestrians/cyclists	2	1%
ENV-002	Existing issues with unsafe cycling	2	1%
ENV-003	Impact on air pollution	2	1%
ENV-004	Positive impact of wildlife/biodiversity/environment	2	1%
EXIS-007	Oppose - not needed/ won't be used	2	1%
FUR-001	Issues with consultation/materials	2	1%

Code	Code description	No. of	% of
		coded	coded
		comments	comments
FUR-002	Suggestion of other improvement outside of	2	1%
	scope		
FUR-003	No comments	2	1%
SAF-001	Further proposal- additional cycling	2	1%
	improvements		
SAF-002	Scheme would increase congestion/ worsen	2	1%
	traffic flow		
SAF-003	Speeding must be monitored	2	1%
FUR-004	Existing issues with junctions	1	1%
FUR-005	Negative impact visual impact/ impact on	1	1%
	character of the village		
FUR-006	Increased potential for fly-tipping / littering	1	1%
TRAF-001	Further proposal - additional/improved	1	1%
	pedestrianised facilities		
TRAF-002	Oppose changes in road access	1	1%
TRAF-003	Allow use by e-scooters	1	1%
TRAF-004	Oppose speed limit reduction	1	1%
TRAF-005	Speeds must agree with Speed Management	1	1%
	Strategy		
ACC-001	Existing crossings are poor	0	0%
ACC-002	Scheme will decrease safety	0	0%
HUM-001	Shared spaces between cycles and pedestrians	0	0%
	are dangerous		
HUM-002	Scheme would relieve congestion / improve	0	0%
	traffic flow		
HUM-003	Positive impact on disabled people	0	0%
OTH-001	Negative impact on disabled people	0	0%
OTH-002	Need to encourage a change in behaviour	0	0%
OTH-003	Impact on local businesses	0	0%
OTH-004	Impact on houses	0	0%
		1	1

Code	Code description	No. of	% of
		coded	coded
		comments	comments
OTH-005	Comments unrelated to scheme	0	0%
SPE-001	Partial support - only support if the scheme is	0	0%
	continuous		
SPE-002	Oppose - waste of money	0	0%
SPE-003	Oppose - road improvements should be	0	0%
	prioritised		
SPE-004	Oppose - not enough space for the scheme	0	0%
	proposal		
SPE-005	Oppose - don't support shared space for	0	0%
	cyclist/pedestrians		
SPE-006	Existing facilities poor/ not maintained	0	0%
TRAF-006	Partial support - improvements needed	0	0%
	elsewhere		
TRAF-007	Partial support - only support part of the	0	0%
	proposal		
Blank cell	Total	155	100%